Enclosure [1]: SOUTH KITSAP PARKS INTERCONNECTION CONCEPT

KITSAP COUNTY NON-MOTORIZED FACILITIES CITIZENS ADVISORY COMMITTEE (KC NMCAC) MEETING MINUTES April 19, 2022 7:00-8:30 p.m. (Virtual Meeting)

Deborah Weinmann	Time	Торіс	Activity	Presenter
Chair	7:00	1. Welcome and Introductions		Chair
Jess Chandler Vice Chair		2. Public Comment (3 min limit per person)		Chair
		3. Approval of Minutes	Action	Chair
Richard Feeney	7:05	4. South Kitsap Parks Connectors	Discussion	Mohr
Ray Pardo	8:00	5. Metrics	Discussion	Chandler
Douglas Piehl	8:20	6. Member and Staff Updates	Discussion	Chair
Scott Satter	8:30	7. Adjourn	Action	Chair

Brian Watson

Attendance:

Members Present:	Kitsap County Representatives:
Debbie Weinmann (Chair)	David Forte
Jess Chandler (Vice-Chair) (Recorder)	Melissa Mohr
Ray Pardo	<u>Guests</u> :
Doug Piehl	Claire Martini
Scott Satter	Dianne Iverson
Brian Watson	Adrian Wolf
Members Absent: Rick Feeney	

1904 Debbie, as chair, called the meeting to order

- Welcome and introductions

 (Had introductions from public)
 David notes that Adrian will be representing the GP Conservancy on North Kitsap Trails
- 2. Public Comment NONE
- Approval of Minutes
 Ray moves to accept March Minutes
 Jess seconds
 No discussion
 Unanimous approval of the March meeting minutes as written
- 4. South Kitsap Parks Connectors discussion lead by Melissa Mohr Melissa shared a presentation about the Connector - with possibilities for the NMFCAC to contribute.

Enclosure [1]: SOUTH KITSAP PARKS INTERCONNECTION CONCEPT

We started with end a goal statement of: "to evaluate potential routes that connect the County parks in Lake Flora area". There was discussion amongst the group about several topics such as: a conceptual north south trail and trail to Belfair, 4 County parks in the area but the three on the north are all connected and may be merged to a single park, private roads and initial work already in place, McCormick Woods as a population center to connect, opportunity to have some shortcutting options from roads, BPA transmission corridor, ADA constraints, parking, similarity to Cushman trail, ending up with a loop and connections, tradeoffs between climbing and vistas. After discussion, we revised the goal statement to include connections to existing transportation network where feasible/usable.

5. Metrics:

Jess presented from the Special Committee for discussion and feedback. The main South Kitsap Parks Connectors focus of the presentation was a question to the committee about possibly adding paved shoulders as a pedestrian facility with some minimum feet. There were no concerns from the committee about having a shoulder. There were concerns about having pedestrian/biking facilities on high speed traffic roads. There also was a concern that the presence of shoulders would prevent sidewalks from being built.

6. Member and Staff Updates

- Jess told about Kitsap County Bike Parking

- Scott shared a YouTube channel about non-motorized transportation - Canadian dude that moved to the Netherlands - called "Not Just Bikes"

7. Adjourn

Debbie as the Chair closes the meeting at 2023

Attachments:

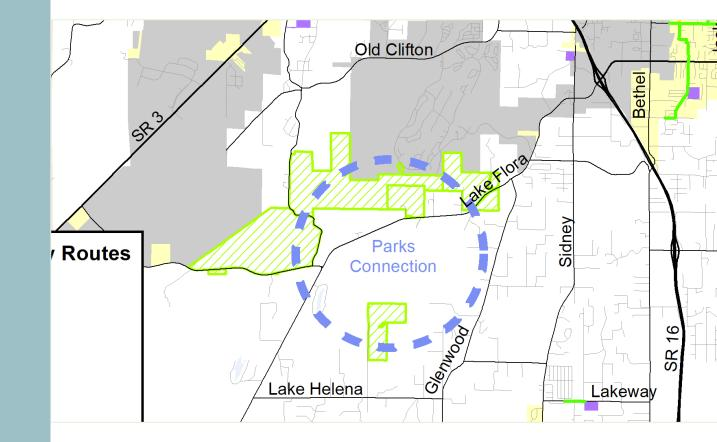
- South Kitsap Parks Connectors
- Metrics

•



Non-Motorized Committee

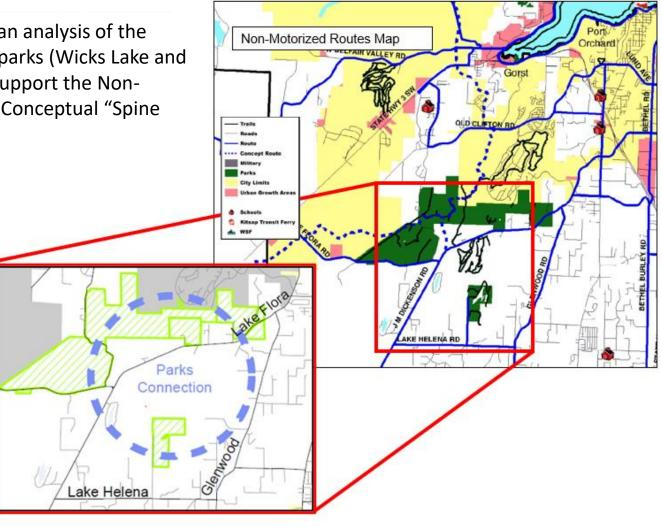




Connections within and between communities

Walk/Bike – Parks Connection

The NMC will be conducting an analysis of the Feasibility of connecting the parks (Wicks Lake and Coulter Creek Parks) and to support the Non-Motorized Plan's Routes and Conceptual "Spine Route" concepts.









GOAL STATEMENT

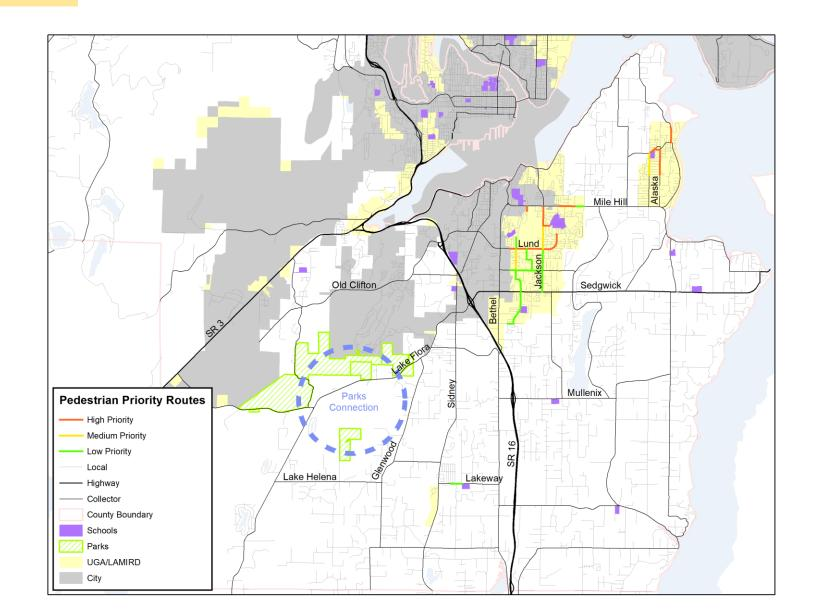
To evaluate potential routes that connect the County parks in the Lake Flora area and the North – South Route concept

- A routing is a *broad swath*
- There can be more than one (alternates)





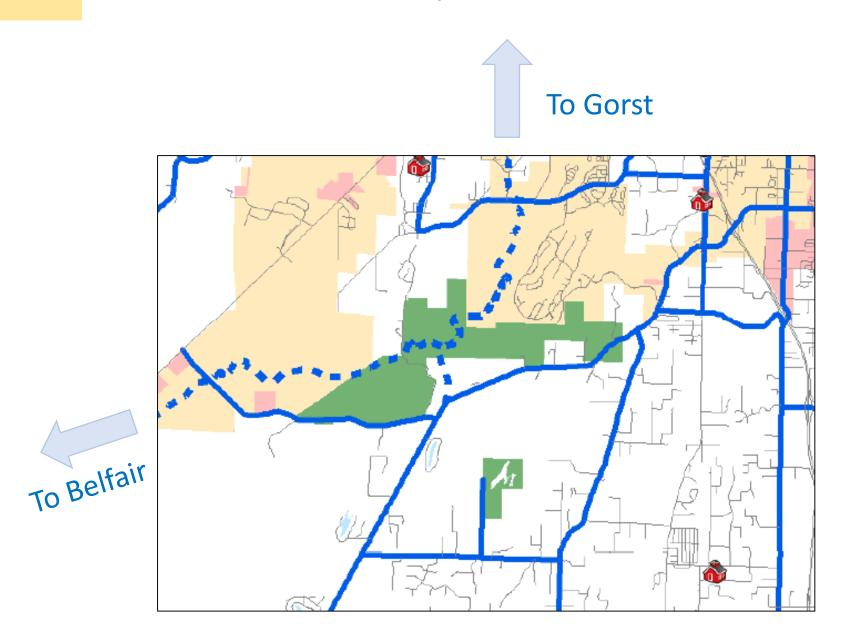
Reference Maps







Reference Maps



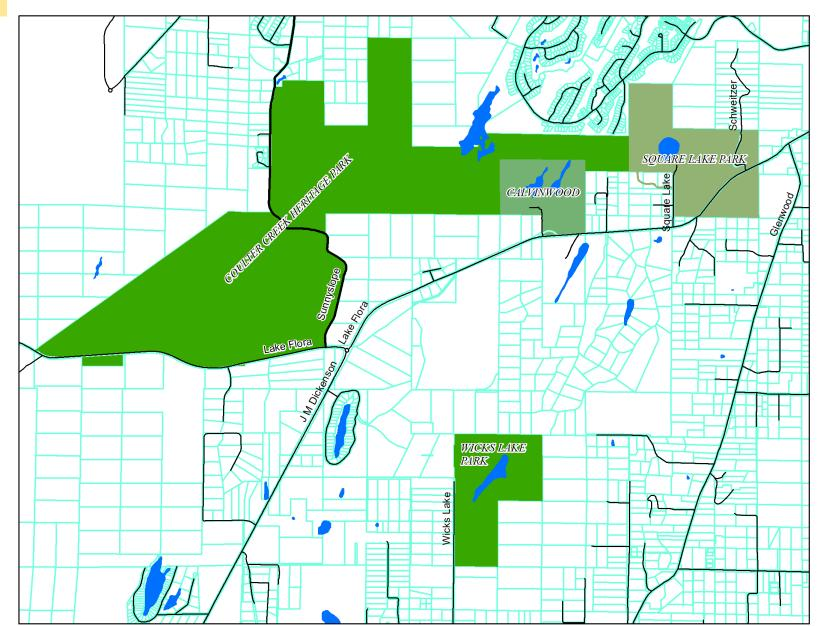


South Kitsap

Parks Connector



Reference Maps



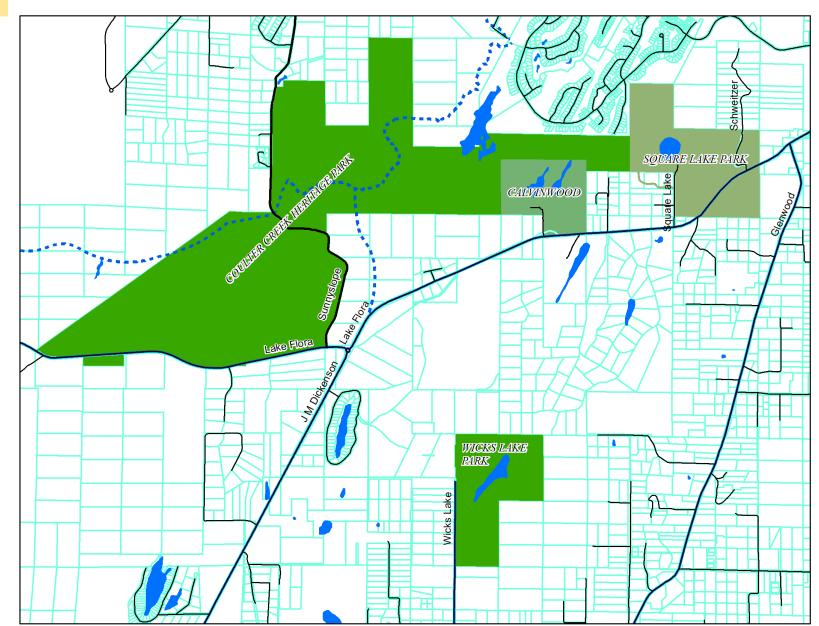


South Kitsap

Parks Connector



Reference Maps



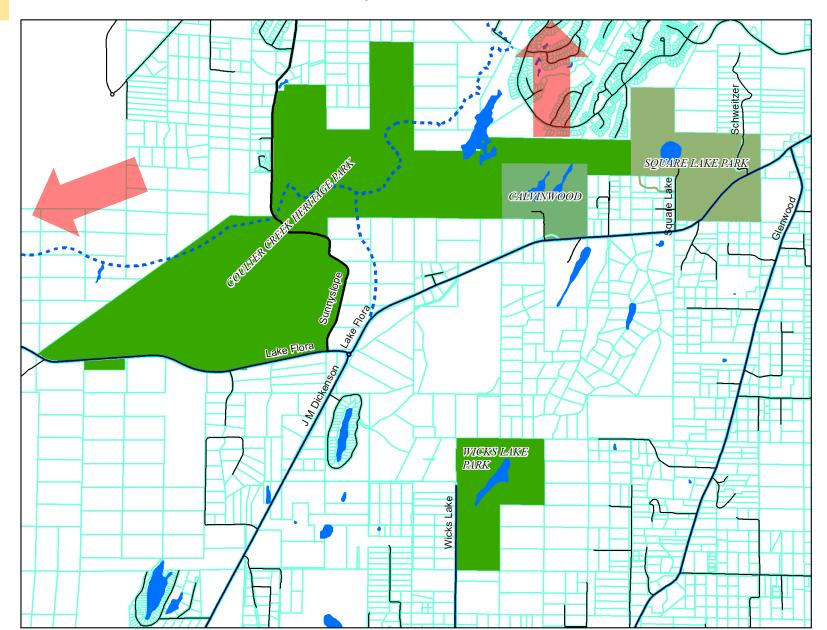


South Kitsap

Parks Connector



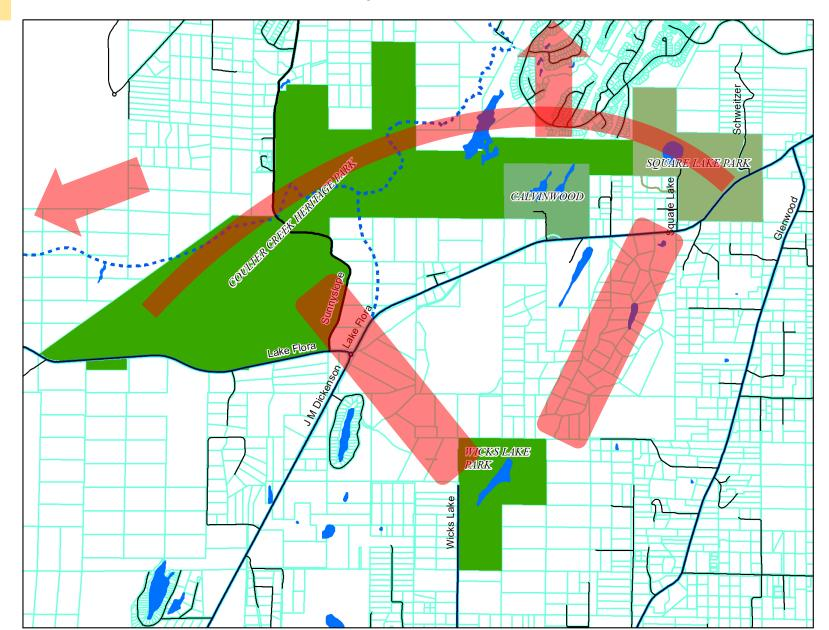
Reference Maps







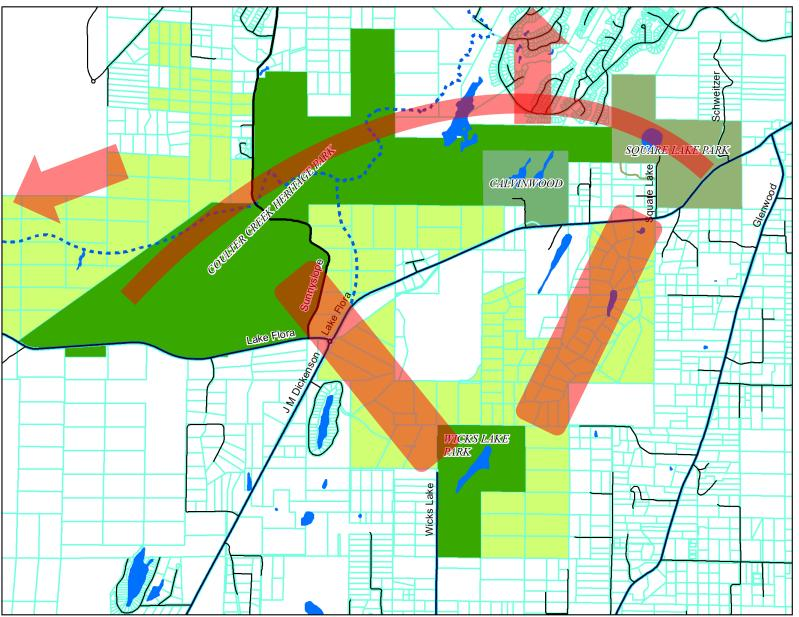
Reference Maps







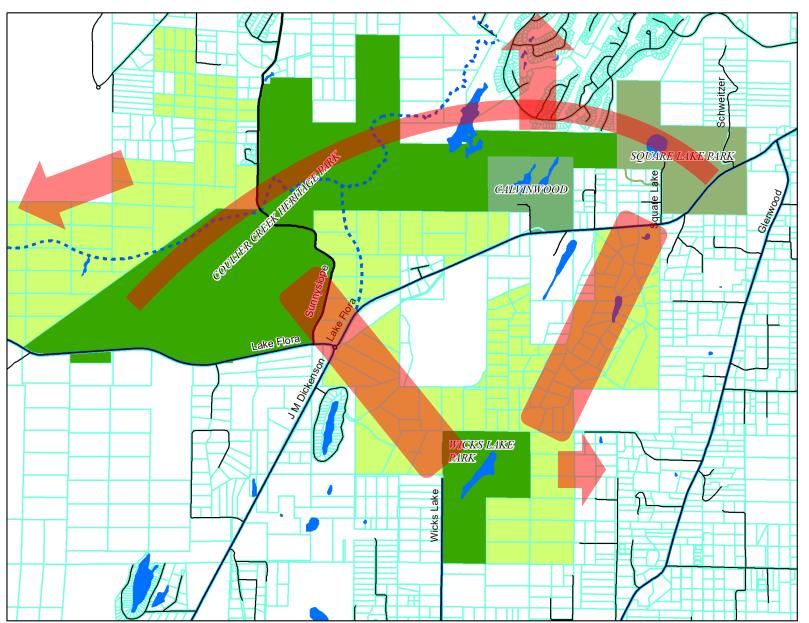
















What do we want?

Suggest paraphrasing our motto -> "Connections to and through parks"

<u>Between</u>... what do we want to connect

- Northward on NM Concept route?
- Westward on NM Concept route?
- South?
- East?
- Parks entrance points

<u>Within</u>... what do we want to connect

- Parks entrance points?
- Points of interest?







What do we want?

Element	Scoring	Weight





GOAL STATEMENT

To evaluate potential routes that connect the County parks in the Lake Flora area and the North – South Route concept, and the broader transportation network where feasible/useful.

- A routing is a *broad swath*
- There can be more than one (alternates)





Continuing in 2022

NMFCAC & Staff

- Site visits (2-3)
 - Develop routes
- Evaluation routes
- Select routings to recommend for further study (if any)

RESULT

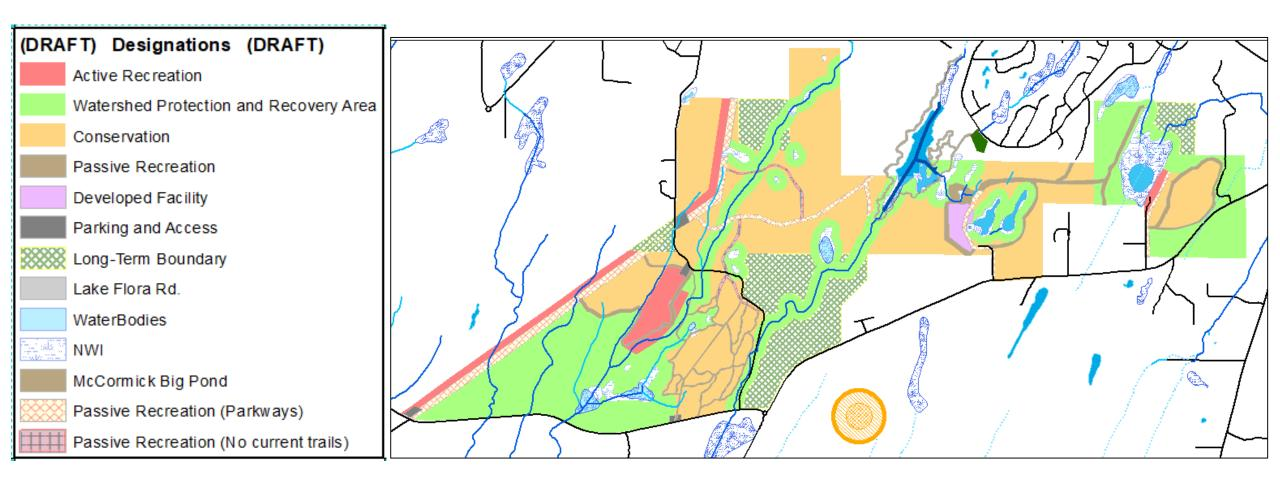
- Pre-Planning level
- Document & maps necessary to write an RFP for Preliminary Engineering study (like STO)



• OR NULL HYPOTHESIS



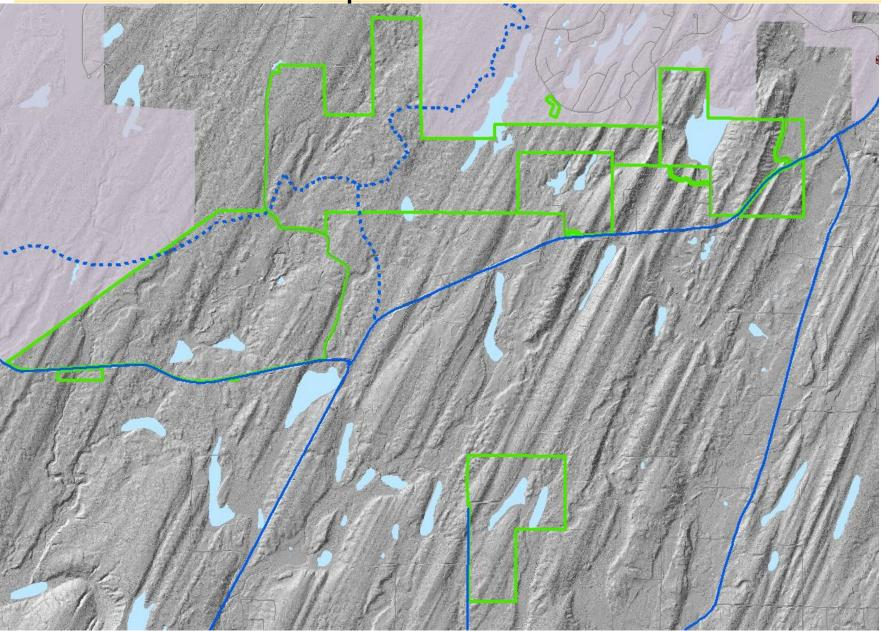
Reference Maps







Reference Maps







2022-04-18 DRAFT - PEDESTRIAN METRICS

Interim report to Non-motorized Facilities Citizen Advisory Committee

WHAT ARE PEDESTRIAN METRICS?

A way to evaluate the level or quality of pedestrian service Some uniform guide to grading pedestrian facilities

BEFORE WE EVALUATE: WHAT ARE ADEQUATE PEDESTRIAN FACILITIES?







STEP 1 LOCK TO LOCAL SOURCES

- How does Kitsap County define pedestrian facilities?
 - SIDEWALKS
 - SHARED USE PATHS (not shown)



Kitsap County ROAD STANDARDS

These Standards are intended to encourage standardization of road design elements and to help meet the public safety needs of motorists, bicyclists, and pedestrians. They address safety, convenience,

3.7.5 Non-Motorized Facilities

Kitsap County encourages a variety of mobility options supporting alternatives to automobile travel. These facilities increase non-motorized transportation opportunities, improve the beauty and health of the environment, and provide for outdoor recreation. Enhanced bicycle and walking facilities offer travel options for those who are unable to drive or choose not to drive for all or some trips.

3.7.5.1 Sidewalks

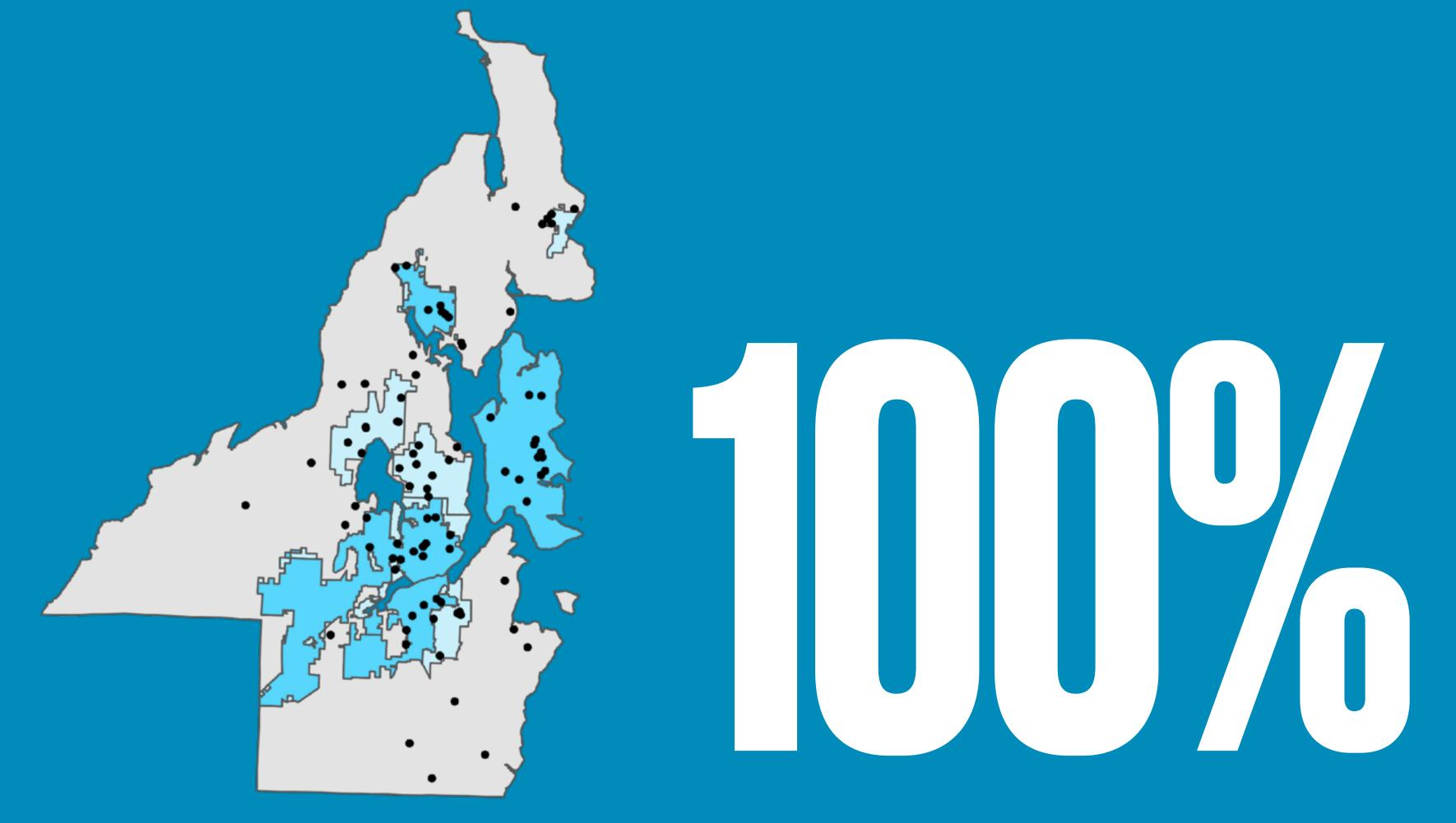
Sidewalks are constructed of concrete and are raised and located adjacent to curbs or separated from the curb by a linear planting strip. Planting strips shall be a minimum of 4 feet wide.

On collector and arterial roads, the sidewalk width can vary depending on the location.

Sidewalks may be required as part of road improvements where there are anticipated or existing origins and destinations within acceptable **pedestrian** travel distances that may generate walk trips. These include but are not limited to: schools; parks; shopping areas; medical facilities; social services; housing; community and recreational centers; and transit and park-and-ride facilities.

Where sidewalks are required, sidewalk and curb ramps shall meet the requirements of the Americans with Disabilities Act (ADA). Separate curb ramps shall be provided for each direction of permitted pedestrian travel.





OF ROADS WITHOUT SIDEWALKS WOULD FAIL ANY PEDESTRIAN EVALUATION USING THIS MEASURE



THAT'S MOST ROADS IN OUR COUNTY AND SEVERAL WITH SCHOOLS



PEDESTRIAN FACILITIES

- Sidewalks
- Shared use paths
- Shoulders

Shoulders may serve as a pedestrian facility when sidewalks are not provided. If pedestrian generators, such as bus stops, are present and pedestrian usage is evident, a 4-foot-wide paved shoulder is adequate. Note that detectable warning surfaces should not be installed where a sidewalk ends and pedestrians are routed onto a shoulder since the shoulder is not a vehicular traveled way.

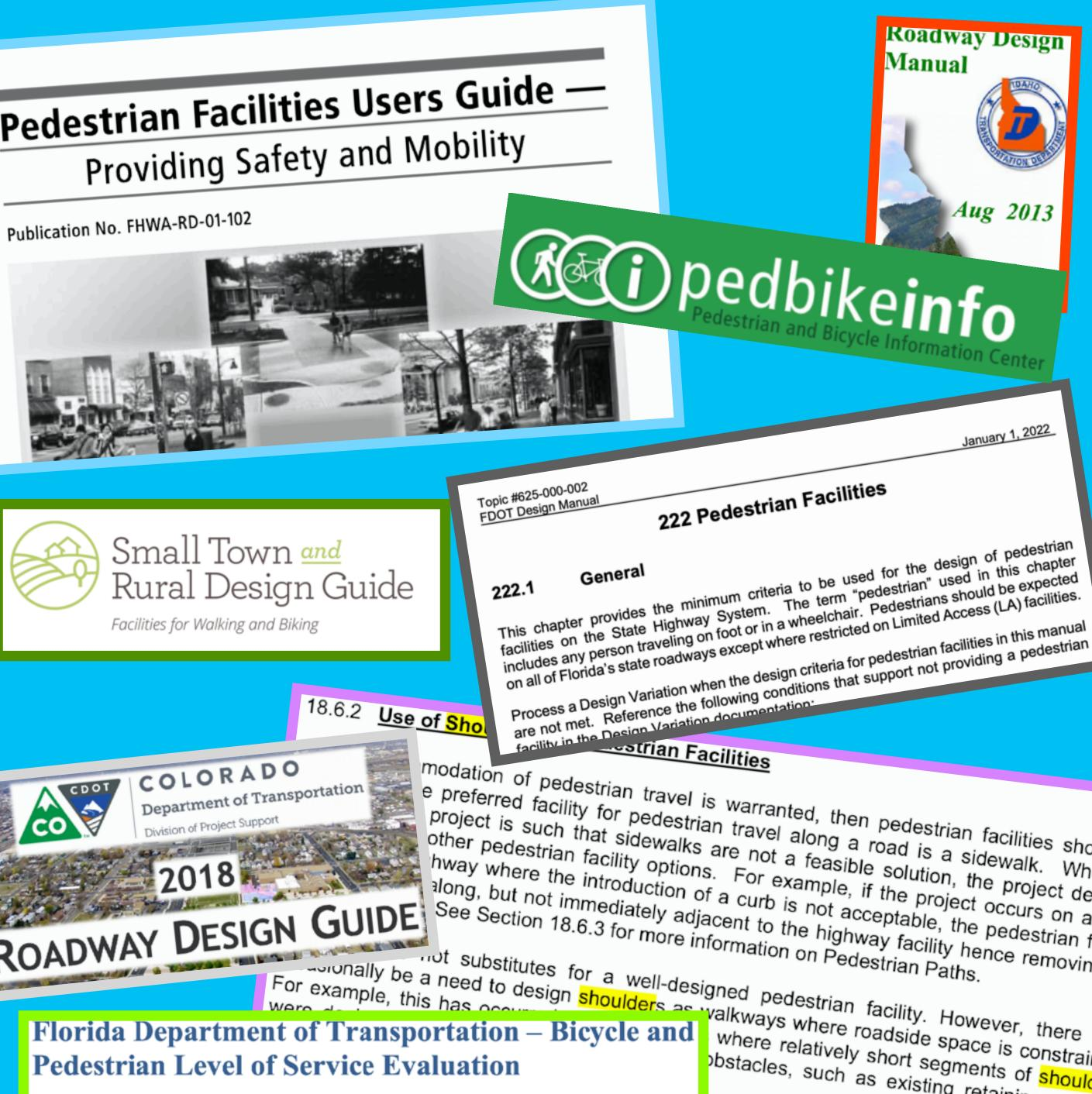
WSDOT Design Manual M 22-01.20 September 2021

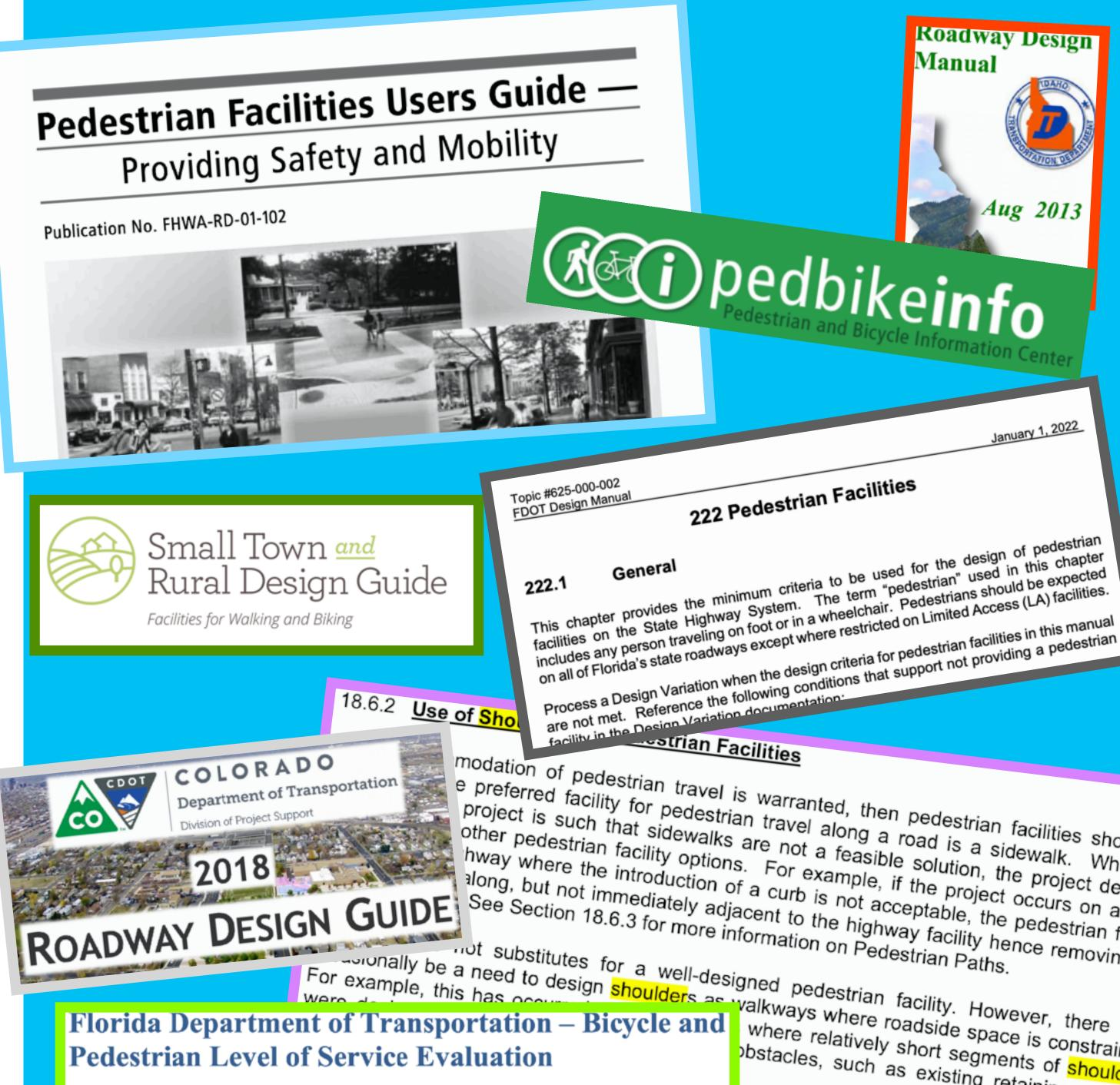
Page 1510-8

STEP 2 LOOK TO OTHER SOURCES

- **Other Counties in WA**
- **Other States**
- Federal (FHWA)
- **Engineering Documents**
- **Non-profits**







PAVED SHOULDER WIDTH AS A PEDESTRIAN FACILITY

ROAD CLASSIFICATION	MAX SPEED (MPH)	SHOULDER WIDTH (FT)
minor collector	35	5
major collector	45	6.5
minor arterial	55	7
principal arterial	65	8
paved minimum	Varies	4

* Applicable for adequate pedestrian facilities where sidewalks or shared use paths are not present



ADEQUATE PEDESTRIAN FACILITIES - ROAD SEGMENT

- Sidewalks (one or both sides)
- Shared use path (separated from roadway)
- Shoulders of minimum width (as shown in table)






vay) in table)







SPECIAL COMMITTEE INFO

- The 2022 NMFCAC Special Committee on Pedestrian Facilities Metrics was established at the 2022-02-15 meeting of the NMFCAC
- Tasked with taking up the idea of Pedestrian Metrics for the NMFCAC
- Special Committee has met 7 times (2.21, 2.28, 3.07, 3.14, 3.21, 4.04, 4.11)
- Members: Debbie, Ray, Jess





REFERENCES

- plan-your-project/roads-standards
- WSDOT. 2021. Design Manual M 22-01.20. Retrieved from: <u>https://wsdot.wa.gov/</u> publications/manuals/fulltext/M22-01/1515.pdf
- SHOULDER WIDTH TABLE
 - Publication Number: FHWA-HEP-17-024 (12-2016). Retrieved from: https://
 - p. 2 Visually Separated Facilities Section 3-3 Paved Shoulder Areas
 - 01102/01102.pdf
 - p. 147 Sidewalks, Walkways, and Shoulders in Rural Areas

Kitsap County. 2020. Road Standards. Retrieved from: https://www.kitsapgov.com/pw/

Federal Highway Administration Small Town and Rural Multimodal Networks westerntransportationinstitute.org/wp-content/uploads/2017/01/fhwahep17024_lg.pdf

Federal Highway Administration Pedestrian Facilities Users Guide - Publication No. FHWA-RD-01-102 (3-2022) https://www.fhwa.dot.gov/publications/research/safety/

