#### KITSAP COUNTY

# FINAL DRAFT SHORELINE INVENTORY AND CHARACTERIZATION

Prepared for and by

#### **Kitsap County**

Department of Community Development, Environmental Programs 614 Division St.
Port Orchard, WA 98366

FINAL DRAFT: NOVEMBER 2010

### **TABLE OF CONTENTS**

Tab	le of Contents	i
1 In	troduction	1
1.1	SUMMARY OF REPORT CONTENTS AND REFERENCES	1
	1.1.1 Background	1
	1.1.2 Characterization Areas	
	1.1.2.1 Marine Shoreline Summaries (by drift cell)	
	1.1.2.2 Freshwater Shoreline Summaries (by water body)	
	1.1.3 1. Recommendations and Management Options	11
	1.1.4 Public Access and Shoreline Use Analysis	
	1.1.5 Characterization Data Gaps	
4.0	1.1.6 Appendices	
1.2	GLOSSARY and ABBREVIATIONS	
	ackground	
2.1	Geography	
2.2	Climate	
2.3	Soils, Geology and Hydrology	19
	2.3.1 Seismic and Geologic Hazards	
	2.3.2 Critical Aquifer Recharge Areas (CARA)	20
	2.3.3 Frequently Flooded Areas / Critical Drainage Area / Channel Migration Zones	20
2.4	•	
2.4	General Land Use, Economics and Population  Historic and Cultural Sites	
_		
2.6	Shoreline Master Program Jurisdiction	
2.7	Marine Shoreline	
	2.7.1 Physical Characteristics	
	2.7.2 Biological Characteristics	
	2.7.2.1 Fish and Wilding	
	2.7.3 Land Cover Characteristics	
	2.7.4 Land Use Characteristics	
2.8	Freshwater Shoreline	
2.0	2.8.1 Streams and Floodplains	
	2.8.1.1 Physical Characteristics	
	2.8.1.2 Biological Characteristics	
	2.8.1.3 Land Use / Land Cover Characteristics	
	2.8.2 Lakes	
	2.8.2.1 Geomorphology	
	2.8.2.2 Land Use / Land Cover Characteristics	
	2.8.3 Wetlands	
3 CH	naracterization Area Summaries	36
	North Puget Sound	

	3.1.1 Marine Shoreline	39
	3.1.2 Freshwater Shoreline	83
	3.1.2.1 Buck Lake	83
	3.1.2.2 Point No Point	86
	3.1.2.3 Do-Kag-Wats	90
3.2	Central Puget Sound	93
	3.2.1 Marine Shoreline	
	3.2.2 Freshwater Shoreline	
	3.2.2.1 Island Lake	133
	3.2.2.2 Chico Creek	136
	3.2.2.3 Kitsap Lake and Wetland	141
	3.2.2.4 Chico Headwaters Pond	
	3.2.2.5 Wildcat Lake	149
3.3	South Puget Sound	153
	3.3.1 Marine Shoreline	156
	3.3.2 Freshwater Shoreline	
	3.3.2.1 Gorst Creek	190
	3.3.2.2 Blackjack Creek	195
	3.3.2.3 Square Lake	
	3.3.2.4 Curley Creek and Associated Wetland	203
	3.3.2.5 Long Lake and Associated Wetland	
	3.3.2.6 Mace Lake	
	3.3.2.7 Burley Creek	214
	3.3.2.8 Horseshoe Lake	
	3.3.2.9 Wicks Lake and Associated Wetland	223
	3.3.2.10 Big Lake (McCormick Woods)	226
	3.3.2.11 Oakridge Lake	229
	3.3.2.12 Lake Flora	232
	3.3.2.13 Carney Lake	235
	3.3.2.14 Wye Lake	238
	3.3.2.15 Fern Lake	242
	3.3.2.16 Coulter Creek	245
3.4	North Hood Canal	249
	3.4.1 Marine Shoreline	252
	3.4.2 Freshwater Shoreline	
	3.4.2.1 Foulweather Bluff Preserve	291
	3.4.2.2 Miller Lake	294
3.5	Central Hood Canal	297
	3.5.1 Marine Shoreline	300
	3.5.2 Freshwater Shoreline	
	3.5.2.1 Lower Big Beef Creek	333
	3.5.2.2 Lake Symington	337
3.6	South Hood Canal	341
	3.6.1 Marine Shoreline	344
	3.6.2 Freshwater Shoreline	345
	3.6.2.1 Lider Lake	345

	3.6.2.2 Union River	3 <del>4</del> 0
	3.6.2.3 Tiger Lake	
	3.6.2.4 Mission Lake and Associated Wetland	356
	3.6.2.5 Panther Lake	
	3.6.2.6 Tahuya River and Optional Floodplain	364
	3.6.2.7 Lake Tahuya	
	3.6.2.8 Tin Mine Lake	372
	3.6.2.9 Morgan Marsh	376
	3.6.2.10 Hintzville Beaver Ponds Wetland	380
	3.6.2.11 Dewatto Wetland	384
4 Re	commendations and Management Options	387
4.1	Marine Shoreline	387
4.2	Freshwater Shoreline	391
5 Pu	blic Access Opportunity and Shoreline Use Analysis	395
5.1	Public Access Opportunity	
5.2	Shoreline Use Analysis	
0.2	5.2.1 North Puget Sound Characterization Area	
	5.2.2 Central Puget Sound Characterization Area	
	5.2.3 South Puget Sound Characterization Area	
	5.2.4 North Hood Canal Characterization Area	
	5.2.5 Central Hood Canal Characterization Area	
	5.2.6 South Hood Canal Characterization Area	413
6 Ch	aracterization Data Gaps	415
Арре	endix A: References and Data Sources	A-1
Appe Appe	endix A: References and Data Sourcesendix B: Summary Matrices for Port District, Public Access and Park Plans	A-1 B-1
Appo Appo	endix A: References and Data Sourcesendix B: Summary Matrices for Port District, Public Access and Park Plans	A-1 B-1 C-1
Appo Appo Appo Shor	endix A: References and Data Sourcesendix B: Summary Matrices for Port District, Public Access and Park Plansendix C: Maps	<b>A-1</b> <b>B-1</b> <b>C-1</b>
Appo Appo Appo Shor Drair	endix A: References and Data Sourcesendix B: Summary Matrices for Port District, Public Access and Park Plansendix C: Mapsendix C: Mapseline Characterization and Jurisdiction Areaseline Units	<b>A-1</b> <b>B-1</b> 
Appo Appo Appo Shor Drair Curre	endix A: References and Data Sources	A-1B-1C-1C-2C-3
Appo Appo Appo Shor Drair Curro Histo	endix A: References and Data Sources	A-1B-1C-1C-2C-3C-4
Appo Appo Appo Shor Drair Curro Histo Near	endix A: References and Data Sources	A-1B-1C-1C-2C-3C-4C-5
Appe Appe Shor Drair Curre Histo Near Preli	endix A: References and Data Sources	A-1B-1C-1C-2C-3C-4C-5C-6
Appe Appe Shor Drair Curre Histo Near Prelii	endix A: References and Data Sources	A-1B-1C-2C-3C-4C-5C-6C-7
Appe Appe Shor Drair Curre Histo Near Prelii 303( 305(	endix A: References and Data Sources	A-1B-1C-2C-3C-4C-5C-6C-7
Appe Appe Shor Drair Curre Histo Near Prelii 303( 305( Impe	endix A: References and Data Sources	A-1B-1C-2C-3C-4C-6C-7C-8C-9
Appe Appe Shor Drair Curre Histo Near Prelii 303( 305( Impe Chin	endix A: References and Data Sources	A-1B-1C-2C-3C-4C-5C-7C-8C-10
Appo Appo Shor Drair Curro Histo Near Prelii 303(o 305(i Impe Chin	endix A: References and Data Sources	A-1B-1C-2C-3C-4C-5C-6C-7C-8C-9C-11C-12
Appe Appe Shor Drair Curre Histo Near Prelin 303( 305() Impe Chin Chur	endix A: References and Data Sources	A-1B-1C-1C-2C-3C-4C-6C-7C-8C-10C-11C-12
Appe Appe Shor Drair Curre Histo Near Prelii 303( 305( Impe Chin Chur Coho Stee	endix A: References and Data Sources  endix B: Summary Matrices for Port District, Public Access and Park Plans  endix C: Maps  eline Characterization and Jurisdiction Areas  age Units  ent Shoreforms  ric Shoreforms  shore Assessment Drift Cell Conditions  minary Draft Water Flow Process Synthesis  d) Listed Waterways  b) Listed Water Quality Assessment Categories  rvious Surfaces  book Salmon Distributions  n Salmon Distributions  head and Pink Salmon Distributions  head and Pink Salmon Distributions	A-1B-1C-2C-3C-5C-6C-7C-10C-11C-12C-13
Appo Appo Shor Drair Curro Histo Near Prelii 303(i 305(i Impe Chin Chur Coho Stee Area	endix A: References and Data Sources  endix B: Summary Matrices for Port District, Public Access and Park Plans  endix C: Maps  eline Characterization and Jurisdiction Areas  eage Units  ent Shoreforms  ric Shoreforms  shore Assessment Drift Cell Conditions  minary Draft Water Flow Process Synthesis  d) Listed Waterways  b) Listed Water Quality Assessment Categories  rvious Surfaces  book Salmon Distributions  n Salmon Distributions  n Salmon Distributions  head and Pink Salmon Distributions  s of Ecological Significance	A-1B-1C-2C-3C-4C-5C-7C-11C-12C-14C-14
Appe Appe Shor Drair Curre Histo Near Prelin 303(i 305(i Impe Chur Coho Stee Area Fora	endix A: References and Data Sources  endix B: Summary Matrices for Port District, Public Access and Park Plans  endix C: Maps  eline Characterization and Jurisdiction Areas  age Units  ent Shoreforms  ric Shoreforms  shore Assessment Drift Cell Conditions  minary Draft Water Flow Process Synthesis  d) Listed Waterways  b) Listed Water Quality Assessment Categories  rvious Surfaces  book Salmon Distributions  n Salmon Distributions  head and Pink Salmon Distributions  head and Pink Salmon Distributions	A-1B-1C-1C-2C-3C-6C-6C-7C-10C-11C-12C-13C-14C-15
Appe Appe Shor Drair Curre Histo Near Prelii 303( 305( Impe Chin Chur Coho Stee Area Shell	endix A: References and Data Sources	A-1B-1C-1C-2C-3C-6C-6C-7C-10C-11C-12C-13C-14C-15

Priority Habitats and Species	C-19
Wildlife Survey and Data Management Database	C-20
Bald Eagle Management Zones	C-21
Noxious Weed Sites	C-22
Local Parks	C-23
Land Cover	C-24
Tax Parcels and Structures	C-25
Major Transportation Routes	C-26
Public Parcels Intersecting the SMP Jurisdictional Lands and Possible Waterfront Access Points	C-27
Comprehensive Plan Land Use Designations	C-28
Geologically Hazardous Areas	C-29
Critical Aquifer Recharge Areas	C-30
Hydrology and Frequently Flooded Areas	C-31
Port Districts	C-32
Washington Department of Ecology Regulated Clean Up Sites	C-33
Water Service Areas	C-34
Comprehensive Plan and SMP Designation Along with Drift Cell Conditions	C-35
Census Based Total Populations by Blocks 2030	C-36
SMP Designations, Shoreline Conditions, Public Properties, Potential Access Locations,	
and Estimated Future Population Trends	C-37
Shoreline Environmental Designations, Port Districts, Urban Growth Areas, LAMIRDs,	
Shoreline Conditions and Watershed Synthesis Important Areas	C-38
Appendix D: Parcel Population Capacity	D-1

#### 1 INTRODUCTION

Kitsap County's Shoreline Master Program (SMP) Update requires a shoreline inventory and characterization be provided as a foundation for the SMP update process (*WAC 173-26-201(3)(c)and(d)*). The Inventory includes existing data, information and descriptions of watershed and shoreline attributes that pertain to the shoreline jurisdiction of Kitsap County, the existing shoreline conditions are described along with development patterns. The Characterization is the description of the ecosystem wide and shoreline processes, shoreline functions and opportunities for restoration, public access and shoreline use. The characterization of Kitsap County's shoreline ecological functions is largely based on the Nearshore Assessments (Borde, et al, 2009 and Judd, 2009) and the Puget Sound Ecosystem Characterization (Stanley, et al, 2010) in accordance with WAC 173-26-201(3)(d)(i)(B).

This Inventory and Characterization is fundamentally a compilation of information from existing documents and studies, and includes the information provided in maps for the shoreline areas as defined in RCW 90.58.030. This Report includes Kitsap County marine waters, rivers and streams over 20 cubic feet per second (cfs) mean annual flow, lakes over 20 acres in area, associated wetlands and shorelands adjacent to these water bodies, which, at a minimum is 200 feet upland from the waterbody (as defined in RCW 90.58.30).

The Inventory and Characterizationreport accomplishes the following:

- Provides supporting information for environmental designations
- Establishes the baseline for "no net loss" of ecological conditions and informs the policies, regulations and mitigation standards
- Identifies opportunities for protection, improving public access, supporting waterdependent uses and informs the policies, regulations and mitigation standards.
- Identifies piecemeal development causing harm to shorelines for the cumulative impacts analysis.
- Identifies degraded areas and opportunities for restoration to be incorporated into the Restoration Plan.

#### 1.1 SUMMARY OF REPORT CONTENTS AND REFERENCES

#### 1.1.1 Background

The Background, Section 2, provides information on the county-wide general geopgraphy, climate, geology, population, economics and ecowystem wide processes.

#### 1.1.2 Characterization Areas

Characterization Area Summaries, Section 3, is divided into six sub-chapters, called *Characterization Areas* (Refer to Map C.1 in Appendix C.):

• North Puget Sound (Foulweather Bluff to Brownsville)

- Central Puget Sound (Brownsville to Puget Sound Naval Shipyard)
- South Puget Sound (Puget Sound Naval Shipyard to Pierce County, including Blake Island and Burley Lagoon)
- North Hood Canal (Foulweather Bluff to Anderson Hill)
- Central Hood Canal (Anderson Hill to Mason County)
- South Hood Canal (no marine shoreline- Union, Mission, Tahuya and Dewatto areas)

These areas were divided based primarily on watershed divisions and drift cells in order to provide a more ecological approach to discussing the county, rather than using political boundaries.

Each characterization area sub-chapter includes both marine shoreline summary tables (by drift cell) and freshwater shoreline summary tables (by water body). The summary tables provide management option recommendations by reference for both the marine and freshwater shoreline. Although references used in the Inventory and characterization may use differing definitions for *preservation*, *conservation restoration or creation*; the definition used in the SMP policy and regulatory updates adheres to the definition of *restoration* found in WAC 173-26-220 (37(). The use of differing definitions does not detract from the value of the information and decision-making tools provided by the marine and freshwater watershed assessment models.

#### 1.1.2.1 Marine Shoreline Summaries (by drift cell)

### <u>USE OF THE NEARSHORE ASSESSMENTS IN THE MARINE SHORELINE</u> <u>SUMMARIES</u>

The Marine Shoreline Summary tables are organized by marine drift cells and heavily utilize the Kitsap Nearshore Habitat Assessements (Borde, et al, 2009 and Judd, 2009). The Nearshore Assessments used a GIS-based model to assess the condition of Kitsap County's marine shorelines. The assessment is based on the principle that anthropogenic alteration of shorelines impact nearshore ecological functions and habitats. A glossary for terminology definitions has been provided in Section 1.2, Glossary and Abbreviations. The assessment approach is illustrated in *Figure 1*.

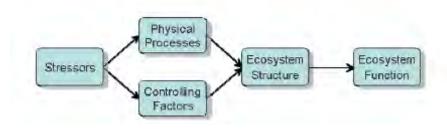


Figure 1 Diagram of nearshore assessment and prioritization approach (Borde, et al, 2009)

The model states that "habitat structure, habitat process, and ecosystem function are driven by the physical processes and controlling factors (see Figure 2). Controlling factors are environmental conditions that control local habitat structure and composition, including where habitat is and how much is present. Alterations to these controlling factors can have effects that propagate to the functional level of ecosystems. On this basis, the nearhsore assessment evaluates stressors to the controlling factors and physical processes as a proxy for ecosystem degradation". (See Table 1). Stressors were identified in the Kitsap County Nearshore Inventory (2007, 2008) and additional data sets. The Assesment includes the 200 feet upland from the Oridinary High Water Mark and 1000 feet seaward from the Ordinary High Water Mark.

Controlling Factors	Physical Processes	Structure Structure	Ecosystem Processes	Ecosystem Functions
Wave Energy Light Water Quality Depth/Slope Substrate Physical Disturbance Hydrology	Sediment Supply and Transport Wave Erosion Tidal Erosion Wave Deposition Fluvial Deposition	Density     Biomass     Length/Size     Diversity     Landscape     Position     Patch Shape     Patch Size	Production Sediment Flux Nutrient Flux Carbon Flux Landscape Connectivity or Fragmentation	Prey Production Reproduction Refuge Carbon Sequestration Biodiversity Maintenance Disturbance Regulation Migration Corridors

Figure 2: List of major Controlling Factors, Physical Processes, Habitat Structures, Habitat Processes, and Ecological Funcitons from conceptual model of Puget Sound nearshore ecosystems (Borde, et al, 2009).

The Nearshore Assessment divides the shoreline into Drift Cells (landscape scale) and Nearshore Assessment Units- NAU (site scale, based on geomorphic divisions for the shoreline produced by the Washington Department of Natural Resources' ShoreZone Units). Weighted scores were given to each NAU based on the amount of disturbance (stress) at each site. When combined,an overall Drift Cell Distubance Score resulted. Scores were depicted on the map asLow-Green; Moderate-Yellow; and High-Red.

- Components included in the Marine Shoreline Summary tables from the Nearshore Assessment include:
- Drift Cell identification number
- Drift Cell Disturbance Score
- Length
- Geomorphic Type
- % Armored
- Historic Marsh/Channel Loss
- NAU identification number
- Dominant Process for each NAU

- The moderate to high impacting stressors on the Dominant Processs (a blank in the table indicates that the existing stressors in the NAU either have a low to no impact on the DP or CF)
- Controlling Factors (CF) for each NAU
- The moderate to high impacting stressors on the Controlling Factor

The Marine Shoreline Summary tables also include a Prioritization Recommendation, also derived from the Nearshore Assessments. This prioritization recommendation is based on the disturbance- based GIS assessment model where the site and the landscape score ratio defines an appropriate management strategy and the best potential areas for protection, restoration, enhancement or creation. The added "Tier II" analysis (Refer to Figure 3) can be used to evaluate potential and existing Kitsap County conservation and restoration type projects. The management strategies identified in the nearshore assessment should not be considered to be a final recommendation for the area. Each NAU is given one or more site-level potential management options, based on the combined level of site and landscape disturbance. See Figure 4 below. The assessment is a screening tool and provides a framwework for guiding future action and for an evaluation of an options' effectiveness.

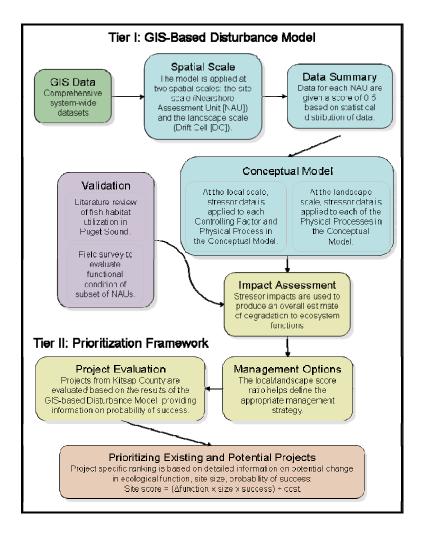


Figure 3. Simplified conceptual model from Nearshore Assessment

High Site	Restore	Restore	Enhance
Disturbance	Enhance	Enhance	Create
Moderate Site Disturbance	Conserve Restore	Conserve Restore Enhance	Enhance Create
Low Site Disturbance	Protect Conserve Restore	Protect Conserve Restore	Enhance
	Low Drift Cell	Mod. Drift Cell	High Drift Cell
	Disturbance	Disturbance	Disturbance

Figure 4. Matrix of management options most likely to succeed in a NAU based on the degree of disturbance of the drift cell and the site (NAU). (Borde, et al, 2009 and Judd, 2009).

The definitions of these management options within the <u>Nearshore Assessment</u> have been color coded on the map and defined below. The definitions used in Battelle's Nearshore Assessments are more specific than the definition of Restoration to be used for policy making within the SMP Update. WAC 173-26-020(27) defines "Restoration" as the reestablishment or upgrading of impaired ecological shoreline processes or functions. This may be accomplished through measures including, but not limited to, revegetation, removal of intrusive shoreline structures and removal or treatment of toxic materials. Restoration does not imply a requirement for returning the shoreline area to aboriginal or pre-European settlement conditions.

**Protect:** to exclude disturbances / stressors

**Conserve:** to maintain the current level of biodiversity

Restore: to restore structure and functions of the sites to historical conditions

Enhance: to improve the structure and functions of a site or landscape beyond

current conditions

Create: to develop habitat or function that did not formally exist at a site or

landscape

<u>USE OF OTHER SOURCES IN THE MARINE SHORELINE SUMMARIES</u> Other sources used to complete the Marine Shoreline Summary tables are identified in Figure 5 below.

Marine Shoreline SummaryTable Sources Chapter 3 Inventory and Characterization		
Subject in Table	Reference	
Drift Cell Disturbance Score Length of Drift Cell Geomorphic Type Historic Marsh/Channel Loss Dominant Processes and Controlling Factors Stressors Prioritization Recommendations	East Kitsap County Nearshore Habitat Assessment and Restoration Prioritization Framework and West Kitsap Addendum (Borde, et al. 2009)(Judd, 2009)	
Overhanging Vegetation	Kitsap County Nearshore Inventory (Kitsap County DCD 2007 and 2008, Unpublished)	
Fluvial Influences	Puget Sound Watershed Characterization Project (Stanley, et al., 2010)	
Terrestrial Vegetation	PNPTC Riparian Assessment (Todd, 2010); Noxious Weeds (2005)	
Marine Vegetation	Washington Dept. of Ecology Coastal Atlas	
Public Access	Kitsap County Parcel Data, including Right-of- Ways Road-Ends, Parks, Ports; Draft Washington Marine Shoreline Public Access Project (DOE, 2010)	
Population Estimates and % Vacant Parcels	See Appendix D	
Priority Species and Habitat	Priority Species and Habitats (WDFW, 2009); (includes the Wildlife Survey and Data Management Database); Willamette Valley-Puget Trough-Georgia Basin Ecoregional Assessment(WDFW/TNC, 2004)	
Shoreform Change	PSNERP Comprehensive Change Analysis of Puget Sound (Anchor, 2009)	
Critical Areas (Critical Aquifer Recharge Areas, Geologically Hazardous Areas, Frequently Flooded Areas and Critical Drainage Areas, Stream Type, Wetlands)	Kitsap County Critical Areas Ordinance (Title 19) and Associated Maps	
Land Use	Kitsap County Comprehensive Plan Designated Land Use (2006); Port District Map (KC GIS, 2010); Water Districts (KC GIS/KPUD, 2010); 303(d)/305(b) Maps (KC GIS/DOE, 2010); DOE Regulated Clean-up Sites (DOE, 2010); Shellfish Growing Areas Annual Reports (DOH, 2010)	
Known Historical and Cultural Resources	Washington State Department of Archaeology and Historic Preservation (DAHP, 2009)	

Figure 5. Sources for the Marine Shoreline Summary Tables

#### 1.1.2.2 Freshwater Shoreline Summaries (by water body)

The Freshwater Shoreline Summaries follow the Marine Shoreline Summaries in each Characterization sub-chapter. The freshwater tables summarize the information available for the portions of streams over 20 cfs mean annual flow, lakes over 20 acres in area, associated wetlands and their adjacent shorelands at least 200 feet from the water body.

The Freshwater Shoreline Summary tables for each water body are organized by:

- Physical Environment characteristics (Green Table)
- Water Flow Processes (Watershed and site scales)
- Water Quality
- Riparian Habitat
- Biological Resources (Yellow Table)
- Salmonids
- Species (Priority and/or federal, state or local listed species)
- Noxious Weeds (sites as have been located; potential is much greater)
- Other Designations (Area of Ecological Significance, Refugia category)
- Land Use and the Built Environment (Red Table)
- Comprehensive Plan Land Use Designations
- Watershed Land Cover (by PSNERP watershed)
- Publicly Owned Lands
- Critical Areas (as regulated by KCC Title 19)
- Modifications and Utilities within the Shoreline jurisdiction (includes barrier culverts, intersecting roads, level of development, major structures, State Regulated Clean-up Sites)
- Recommendations (Blue Table)
- Water Flow Management Category (From the Physical Environment, Water Flow Processes- Green Table)
- Limiting Factors Analysis recommendations

### USE OF THE PUGET SOUND WATERSHED CHARACTERIZATION PROJECT IN THE FRESHWATER SHORELINE SUMMARIES

The Puget Sound Watershed Characterization Project from the Washington Department of Ecology (Stanley, et al, 2010) is a contributing information reference for Kitsap County's freshwater characterization and for potential area recommendations. Other potential recommendations were provided in the Limiting Factors Analyses (Haring, 2000 and Kuttel, 2003).

The *Puget Sound Watershed Characterization* uses methods for characterizing watershed processes based on predicting how water moves within a watershed according to the landscape setting (Preston and Bedford 1988, Bedford 1996, Winter 1988). The document describes the types of "controls" or important areas on the landscape that govern the movement of water and associated processes. The Characterization further describes how activities impair each process, and identifies a set of indicators for these activities. A *watershed management matrix*, Figure 6, summarizes the information from the assessment. The matrix is a graphical representation used to identify analysis units most suited for protection, restoration, and other land use activities for a watershed process. The matrix results from two factors: 1) the importance of the analysis unit in maintaining watershed processes, 2) and the degree to which the processes in the analysis unit have been impaired by human activities.

Each analysis unit is ranked, relative to the other analysis units, for its potential for restoration, preservation, and development suitability. Policy and resource managers can use this information to assess the potential impact of future development patterns on watershed processes. The results of the analysis can also be used to establish the environmental condition of an analysis unit relative to other analysis units. This approach is most effective when used in the comprehensive planning process applied at the county, subarea, or watershed scale, allowing communities to effectively plan for future development. This approach can identify the potential adverse changes in watershed processes resulting from different patterns and types of land use activities.

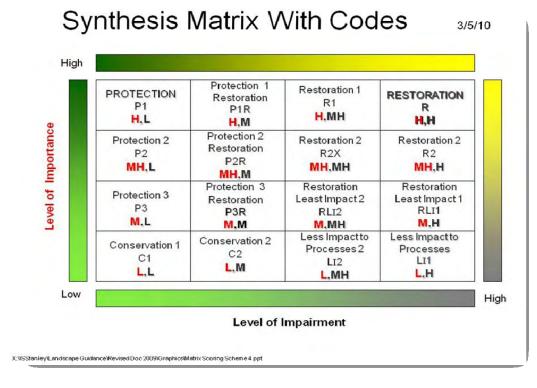


Figure 6: Matrix for synthesizing the results of the importance and impairment models into management categories (Stanley et al., 2010)

The Puget Sound Watershed Characterization used a differing set of recommendations than those used in the Nearshore Assessment (Borde et al 2009 and Judd, 200) The recommendations include management options for Protection, Restoration, Conservation and Less Impact to Processes. The definition of restoration in WAC 173-26-020(27) is the definition that will be used for policy making within the SMP update. The definitions of the recommendations used in the Puget Sound Ecosystem Characterization (Stanley et al, 2010) for the freshwater jurisdictions are as follows:

Recommendation Options Definitions from the Puget Sound Watershed Characterization (Stanley et al, 2010).

#### PROTECTION:

Protection areas have higher levels of importance for watershed processes and limited impairment (color-coded dark green in maps and tables). Protection of functioning processes should be a high priority. Extra care should be taken to establish land use patterns (i.e. land use types, activities, standards and regulations) that protect and maintain watershed processes. Protection 2 (color-coded light green) areas may have a lower level of importance but may play an important role in sustaining down-gradient aquatic resources.

#### **RESTORATION**:

Restoration areas still have a high level of importance for watershed processes, but also have a higher level of impairment (color-coded yellow in maps and tables). Restoration of watershed processes should be considered a high priority unless all watershed processes and aquatic functions are permanently impaired by urban development. Restoration in "Restoration 1" areas will have the most significant benefit, relative to other rated sub-units, in restoring watershed processes and aiding in sustaining down-gradient aquatic resources. These restoration activities can involve restoring the natural of the site, but can also include activities that restore the capacity of an important area to support the process. Again, care should be taken in establishing land use patterns that protect and maintain areas for important watershed processes.

#### **CONSERVATION:**

Conservation areas have a lower level of relative importance in supporting watershed processes, but also have a low level of impairment (color-coded lime green in maps and tables). As such, these areas have an intact suite of processes and functions that support existing aquatic ecosystems and would require considerable time to restore elsewhere on the landscape. Management strategies in these areas may rely more heavily on wildlife assessments and the need to protect critical habitats. Higher intensity land use activities may be appropriate in these areas relative to protection areas, but care should be taken to establish land use patterns (i.e. land use types, development policies) that protect and maintain watershed processes

#### LESS IMPACT TO PROCESSES:

Areas of "less impact to processes" have lower levels of importance for watershed processes and higher levels of impairment (color-coded gray in maps and tables). These areas can be considered as more suitable for urban land use activities. Planning measures employing protection of critical aquatic resources and appropriately sited development should be considered. However, offsite mitigation in other areas suitable for restoration should be evaluated as a higher priority.

#### **USE OF OTHER SOURCES IN THE FRESHWATER SHORELINE SUMMARIES**

Freshwater Shoreline SummaryTable Sources Chapter 3 Inventory and Characterization		
Subject in Table	Reference	
Physical Environment		
Water Flow Processes (Watershed)	Puget Sound Watershed Characterization Project (Stanley, et al., 2010)	
Water Flow Processes (Site)	Habitat Limiting Factors Analysis (Haring, 2000)(Kuttel, 2003); Lake Water Quality Monitoring (DOE, 2009); WA Dept. of Ecology	
Water Qualilty	303(d)/305(b) Maps (KC GIS/DOE, 2010); DOE Regulated Clean-up Sites (DOE, 2010); 2009 Water Quality Monitoring Report (KCHD, 2009); Benthic Macroinvertebrate Monitoring (KC Stream Team1998-2006); Lake Water Quality Monitoring (DOE, 2009); Kitsap Salmonid Refugia Study (May, 2003)	
Riparian Habitat	Habitat Limiting Factors Analysis (Haring, 2000)(Kuttel, 2003); Kitsap County Comp.Plan (2006); Kitsap Salmonid Refugia Study (May, 2003); Kitsap County GIS (imagery, LiDAR, etc.)	
Biological Resources		
Salmonids (Known Present)	Washington Lakes and Rivers Information System (WLRIS); Habitat Limiting Factors Analysis (Haring, 2000)(Kuttel, 2003); Kitsap Salmonid Refugia Study (May, 2003); Salmonscape (WDFW)	
Other Regulated Species (Known Present)	Priority Species and Habitats (WDFW, 2009); (includes the Wildlife Survey and Data Management Database)	
Noxious/Invasive Species (Known Present)	Noxious Weeds (2005); Lake Water Quality Monitoring (DOE, 2009)	
Other Designations (Non-Regulatory)	Kitsap Salmonid Refugia Study (May, 2003); Willamette Valley-Puget Trough-Georgia Basin Ecoregional Assessment(WDFW/TNC, 2004)	
Land Use (Built Environment)		
Land Use	Kitsap County Comprehensive Plan Designated Land Use (2006	
Land Cover	Dept. of Commerce et al. Land Cover 2006 ( KC GIS); PSNERP Watersheds	
Publicly Owned Lands	Kitsap County Parcel Data, including Right-of- Ways Road-Ends, Parks, Ports; Draft Washington Marine Shoreline Public Access	

Freshwater Shoreline SummaryTable Sources Chapter 3 Inventory and Characterization	
Subject in Table	Reference
	Project (DOE, 2010)
Critical Areas	Kitsap County Critical Areas Ordinance (Title 19) and Associated Maps
Modifications and Utilities	Regulated Clean-up Sites (DOE, 2010); Port District Map (KC GIS, 2010); Water Districts (KC GIS/KPUD, 2010); Habitat Limiting Factors Analysis (Haring, 2000)(Kuttel, 2003); Kitsap County GIS (imagery, LiDAR, etc.)
Population Estimates and % Vacant Parcels	See Appendix D
Recommendations	
	Puget Sound Watershed Characterization Project (Stanley, et al., 2010); Habitat Limiting Factors Analysis (Haring, 2000)(Kuttel, 2003)

Figure 5. Sources for the Freshwater Shoreline Summary Tables

#### 1.1.31. Recommendations and Management Options

Chapter 4 provides tables, once again for both marine and freshwater shorelines, which describe options for managing areas of shoreline based on its recommendations from the previous Chapter (instead of re-listing them for each summary table). The Management Options for marine shoreline were taken from *Protecting Nearshore Habitat and Functions in Puget Sound: An Interim Guide* (Enviro Vision, 2007). They were placed in the Recommedation category that best fit. The Management Options for freshwater shoreline were taken from *Land Use Planning for Salmon, Steelhead and Trout* (Knight, 2009) and Limiting Factors Analysis (Kuttel, 2003). Most of these management options apply to the watershed scale, however some options which apply to a more regional scale such as public education and outreach and incentives should also be considered for each Recommendation. These recommendations, like all other information in the Inventory and Characterizationtwill be utilized for informing policy and identifying possible creative solutions.

#### 1.1.4 Public Access and Shoreline Use Analysis

Chapter 5 evaluates the current and possible shoreline public access and looks at the projected needs based on future population estimates (Maps C.23, C.27 and C. 37). Public Access includes physical and view access to the shoreline, including those at parks, ports, road-ends, rights-of-way and utility corridors.

The Shoreline Use Analysis tables help determine potential shoreline use conflicts by looking at discepencies between:

Current existing Environmental Designations

- Drift Cell / Watershed Scores
- Comprehensive Plan Designation / Zoning
- % Potential parcel buildout
- Port Districts, Marina, Sub Area and LAMIRDS

#### 1.1.5 Characterization Data Gaps

The Characterization Data Gaps, Section 6, identifies areas of study or additional information that may not be available at the time the Inventory and Characterization is compliled and, that may enhance and inform policy-making for future shoreline updates and for permitting decisions.

#### 1.1.6 Appendices

Appendix A: References and Data Sources- provides the references and data Sources by category (general, marine, fresh water, future potential references and GIS references)

Appendix B: Summary Matrices of Port, Public Access and Park Plans

Appendix C: *Maps*- displays information by location relating to the marine and freshwater summary tables as well as other information used thoughout this report; introduction to maps section provides sources and background information to the data used.

Appendix D: Future Growth Trends for SMP Jurisdiction- sources and methods used to determine the percent vacant and underutilized parcels by drift cell and freshwater SMP iurisdiction.

#### 1.2 GLOSSARY and ABBREVIATIONS

305(b) - a statewide assessment of the status of all the state's waters; Clean Water Act Section 305(b) requires each state to prepare a water quality assessment report every two years. These include: temperature, dissolved oxygen, pH, ammonia, fecal coliform, and metals (arsenic, cadmium, copper, lead, mercury, nickel, and zinc) and Wildlife Habitat Use Assessment.

**303(d)** - The 303(d) list reports on 305(b) category 5 waters, the impaired waters of the state. Waters placed on Category 5 require the preparation of a plan to improve water quality by limiting pollutant loads (TMDL).

Area of Ecological Significance- This designation is based from the Willamette Valley-Puget Trough-Georgia Basin Ecoregional Assessment produced by The Nature Conservancy and the WDFW. It provides information on the status/conservation of the biological diversity of the ecoregion, including mapped Areas of Ecological Significance. http://www.waconservation.org/ecoWillamette.shtml

B-IBI — Benthic Index of Biologic Integrity (macroinvertebrate scores)

CARA- Critical Aquifer Recharge Area: an area exhibiting hydrogeologic conditions that facilitate aquifer recharge and/or transmitting contaminants to an underlying aquifer.

Category 1- those areas where the potential is high for certain land-use activities to adversely affect groundwater Category 2- those areas that provide recharge effects on aquifers that are currently or potentially will become potable water supplies and are vulnerable to contamination.

CFS- cubic feet per second

Controlling Factors- as refers to the Nearshore Assessment;

Critical Areas- include the following categories and ecosystems: Wetlands, Fish and Wildlife Habitat Conservation Areas, Geologically Hazardous Areas, Frequently Flooded Areas, Aquifer Recharge Areas

Critical Drainage Area- These features meet at least one of the following criteria:

Determined to be a natural closed depression, Field investigations identify poor drainage qualities, Determined to have a high potential for drainage and water quality problems, and/or sensitive to the effects of construction or development

DO- Dissolved Oxygen

DOE- Washington Department of Ecology

Dominant Process- as refers to the Nearshore Assessment:

**Drift Cell-** Segments of shoreline which are defined by sediment transport processes (such as long-shore drift), the basis for establishing and maintaining habitat structure and function

**Drift Cell Disturbance Score-** refers to the score given in the Kitsap Nearshore Assessment for relative disturbance level within the drift cell. 1 was given a "Low" disturbance rank, 2 a "Medium" rank and 3 a "High" rank, corresponding to Green, Yellow and Red on the maps, respectively. These disturbance scores are based on the weighted scores of the "stressors" on the dominant physical processes and controlling factors for each Nearshore Assessment Unit.

**Eutrophic-** High levels of nutrients; characterized by poor visibility in the water column, with many aquatic plants and fish. Algae blooms can be a problem in these lakes.

FC or FCB- Fecal Coliform Bacteria

Fluvial Deposition- as relates to the Nearshore Assessments as a Physical Process; acts to shape the geomorphology of the shoreline through deposition of sediments provided by a stream or river.

Fluvial Influences- those watersheds (PSNERP) that empty within the drift cell being described (numbers are associated with metadata for maps)

Frequently Flooded Area- all Kitsap County lands, shorelands and waters that are within the one-hundredyear floodplain as designated by FEMA on Flood Insurance Rate and Boundary Maps

Geologic Hazard- The GEOHAZARDS feature class is a union of the DNR & Natural Resource Conservation Service's (SCS) 1980 Soil Survey for Kitsap County and the soil STABILITY classification from the 1979 "Quaternary Geology and Stratigraphy of Kitsap County" thesis work by Jerald Deeter. (CAO 19.400.410)

Historic Marsh/Channel- numbers were derived by Battelle for each NAU and were added for a drift cell total, in square feet and linear feet, respectively.

KCHD- Kitsap County Health District

**KPUD-** Kitsap Public Utility District (PUD #1 of Kitsap)

LAMIRD- Limited Area of Intense Rural Development

Land Use- Land Use Designations, as defined in the Kitsap County Comprehensive Plan (not Zoning map)

LWD- Large Woody Debris (also known as Large Woody Material)

SMA- Shoreline Management Act

SMP- Shoreline Master Program Update

Marine Vegetation- Dept. of Ecology's Washington Coastal Atlas data for patchy, continuous or beds of eel grass, kelp and/or salt march

Mean Annual Flow- streams with more than 20 cubic feet per second *mean annual flow* are within the shoreline jurisdiction; average of the annual mean flows over a period of many years; not the same as annual mean flow with is the average daily flow over a one-year period.

Mesotrophic- Moderate amounts of nutrients; characterized by mostly clear water, with some aquatic plants and fish.

Modifications and Utilities- include any known culverts hindering natural riparian functions (i.e. salmon passage, the transport of Large Woody Debris/Material and flows), roads intersecting with the jurisdictional area, development (including single family residences) within the jurisdictional area, other structures (dikes, fish ladders, dams, etc.), State Regulated Clean-Up Sites and any other modifications reported as unique to the watershed in question.

Mosquito Fleet Trail- Sytem of over 40 historical ports that connected the people and economy of Kitsap County; County, cities and other agencies have been working to preserve and enrich this history through a point-of-interest trail, highlighting environment, history and culture of each area.

Noxious Weed- By definition of RCW 17.10.010, a noxious weed is a plant that, once established, is highly destructive, competitive or difficult to control using cultural or chemical practices. In more specific terms, a noxious weed is a plant that was introduced to Washington State, is difficult to control and damaging to our economy and natural resources. They often spread via waterways and an infestation at the watershed-scale could indicate infestations throughout. Those plants and locations listed in this report are only those observed or reported to the Kitsap County Noxious Weed Control Program. It should be recognized that the absence of any noxious weeds in a Summary table does not indicate an absence in real-life.

Oligotrophic- Very low nutrients; characterized by very clear water, with very few aquatic plants and fish.

Other Designations- refers to those categorized designations that are not attached to any current regulatory mechanism like Critical Areas

Overhaning Structure- as in the Kitsap Nearshore Inventory data, collected in the summers of 2007 and 2008: any house, shed or deck which all or partially hangs over the Ordinary High Water Mark (OHWM). This data set did NOT

include those structures such as piers or docks, which incorporated any pilings (these were recorded under the Piers/Docks section of the data set).

Overhanging vegetation- as in the Kitsap Nearshore Inventory data collected in the summers of 2007 and 2008; any vegetation that hung over the Ordinary High Water Mark (OHWM). The original data was collected with the same range values, but for each Nearshore Assessment Unit (NAU). The information presented in this report is an average of the NAU ranges within the Drift Cell.

Percent Armored- This number is derived from dividing the total feet armored within the drift cell by the total number of feet within the drift cell, as listed in the Kitsap Nearshore Assessment.

**Priority Habitats and Species-** WDFW list of habitat types (crucial or important areas to many species) and species (state or federally listed as threatened, endangered, candidate, or sensitive; animal aggregations that are considered vulnerable; and species of recreational, commercial or Tribal importance that are considered vulnerable).

PSNERP- Puget Sound Nearshore Ecosystem Restoration Project: a large-scale initiative to identify significant ecosystem problems, evaluate potential solutions, and restore and preserve critical nearshore habitat. Partnership includes the U.S. Army Corps of Engineers (Corps), state, local, and federal government organizations, tribes, industries, and environmental organizations; PSNERP Watershed #s refer to the identification numbers given to each known watershed/stream. These are used in this Report to quantify the number of freshwater inputs to the Drift Cell.

Public Access- All areas within 200 feet of the OHWM that are publically owned, which are current or potential public access (as defined in WAC 173-26-221(4)(a)) sites. Not listed are the hundreds of Right-of-Ways (usually for utilities) and road-ends that provide legal access to the shoreline, though parking may be minimal or non-existent.

Refugia (Salmonid) - high-quality habitat areas that provide refuge for members of the salmon family including salmon, char and trout. The *Kitsap Salmonid Refugia Report* (May et al. 2003) identifies priority areas that are important for the conservation, enhancement, and restoration of local salmon populations. Category A represents priority refugia with natural ecological integrity; Category B represents primary refugia with altered ecological conditions; Category C represents secondary refugia with altered ecological conditions; and Category D represents potential future refugia.

**Shoreform Change-** as in the Marine Shoreline Summary tables, uses the PSNERP Comprehensive Change Analysis for Puget Sound (Anchor, 2009) to identify and compare past and present shoreforms (ex. Bluff-backed beach converted to Artificial).

Species (regulated) - those state and federal listed species including those designated as endangered, threatened, sensitive, candidate, and monitored that have been observed. Additionally, data for other species considered a priority by Washington Department of Fish & Wildlife are also included. The species included in each table are those present in the watershed/drift cell and are not site-specific (except Bald Eagle). The rationale for this reporting method is the sensitivity of endangered species locations and that many species will utilize and migrate through a larger territory, not only a specific location. The "(1)" and "(2)" descriptor after the species indicates whether it is a Class I or Class II Wildlife Habitat Conservation Area (also listed in the Critical Areas section of the table). See Kitsap County Code (KCC) 19.300.310 (B) (3).

Stream (S) or (F) - S= Shoreline of the State, F= Fish Bearing Stream

SFR- Single Family Residence

Temp. - Temperature

Terrestrial Vegetation- Riparian Assessment completed in 2010 by the Point No Point Treaty Council.

Mature Forest category includes conifers, deciduous and mixed trees with stem sizes over 6-8 inches. The Other Natural Vegetation category includes young forest, scrub/shrub, marsh and natural areas.

Non-Forest category includes lawns, roads, buildings and other unnatural cover. Two other categories, Water and Offshore, were not included in the report and therefore the numbers should never equal 100%.

Total % Forested- as relates to the Freshwater Shoreline Summary tables, derived from adding Deciduous, Coniferous and Mixed landcover data and dividing by the total watershed acres to determine the % of the watershed that is forested. (DOC et al. Land Cover, 2006)

Total % Impervious- as relates to the Freshwater Shoreline Summary tables, derived from adding Low, Medium and High Intensively Developed with Developed Open Space and dividing the total by the number of acres in the watershed to get the total % impervious. Note that the two numbers, % impervious and % forested will NOT equal 100%, as there are other land uses in effect (DOC et al. Land Cover, 2006)

Water Flow Management Category- as relates to the Watershed Characterization study (Stanley et al 2009); The recommendation for the water flow processes, from the Water Flow Synthesis score(s) in the "green" table of the Freshwater Shoreline Summary tables.

WDFW- Washington Department of Fish and Wildlife

Wetland- Wetlands are those areas inundated or saturated by surface or ground water at a frequency and duration sufficient to support vegetation typically adapted for life in saturated soil conditions. They include, but are not limited to, ponds, marshes, bogs, wet meadows and swamps, which are identified by three general characteristics:

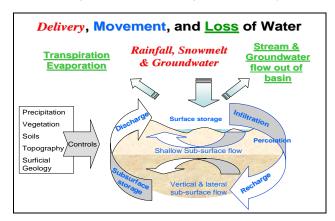
Hydric Soils - soils saturated with water

Water (hydrology) - the presence of standing water at least part of the year

Hydric Plants – water tolerant or water dependent species

Wildlife Habitat Conservation Area (Class I)- Habitats recognized by federal or state agencies for state and/or federally listed endangered, threatened and sensitive species; Areas targeted for preservation by federal, state and/or local governments that provide fish and wildlife habitat benefits; Areas that contain habitats and species of local importance (California Sea Lions, Bald Eagle, Common Loon, Pacific Pond Turtle, Peregrine Falcon, Chinook Salmon, Pink Salmon, Steelhead, Hood Canal Summer Chum)

Wildlife Habitat Conservation Area (Class II) - Habitats for state-listed candidate and monitored species documented in maps or databases that if they are altered, may reduce the likelihood that the species will maintain and reproduce over the long term. (Harbor Seal, Purple Martin, Great Blue Heron, Caspian tern, Osprey, Pacific lamprey, Pileated woodpecker, Reticulated sculpin, Western toad)



Delivery Importance: Recharge areas with higher amounts of precipitation; Rain-on-snow zones; Snow-dominated zones

**Delivery Impairment:** Reduction of forest cover in rain-on-snow and snow dominated zones; Watershed imperviousness

Surface Storage Importance: Saturated areas; Areas of low gradient; Floodplains

Surface Storage Impairment: Rural & urban land use; Loss of depressional wetlands; Miles of impaired stream through unconfined & moderately confined floodplains; Dikes and levees on stream reaches with floodplains; Dams

Ground Water Recharge Importance: Low permeability deposits; High permeability deposits; Deep permeable deposits

Ground Water Recharge Impairment: New construction; Land uses with impervious cover on geologic deposits of low permeability; Non-forested vegetation on geologic deposits of low permeability; Non-forested vegetation

on geologic deposits of high permeability; Land uses with impervious cover on areas of high permeability; Utility lines, Septic systems, Unlined irrigation canals

Ground Water Discharge Importance: Floodplains intersecting permeable deposits; Slope breaks intersecting area of hydric soils extending into lower gradient area; Stratigraphic pinchouts; Contact areas between geologic deposits of different permeabilities

Ground Water Discharge Impairment: Roads; Well locations and density, Drawdown patterns, Reduced Baseflow, pumping rates and volumes; Land use type (urban/rural) in floodplains and wetlands

Water Flow Synthesis Importance: Sum of Delivery, Surface Storage, Groundwater Recharge and Groundwater Discharge Importance scores

Water Flow Synthesis Impairment: Sum of Delivery, Surface Storage, Groundwater Recharge and Groundwater Discharge Impairment scores

From: Puget Sound Water Characterization Project: Description of Methods, Models and Analysis, DOE. March 2010 v.2

#### 2 BACKGROUND

#### 2.1 Geography

**Kitsap County** is centrally located in the Puget Sound region on the northern Kitsap Peninsula. The Puget Sound surrounds Kitsap County on the north and east, while the shoreline of Hood Canal stretches along the western extent. Kitsap County is bordered by Pierce and Mason Counties on the south. It is approximately 393 square miles in area (336 sq. mi. in unincorporated Kitsap County) with 216 miles of marine shoreline (excluding Bainbridge Island). (Kitsap County Comprehensive Plan, 2006).

Resource management areas within Kitsap County include: Water Resource Inventory Area (WRIA) 15, South Puget Sound Action Area, North-Central Puget Sound Action Area, Hood Canal Action Area, West Sound Watersheds Lead Entity, and the Hood Canal Lead Entity. Fisheries Enhancement groups that work in Kitsap include: South Puget Sound Salmon Enhancement Group, Hood Canal Salmon Enhancement Group, and the Mid-Sound Fisheries Enhancement Group.

In addition, Kitsap County is located within the following state agency management areas: Department of Ecology Northwest Region, Department of Fish and Wildlife Coastal Region-6, Department of Natural Resources South Puget Sound Region, and the Department of Transportation Olympic Region.

#### 2.2 Climate

The Climate in Kitsap County reflects the moderating influence of Puget Sound and the Pacific Ocean. The area experiences short, cool, dry summers and prolonged mild, wet winters. During the winter, the average temperature is 40-50°F during the day and 30-40°F at night. During the summer, the average temperature in 70-80°F during the day and 50-60°F at night (Kitsap County Comprehensive Plan, 2006).

Annual precipitation ranges from an average of less than 30 inches on the northern end of the peninsula to 80 inches around Seabeck-Holly (Purdy, 2006). The overall mean precipitation value is 49.58 inches for the entire County (from 1991-2006 data). The prevailing winds from the south-southwest and the "rain shadow" effect created by the Olympic Mountains contribute to this geographic variation in precipitation throughout the County. Typically, 80% of the region's precipitation falls between October and March. July is the driest month and December is the wettest. Winter storms may bring strong winds and heavy rains, which can damage trees, buildings, and utility lines and cause flooding. Temperatures rarely drop below freezing; therefore snowfall accumulation is minimal (Kitsap County Comprehensive Plan, 2006).

Recent climate change analysis for our region in The Washington Climate Change Impacts Assessment: Evaluating Washington's Future in a Changing Climate (Climate Impacts Group, 2009) (moderate range of predictions), show temperatures increasing by 2.0°F by 2020, 3.2°F by 2040 and 5.3°F by 2080. Increased temperatures will lead to higher water demand from forests and subsequent Douglas Fir population declines by 2060. Models show that Kitsap Peninsula Doug las Fir populations are at a particular risk. Precipitation shows an increase of 1.3-3.8%, with significant changes in seasonality. wetter winters and dryer summers. Precipitation events are likely to be less frequent but more intense, with an increase in winter stream flows. Low Impact Development techniques may help mitigate some of these impacts. However, the warming stream temperatures and altered stream flows will likely reduce the reproductive success for many salmon populations, particularly Summer Chum. Sea level rise (moderate projection) is expected to be up 6" by 2050 and 13" by 2100 for Puget Sound, taking into account global sea level rise, vertical land movement and atmospheric dynamics. Sea level rise may create some ambiguity in property boundaries due to a shift in where the actual high tide occurs. Changes in tide levels may also reduce shellfish harvest periods by over 30%, and while the range and magnitude of the effects of ocean acidification cannot be quantified at this time, they are thought to be substantial. Higher tides and intensity of storm events will also increase landslide frequency in Puget Sound. Flooding will likely be an increasing problem on river deltas, points, spits, barrier beaches, pocket beaches and berms with low backshore areas, making building in these areas increasingly risky.(Littell, et al., 2009)

Projected Scenarios for Sea Level Rise at 2050 and 2100 for Puget Sound			
	2050	2100	
Very Low	3"	6"	
Medium	6"	13"	
Very High	22"	50"	

From the Washington Climate Change Impacts Assessment, Littell, 2009

#### 2.3 Soils, Geology and Hydrology

Erosion and deposition by glaciers (the most recent ending about 12,000 years ago) have helped to level the peninsula's landscape. The principle rock formations underlying the county include basalt and sandstone formed millions of years ago and silt, sand, clay and gravel deposits left by glacial ice and subsequent action of streams.

Broad glacial drift plains and gently rolling hills characterize much of the county. Many of the long valleys are occupied by wetlands, generally oriented north to south, parallel to the direction of the ice movement. The basalt bedrock of the Green and Gold Mountain area resisted glacial erosion. Kettle lakes and ponds are located throughout the county and were formed where large chunks of ice were stranded as the glacier receded north

Soil deposits in the county are mostly derived from glacial till or glacial outwash, although some are derived from weathered basalt, organic material or alluvial deposits. The predominant soil in the county is Alderwood gravelly sandy loam, which is moderately deep (20-40 inches), formed on glacial till, moderately well-drained with a slope up to 30%. Water moves slowly through this soil, with permeability ranging from 0.6-6 inches per hour and a perched water table at a depth of 20-36 inches from January to March. Those soils derived from glacial outwash are highly permeable, excessively well-drained soils and often devoid of wetlands or streams. (KC Comprehensive Plan, 2006).

#### 2.3.1 Seismic and Geologic Hazards

Geologically hazardous areas are those areas that, because of their susceptibility to erosion, landslides, debris or mudflows, or other geologic events, are generally not ideal for development. The Kitsap County Critical Areas Ordinance (KCC 19.400) divides geologically hazardous areas into two main categories: Areas of High Geologic Hazard and Areas of Moderate Geologic Hazard. Most of these areas tend to be along the marine shoreline and freshwater stream banks and ravines.

Kitsap County is in a seismically active area. One major fault, the Seattle fault, begins in Kitsap County and runs east across Bainbridge Island and across Puget Sound. It affects the Central Kitsap portion of the county as well as the Port Orchard vicinity. Area slopes greater than 40%, instable slopes and areas with hydric soils are more prone to impacts (Kitsap County Comprehensive Plan, 2006).

#### 2.3.2 Critical Aquifer Recharge Areas (CARA)

Critical aquifer recharge areas are land areas that contain hydrogeologic conditions that facilitate aquifer recharge and/or transmit contaminants to an underlying aquifer. Category one critical recharge areas are areas where the potential to adversely affect groundwater is high. Category two aquifer recharge areas are areas that provide recharge effects to current aquifers or aquifers with potential for potable water supplies, and are vulnerable to contamination. Category two aquifer recharge areas occupy the majority of the county's limits (Kitsap County Title 19, Critical Areas Ordinance, 2005).

## 2.3.3 Frequently Flooded Areas / Critical Drainage Area / Channel Migration Zones

Frequently Flooded Areas (FFA) are all Kitsap County lands, shorelands and waters that are within the one-hundred-year floodplain as designated by FEMA on Flood Insurance Rate and Boundary Maps dated December 18,2007 (Kitsap County Title 19, Critical Areas Ordinance, 2005, and Kitsap County Code Title 15 Flood Hazard Areas, 2003). These areas are found along most major stream and river floodplains within the county and nearshore wetland areas. For shorelines, FFAs are defined not only by the FEMA maps, they are also defined by the FEMA-designated base (100-year) flood elevations.

Critical Drainage Areas in Kitsap County are defined by at least one of the following: determined to be a natural closed depression, identified as having poor drainage qualities by field investigations, determined to have a high potential for drainage and water quality problems, and/or sensitive to the effects of construction or development (Kitsap County Title 19, Critical Areas Ordinance, 2005). These areas include Hansville, Driftwood Keys, south Port Gamble, Edgewater, Indianola, Suquamish, Island Lake, portions of Clear and Barker Creeks at SR303, PSNS, Gorst, Manchester, Bethel-Sedgwick Corridor, Mace Lake (Olalla), Carney Lake and the Union River by Bremerton National Airport.

Channel Migration Zones (CMZs) were also assessed for the Inventory and Characterization. Channel Migration Zone means the area along a river where the channel(s) can reasonably be predicted to migrate over time as a result of naturally and normally occurring hydrological and related processes when considered with the characteristics of the river and its surroundings (WAC 173-26-026(6)). Generally, CMZs for Kitsap County streams lay within the 200' minimum jurisdiction for the floodways and as such, the shoreline jurisdiction is sufficient to address the CMZ extent. Updated information specific to CMZ areas may be available from the Washington Department of Ecology at a later date. The data sources reviewed for the CMZ s along Kitsap County Streams include SHIAPP channel gradient data, Lidar and Orthophotos. Activity in those areas would already be regulated under the SMP or Critical Areas Ordinance and/or Kitsap County Flood Title 15.

#### 2.4 General Land Use, Economics and Population

In general, Kitsap County is characterized by scattered small communities, homes on acreage, and large parcels of undeveloped land, outside of the urbanized centers and/or incorporated cities of Bremerton, Port Orchard, Silverdale, Poulsbo, Kingston, and Bainbridge Island. Land use in the unincorporated Kitsap County is dominated by rural residential and rural wooded designations (Kitsap County Comprehensive Plan, 2006). These designations represent 1:5 and 1:20 dwelling units per acre respectively. To a lesser degree rural protection, forest resource lands and park designations also comprise the County. The County contains numerous federally owned and operated facilities, including Submarine Base Bangor, Keyport Naval Undersea Warfare Center, Puget Sound Naval Shipyard, Department of Defense Supply Center, and the Manchester Fuel Depot/EPA, as well as the Suquamish and Port Gamble S'klallam Tribe Reservations.

The Kitsap County Comprehensive Plan (2006) highlights seven industries to target and/or retain for Kitsap County. They include (in order of size):

- Defense/government security systems and services (54% of all economic activity in Kitsap County is directly or indirectly related to the County's military bases)
- Marine Services and Equipment
- Back Office Operations (call and data centers)
- Recreation and Tourism (focused on both marine and lake shorelines, with travel spending increasing approx. 3.9% annually)
- Software and digital media
- Biomedical equipment and services
- Alternative and Environmental technology

The economic impacts from forestry have declined in recent decades, although the forest economy fluctuates with the market prices. Timber harvest is primarily occurring on private land; however, no harvest is currently allowed in the SMP jurisdiction without a Shoreline substantial development permit.

Aquaculture is an important industry reliant on healthy shoreline environments. 97% of gross sales from aquaculture (not wild harvest) in Kitsap County are from shellfish harvest, totaling between \$3.2 and 4.8 million annually (WA State Dept. of Revenue). The State also co-manages the wild stock harvest of geoduck with the tribes. The states portion of revenue from leasing tracts is about \$22 million per year (DNR, website). Kitsap County has five active tracts (830 acres) currently permitted for geoduck harvest. Beach closures to shellfish harvest due to bacteria or paralytic shellfish poisoning can impact how much harvesting may be done, both for recreation and commercial harvest or aquaculture.

Between 1980 and 2005, unincorporated Kitsap County's population increased by 60% (about 2.5% per year) to 167,920 (63% increase for total County to 240,400), making it the third densest county in Washington state. By 2025, Kitsap County's population is projected to increase by 38% from 2005 levels (or 1.44% annually) to approximately 331,571 (moderate projectections). Most new population (76%) is expected to occur within the existing UGA boundaries. Between 2000 and 2005, 72% of population growth was due to natural increase, while 28% was due to net migration.

Based on these population projections and an average household size of 2.6, 33,040 additional housing units will be needed by 2025 (between 2000-2005, 70% of new housing units were detached Single Family Residences). (Kitsap County Comprehensive Plan, 2006).

The average drift cell has between 21 and 22% of its total parcels either vacant or underutilized (21.38% for east Kitsap and 21.71% for Hood Canal) and of those parcels zoned commercial, an average of 10% remain vacant/underutilized in east Kitsap. These are, however, averages, and the parcel availability ranges from 0% to 67% (see Appendix D for more details and sources).

#### 2.5 Historic and Cultural Sites

Kitsap County's shorelines have a rich historic and cultural history, dating back thousands of years for the First Nations, and hundreds of years for early European settlement. The Suquamish Tribe and the Washington Department of Archaeology and Historic Preservation (DAHP) has provided Kitsap County with a general description of the types of artifacts or historic uses known, per drift cell area. This may include known historic camps or villages based on charcoal, shell middens, utensils or petroglyphs. It may aslo include areas with historic debris dating back to the late 19<sup>th</sup> and early 20<sup>th</sup> centuries. Such locations are provided certain protections and privaleges under state and federal laws. Any development activity which comes across such artifacts, are required to notify the DAHP.

In addition, structures along the shoreline have been listed on local, state and/or federal historic registries. State and federally registed historic sites are included in this report, however, locations registered locally are not. Every effort should be made to locate and acknowledge such sites for individual projects on the shoreline.

### 2.6 Shoreline Master Program Jurisdiction

The SMP Jurisdiction is comprised of the geographic area where the Shoreline Management Act (SMA) applies. The approved SMP becomes the official delineation of the SMA Jurisdiction. Some 20 acre + lakes have been added as they were missing from the previous SMP jurisdiction list. Once final approval and adoption takes place, the maps and descriptions of this SMP Update will replace the listots of water baodies in WAC 173-18, 20 and 22.In accordance

Federal lands are generally included within the shoreline jurisdiction, unless the land is used exclusively by the federal government. The federal lands in Kitsap County have exclusive federal jurisdiction, given the statutes provided in RCW 36.34. The SMA does not include any reference to tribal lands or Indian reservations. The SMP does apply to any land within reservation boundaries owned in fee by a non-tribal member.

In Kitsap County, the SMA applies to the following (RCW 90.58.040):

A. All marine waters of Puget Sound and Hood Canal, waterward from the Oridinary High Water Mark to the County line

- B. Rivers and streams with more than 20 cubic feet per second mean annual flow:
- Chico Creek (2.52 miles over 20 cfs mean annual flow)
- Gorst Creek (0.61 miles over 20 cfs mean annual flow)
- Blackjack Creek (1.30 miles over 20 cfs mean annual flow)
- Curley Creek (3.26 miles over 20 cfs mean annual flow)
- Burley Creek (0.38 miles over 20 cfs mean annual flow)
- Coulter Creek (1.61 miles over 20 cfs mean annual flow)
- Big Beef Creek (6.16 miles over 20 cfs mean annual flow)
- Union River (1.53 miles of river over 20 cfs mean annual flow)
- Tahuya River (4.29 miles of river over 20 cfs mean annual flow)
  - C. Lakes and reservoirs greater than 20 acres in area:
- Buck Lake (24.02 acres)\_
- Island Lake (45.23 acres)
- Wildcat Lake (116.64 acres)
- Kitsap Lake (28.75 acres)
- Chico Creek Headwaters (45.22 acres; lake over 20 acres- NEW)
- Square Lake (30.08 acres- NEW)
- Long Lake (336.19 acres)
- Mace Lake (31.05 acres- NEW)
- Horseshoe Lake (45.61 acres)
- Big Lake (22 acres-NEW)
- Wicks Lake (21.16 acres- NEW)
- Sunnyslope Lake (25.82 acres; lake over 20 acres-NEW)
- Oakridge Lake (87.54 acres; lake over 20 acres-NEW)
- Carney Lake (18.99 acres)
- Wye Lake (40.81 acres)
- Fern Lake/Koeneman Lake (20.85 acres-NEW)
- Miller Lake (25.59 acres)
- Lake Wm. Symington (63.13 acres)
- Lider Lake (29.39 acres- NEW)
- Tiger Lake (5.95 acres in KC SMP Jurisdiction)
- Panther Lake (73.44 acres)
- Mission Lake (90.56 acres)

- Tahuya Lake (158.07 acres)
- Tin Mine Lake (26.56 acres)
- Dewatto Wetland (21.23 acres; lake over 20 acres- NEW)
- Morgan Marsh (105.47 acres)
- Hintzville Beaver Ponds (52.24 acres)
  - D. Wetlands associated with these waterbodies (associated means they are in proximity to and either hydrolically influence or are influenced by the shoreline, WAC 173-22-040).

There are multiple associated wetlands for streams and lakes. Two are associated with the marine shoreline:

- Point No Point Floodplain
- Do-Kag-Wats
  - E. Shorelands adjacent to these waterbodies which are:
- 200' inland from the Ordinary High Water Mark
- A floodway plus the contiguous floodplain 200' landward of the floodway
- Associated wetlands and river deltas.

Local Options for Kitsap County shoreland areas are discussed below:

The river corridor option: The SMP identifies an opportunity to expand the SMP jurisdiction beyond the 200 ft. from the OHWM for the areas of the FEMA floodplain that lie outside of the 200ft. In Kitsap County, these areas of the floodplain that extend beyond the 200' jurisdiction weave in and out of the jurisdiction line where the overall area is relatively small; ranging from .37 acres for Chico Creek to the larger total of 10.46 acres for Big Beef creek. Kitsap County Title 19, Critical Areas Ordinance, 2005, and Kitsap County Title 15, Flood Hazard Areas, 2003 adequately oversee development proposals that occur in the FEMA floozone lying in and out of the SMP 200' jurisdiction and as such, Kitsap County staff do not recommend the inclusion of the added floodplain area in the SMP jurisdiction.

Stream*	Number and Size Range of FEMA Floodplain Outside of the SMA Jurisdiction
Chico Creek	5 areas .0125 acres
	Total37 acres
Curley Creek	4 areas .03-3.99 acres
	Total- 4.68 acres
Tahuya River	8 areas .08-1.74 acres
	Total - 5.07 acres
Big Beef	5 areas: .009-9.42 acres
	Total- 10.46 acres

<sup>\*</sup>Kitsap County streams measured downstream of the 20 cfs point that include floodplain area extending beyond the 200 ft. Jursdiction

2) Critical area buffers option: Local governments may extend the shoreline jurisdiction to include "land necessary for buffers for critical areas that occur within shorelines of the state. (RCW 36.70A and RCW 90.58.030(2) (f) (ii)". This option applies to critical areas that lie partly in and partly out of the shoreline jurisdiction. Kitsap County staff recommends that the SMP jurisdiction remain at the required minimum and that the CAO buffer requirements for the outlying areas be maintained in order to consistently continue to protect the critical areas pursuant to Kitsap County Title 19.

#### 2.7 Marine Shoreline

Kitsap County has approximately 216 miles of marine shoreline (including Blake Island and cities, except Bainbridge Island), characterized by many bays, inlets and pocket estuaries. Other coastal landforms such as spits, bluffs, lagoons, tide flats, stream and tidal deltas, and rocky outcrops are also found along Kitsap County shoreline. These shoreforms, created by physical processes, provide the canvas for specific biological characteristics and ecosystem functions.

Kitsap County's nearshore area encompasses a wide variety of conditions, ranging from relatively unmodified reaches of natural shoreline to developed parcels with private residences with associated armoring structures, as well as highly developed industrial areas.

The marine shoreline has been divided into Drift Cell units, providing a landscape scale unit. Drift cells "act as closed or nearly closed systems with respect to transport of beach sediment". These units form the basis for establishing and maintaining habitat structure, ecological processes and ecological functions. These drift cells converge (form points) or terminate into areas considered to lack longshore drift (bays), and therefore coalesce to form larger interrelated systems, just as upland watersheds may include aggregations of smaller watersheds or subbasins (Borde et al. 2009).

At the site-scale, Nearshore Assessment Units (NAUs) further divide the shoreline based upon geomorphic classification and are derived from the East and West Kitsap County Nearshore Habitat Assessment and Restoration Prioritization Framework. These include rocky beach, depositional beach, barrier beach, sediment source and transport beach, delta lagoon, tidal delta, drowned channel, and many others.

#### 2.7.1 Physical Characteristics

The Kitsap County Nearshore Inventory, was conducted by walking the 216 miles of marine shoreline. Some of he results identifying the physical make-up of this marine shoreline by Nearshore Assessment Unit are as follows (Kitsap County Nearshore Inventory, 2007/2008):

Major Substrate of the beach (% of total NAUs with this as the dominant substrate type at the Ordinary High Water Mark; Bedrock was classified under bank type, see below):

Mixed Coarse: 36%

Gravel: 26%Cobble: 14%

Mud: 12%Sand: 11%Clay: 1%

Shoreline Bank Type (% of total NAUs with this as the dominant bank type)

No Bank (no cut bank or immediate change in elevation between the shoreline and upland): 17%

Low Bank (1-6' cutbank): 32%

High Bank (greater than 6'): 31%

Marsh or Lagoon: 10% Rocky (bedrock): 3%

Slides:

 186 locations of slide activity were inventoried, amounting to an average of 0.86 sites per mile of shoreline

#### 2.7.2 Biological Characteristics

#### 2.7.2.1 Fish and Wildlife

Several aquatic and marine species depend on Kitsap's shorelines for all or part of their life cycles. The following species have been designated for protection on some level by federal, state or local resource management agencies and are known or potentially occur in Kitsap County. Local Class 1 and 2 Wildlife Habitat Conservation Area refers to the KCC Title 19 Critical Area Ordinance.

Bald Eagle (Federal Species of Concern, State Listed Sensitive, Local Class 1 Wildlife Habitat Conservation Area). In July 2007, the bald eagle was removed from protection under the federal Endangered Species Act. However, two other federal laws still provide protection for the bald eagle, the Bald and Golden Eagle Protection Act and the Migratory Bird Treaty Act. These laws primarily address nest tree protection and protection from harassment. Bald Eagles are also protected on a local and state level within the State of Washington under RCW 77.12.655 and WAC 232-12-292.

Marbled Murrelet (Federal and State Listed Threatened). The estimated Puget Sound population is just under 6,000. Marbled murrelets spend most of their lives in the marine environment where they consume a diversity of prey species including small fish and invertebrates. Nesting occurs in larger, old-growth upland forest areas with a high abundance of platforms (forks, etc.). They have been known to abandone nesting sites which have become highly fragmented.

Killer Whale (Southern Resident Distinct Population Segment (DPS) (Federal and State Listed Endangered). In February 2010, ,the Southern Resident population was at 89 (98 in 1995). Threats include: declining salmon abundance, exposure to toxic pollutants and vessel noise/presence.

Humpback Whale (Federal and State Listed Endangered)

Chinook Salmon (Puget Sound Evolutionary Significant Unit (ESU) (Federal Listed Threatened and State Listed Species of Concern, Local Class 1 Wildlife Habitat Conservation Area)

Steller Sea Lion (Federal and State Listed Threatened). Forage near shore and use terrestrial habitat as haul-out sites for rest, molting and rookeries. Their prey includes herring, salmon, sand landce and bivalves.

Bull Trout (Coastal/Puget Sound ESU) (Federal Listed Threatened and State Listed Species of Concern). Marine foraging along Kitsap County Puget Sound and Hood Canal Shorelines; rely on abundance of forage fish; only anadromous population segment in the United States.

Coho Salmon (Coastal-Puget Sound/Straight of Georgia ESU) (Federal Listed Species of Concern)

Chum Salmon (Hood Canal summer-run ESU) (Federal Listed Threatened and State Listed Species of Concern, Local Class 1 Wildlife Habitat Conservation Area)

Steelhead Trout (Puget Sound DPS) (Federal Listed Threatened, Local Class 1 Wildlife Habitat Conservation Area)

California Sea Lions (Local Class 1 Wildlife Habitat Conservation Area). Males seen in Puget Sound from fall to spring.

Pink Salmon (Local Class 1 Wildlife Habitat Conservation Area)

Harbor Seal (Local Class 2 Wildlife Habitat Conservation Area)

Purple Martin (Local Class 2 Wildlife Habitat Conservation Area). Nest in natural cavities or trees along the shore, not now (due to habitat loss and competition from non-native cavity nesters) rely more heavily on human-built nests (colonies places in Brownsville, Poulsbo, Seabeck, Bainbridge, Silverdale and Driftwood Keys).

Great Blue Heron (State Monitored and Local Class 2 Wildlife Habitat Conservation Area). Non-migratory bird is a habitat bridge an indicator of environmental health. Feeds in marine eelgrass meadows and nests in nearshore forests (productivity linked to proximity between foraging and nesting areas).

Caspian tern (Local Class 2 Wildlife Habitat Conservation Area). Prefers bays and estuaries, with nests on low sand or gravel beaches. Primary prey salmonid smolts.

Osprey (State Monitored and Local Class 2 Wildlife Habitat Conservation Area). Nest and feed near marine and fresh waters which support medium-size fish with dead trees near water for nesting.

Olympia Oyster (State Monitored). Prefers brackish waters for bays and estuaries with firm substrate, constant water and few predators. Most productivity limited to areas with larval production from nearby remnant populations (Liberty and Dogfish Bays in Kitsap).

In addition, WDFW Priority Habitat and Species include Bald Eagle, Harbor Seal, Harlequin Duck, Surf Scoter, Shorebird Concentrations, Waterfowl Concentrations, Cliffs/Bluffs, Estuarine Zone, Lagoons and Wetlands.

Shellfish are another ecological and economic component of Kitsap County shorelines. The following have been surveyed and mapped when of sufficient densities to be commercially or recreationally important:: Dungeness Crab (on the WEFW Priority Habitat and Species list), Hardshell Clam, Subtidal Hardshell Clam, Geoduck, Oyster beds and Pandalid Shrimp.

Forage fish also on the WDFW Priority and Habitat Species List in the Kitsap County area include surf smelt, Pacific sand lance, northern anchovy and Pacific Herring. Forage fish are critical prey for a large variety of marine life including seabirds, wading birds, harbor seals, and marine fish, waterfowl and other animals. Their populations are also a valuable indicator of the health and productivity of our marine environment.

Two species of forage fish, surf smelt and Pacific sandlance, spawn at hight tides on the upper beach of many of Kitsap shorelines. Developing eggs attached to small gravel or sand grains remain on the upper beach for 2-6 weeks. Pacific herring deposit eggs during a coupld of months in the sinter and spring, predominantly on eeelgrass and macroalgae located is several distinct areas of Kitsap County. Spawning habitats of surf smelt, Pacific sand lance and Pacific herring are formed by a suite of specific habitat conditions (e.g. substrate, wave energy) that are vulnerable to shoeline alteration. Maintaining the habitat processes that support these spawning habitats is critical to forage fish populations. Salmon utilize both the fresh and marine waters of Kitsap County. The marine shoreline supports various life stages for chum, coho, pink, Chinook, and sockeye salmon, (as well as cutthroat and steelhead trout) as they migrate from freshwater to saltwater and then returj. Chum and pink salmon migrate to saltwater shortly after emerging from the gravel and remain is shallow protected nearshore waters for weeks to months int the spring/summer. Chinook salmon in Kitsap streams typically migrate to saltwater within a couple of months of emerging from gravel and are found in nearhore areas year-round, with peak abundance in May-June. Nearshore habitats provide small fish like juvenile salmon abundant food sources (salt marsh insects, small crustaceans, etc.) protection from predators and currents, and shelter (e.g.eelgrass). Studies indicate that not all of the juvenile Chinook found along Kitsap shorelines originate from Kitsap streams. By mid-summer, Chinook from throughout Puget Sound are found along Kitsap shores (Fresh et. 2005, Dorn and Best 2004, Dorn and Small 2008

#### 2.7.2.2 Vegetation

Marine vegetation plays an important role in the life cycles of many species along Kitsap County's shoreline. Eelgrass, kelp, and salt marsh habitats provide food and habitat for juvenile salmonids and other organisms. In addition, vegetation along the shoreline provides food, shade and shelter for marine and terrestrial wildlife as well as providing natural erosion control / prevention.

#### 2.7.3 Land Cover Characteristics

Based on the Kitsap County Nearshore Inventory, the following are summaries of land cover for the Marinenearshore environment:

- Overhanging Vegetation: any vegetation which was "hanging over" the Ordinary High Water Mark. Data was collected in ranges for each NAU. For example 0-25% overhanging vegetation means that the majority of the NAU had overhanging vegetation for 0-25% of its length.
- The East Kitsap shoreline experiences less overhanging vegetation at 39% compared with 57% on the West Kitsap Shoreline.
- 0-25% Overhanging vegetation was encountered in 64% of the shoreline reaches
- 25-50% Overhanging vegetation was encountered in 11%,
- 50-75% Overhanging vegetation was encountered in 9%, and
- 75-100% Overhanging vegetation was encountered in 16% of the shoreline reaches Vegetation Type (from Todd, 2010):

- Closed Canopy Forest: 29% of the shoreline (300 ft. upland and including tidal areas)
- Other Natural Vegetation: 7% of the shoreline
- Non-Forested: 34% of the shoreline

Invasive (from the Kitsap Nearshore Inventory, 2007/2008):

- 13% of the Reaches were found to be populated with invasive species on 25% to 50% of the Reach
- 6% of the Reaches were found to be populated with invasive species on 50% to 75% of the Reach
- 2% of the Reaches were found to be populated with invasive species on 75% to 100% of the Reach

#### 2.7.4 Land Use Characteristics

Shoreline Land use and structures are generally summarized below from data collected in the Kitsap County Nearshore Inventory (2007/2008).

Shoreline Use (% of NAUs that had all or part of each land use):

Single family residences: 73%

Commercial / Industrial: 12%

Public Use/Park: 18%

Undisturbed:18%

Marinas: 4%

Shoreline structures found in the Kitsap Nearshore Inventory included:

- 82 miles, or 38%, of the marine shoreline is armored. These armored areas are not contiguous, and are spread out along the shoreline, often interspersed among the more pristine areas (includes bulkheads, rip-rap, gabion, etc.). The east Kitsap Peninsula is more heavily armored at 39%, vs. 25% for Hood Canal.
- 3,677 outlets (outfall pipes) or an average of 17 per mile. Actual number is higher, as 887 of these occurrences were grouped, such as those found in bulkheads. This included natural streams, beach seeps, culverts, private drainage pipes and bulkhead drainage.
- 417 Overhanging structures (average 2 per mile). Decks accounted for 60%, houses
  accounted for 22% and other buildings accounted for 15% of this category. A
  structure was considered "overhanging" if it shaded the beack at or below the
  OHWM, but did not include piers (counted in another category).
- 521 Piling occurrences (actual number much higher) not associated with any structure were inventoried.
- Private access points such as stairs, averaging approximately 12 per mile.
- 638 boat launches (average 3 per mile). 33% of these boat launches where observed to intercept natural sediment transport along the beach.

- 808 piers, docks and/or floats (3.7 averaged per mile).
- 1,204 buoys (5.6 buoys per mile).

#### 2.8 Freshwater Shoreline

# 2.8.1 Streams and Floodplains

Freshwater streams are numerous in Kitsap County, with 975 miles currently mapped. Streams on the eastern half of the Peninsula drain into several large inlets within western Puget Sound, and streams on the western half drain into Hood Canal (Frissell, C. et al., 2001). The eastern streams are relatively smaller than those on the western side (Haring, 2000); however, these eastern streams historically supported substantial salmon runs (Williams et al. 1975).

Kitsap Streams and all associated wetlandsthat are considered Shorelines of the State and included in this Report are:

- Point No Point Floodplain (floodplain associated with the marine shoreline)
- Do-Kag-Wats (floodplain associated with the marine shoreline)
- Chico Creek (2.52 miles over 20 cfs mean annual flow)
- Gorst Creek (0.61 miles over 20 cfs mean annual flow)
- Blackjack Creek (1.30 miles over 20 cfs mean annual flow)
- Curley Creek (3.26 miles over 20 cfs mean annual flow)
- Burley Creek (0.38 miles over 20 cfs mean annual flow)
- Coulter Creek (1.61 miles over 20 cfs mean annual flow)
- Big Beef Creek (6.16 miles over 20 cfs mean annual flow)
- Union River (1.53 miles of river over 20 cfs mean annual flow)
- Tahuya River (4.29 miles of river over 20 cfs mean annual flow)

# 2.8.1.1 Physical Characteristics

Streams and rivers in Kitsap County largely represent lowland-type streams with moderate gradients. Many of these streams originate from lakes, ground water discharge, or swamp-like headwater wetlands that may be shared between watersheds. Likewise, some adjacent watersheds share a common regional aquifer, which contributes significantly to the summer flows of these streams. Due to the lower elevations, none of the streams are supported by snow runoff (Williams et al. 1975). Stream profile characteristics are pool-riffle in nature with water quality and aquatic insect production highly conducive to anadromous fish production (Williams et al 1975).

Riparian areas in Kitsap County consist of various forest-seral stages, ranging from deciduous forest to mixed deciduous-coniferous forest to coniferous forest. Vegetation characteristics of the riparian area (such as large woody debris recruitment, overhanging vegetation, species composition, canopy cover etc.) vary significantly within and between watersheds.

#### 2.8.1.2 Biological Characteristics

Kitsap County has 505 stream miles mapped as Type-F (fish bearing) (Washington Department of Natural Resources, 2006). The lowland streams of Kitsap County are ideal for chum and coho salmon due to low gradient and extensive wetland headwaters. Chum salmon spawn in the lower sections of streams typically, as they connot negotiate obstacles as will as coho salmon. Since their young move directly to salwater, the low gradient streams of Kitsap provide ample spawning habitat for chum. Coho salmon are able to jump and migrate further into the watershed, sllowing the coho juveniles to distribute widely in the watershed during the year that they reside in freshwater. Chinook salmon, a federally listed, spawn in some of the larger Kitsap streams (e.g. Dogfish and Gorst Creeks) and utilize Kitsap County nearshore and estuarine areas for foraging. Hood Canal summer chum are found in a few of the Hood Canal streams on the Kitsap County side while the chum juveniles are found throughout Hood Canal shorelines. Cutthroat and steelhead are found in many Kitsap streams as both resident and anadromous life histories. Cutthroat, steelhead and coho juveniles are often found in a lakes and wetlands. Protected species (other than salmonids) commonly associated with freshwater habitat in Kitsap County include:

Bald Eagle (Federal Listed Species of Concern, State Listed Sensitve, Local Class 1 Wildlife Habitat Conservation Area)

Common Loon (State Monitored). Avoids densly populated areas. Needs lakes (over 50 acres), bays and inlets with islands and/or shallow waters. Nests area within 5 feet of the water with screening vegetation.

Pacific Pond Turtle (State Listed Endangered). Needs slow moving streams, marshes,ponds and lakes with muddy bottoms and logs/leaf little for nesting. Dissapeared from Puget lowland by 1980s, with a few remaining adults, due to disease, upland and aquatic habitat loss and predator introduction (bull frogs and bass).

Peregrine falcon (Federal Listed Species of Concern, State Listed Sensitive, Local Class 1 Wildlife Habitat Conservation Area)

Osprey (State Monitored, Local Class 2 Wildlife Habitat Conservation Area)

Pacific Lamprey (Federal Listed Species of Concern, State Monitored, Local Class 2 Wildlife Habitat Conservation Area)

Pileated Woodpecker (State Monitored). Typically roosts in large trees (dead or branches), especially Western Hemlock and Western Red Cedar.

Reticulated Sculpin

Western Toad (Federal and State Listed Species of Concern, Local Class 2 Wildlife Habitat Conservation Area)

WDFW Priority Habitat and Species: Mountain Quail, Beaver, Mink, Wood Duck, Waterfowl Concentrations and Wetlands

#### 2.8.1.3 Land Use / Land Cover Characteristics

Streams and floodplains in Kitsap County are varied in land use. Some have access to their floodplains, while others are heavily channelized or even armored through residential and commercial areas. Associated wetlands and floodplains of some streams have been cleared and filled for development. Agricultural practices can impact water quality impacts Some streams have associated hatcheries that can impact fish access, health and flows.

#### 2.8.2 Lakes

Lakes (see definition in section 1.2) that are greater than or equal to 20 acres in size and their associated wetlands are classified as shorelines of the state and are included in this report. There are 27 such lakes in Kitsap County. They include:

- Buck Lake (24.02 acres)\_
- Island Lake (45.23 acres)
- Wildcat Lake (116.64 acres)
- Kitsap Lake (28.75 acres)
- Chico Creek Headwaters (45.22 acres; lake over 20 acres- NEW)
- Square Lake (30.08 acres- NEW)
- Long Lake (336.19 acres)
- Mace Lake (31.05 acres- NEW)
- Horseshoe Lake (45.61 acres)
- Big Lake (22 acres-NEW)
- Wicks Lake (21.16 acres- NEW)
- Sunnyslope Lake (25.82 acres; lake over 20 acres-NEW)
- Oakridge Lake (87.54 acres; lake over 20 acres-NEW)
- Carney Lake (18.99 acres)
- Wye Lake (40.81 acres)
- Fern Lake/Koeneman Lake (20.85 acres-NEW)
- Miller Lake (25.59 acres)
- Lake Wm. Symington (63.13 acres)
- Lider Lake (29.39 acres- NEW)
- Tiger Lake (5.95 acres in KC SMP Jurisdiction)
- Panther Lake (73.44 acres)
- Mission Lake (90.56 acres)
- Tahuya Lake (158.07 acres)

- Tin Mine Lake (26.56 acres)
- Dewatto Wetland (21.23 acres; lake over 20 acres- NEW)
- Morgan Marsh (105.47 acres)
- Hintzville Beaver Ponds (52.24 acres)

# 2.8.2.1 Geomorphology

Natural lakes in Kitsap County have been formed through melting glacial ice and formed depressional areas. A few lakes are the result of man-made dams backing up streams or rivers into what were once wetland or meandering stream areas. Lakes will fill with sediments over time in a natural process called lake succession. This process may be expedited by anthropogenic causes associated with excess nutrients and aquatic noxious weeds.

#### 2.8.2.2 Land Use / Land Cover Characteristics

Many lakes in Kitsap County have been moderately to heavily built-out along their shorelines. Impacts from associated armoring, docks, floats and water quality issues are observed on several of these lakes. Nearly all of Kitsap County's freshwater public access occurs on lakes in the form of recreational access (i.e. swimming, fishing, boating). Some lakes (such as Fern Lake and Miller Lake) have either no surrounding development or public access.

#### 2.8.3 Wetlands

Wetlands are those areas inundated or saturated by surface or ground water at a frequency and duration sufficient to support vegetation typically adapted for life in saturated soil conditions. They include, but are not limited to, ponds, marshes, bogs, wet meadows and swamps, which are identified by three general characteristics:

- Hydric Soils soils saturated with water
- Water (hydrology)

   the presence of standing water at least part of the year
- Hydric Plants water tolerant or water dependent species

Common types of wetlands in Kitsap County are: wet-meadow wetlands, stream/forested wetlands, and scrub/shrub wetlands (U.S. Fish and Wildlife Service National Wetlands Inventory, 1980)

The U.S. Fish and Wildlife Service National Wetlands Inventory (1980) and the Washington State Department of Natural Resources water-type maps (2006), indicate there are 16,120 acres of wetlands in Kitsap County. 1,178 of the total wetland acres are within the SMP jurisdiction. All wetlands, regardless of size, are regulated by buffers, setbacks, and clearing and land use restrictions by the Kitsap County Critical Areas Ordinance, Title 19.

# 3 CHARACTERIZATION AREA SUMMARIES

# 3.1 North Puget Sound

The North Puget Sound Characterization Area consists of just over 55 miles of marine shoreline from Foulweather Bluff to Brownsville, including all the watersheds that empty into Puget Sound between those points. Within this Characterization Area are the towns of Hansville, Kingston, Indianola/Miller Bay, Suquamish and Keyport. The City of Poulsbo is not included in this report, except where Drift Cells are shared.

For the marine jurisdiction (200' upland, 1000' intertidal), there are **31 Drift Cells** which are comprised of 168 Nearshore Assessment Units (NAUs). There are 56 known and/or potential public access points within this Characterization Area, which include parks, ports, road ends, right-of-ways and utility corridors.

For the freshwater jurisdictions, the North Puget Sound Characterization area has **three Freshwater Shoreline Jurisdictions**:

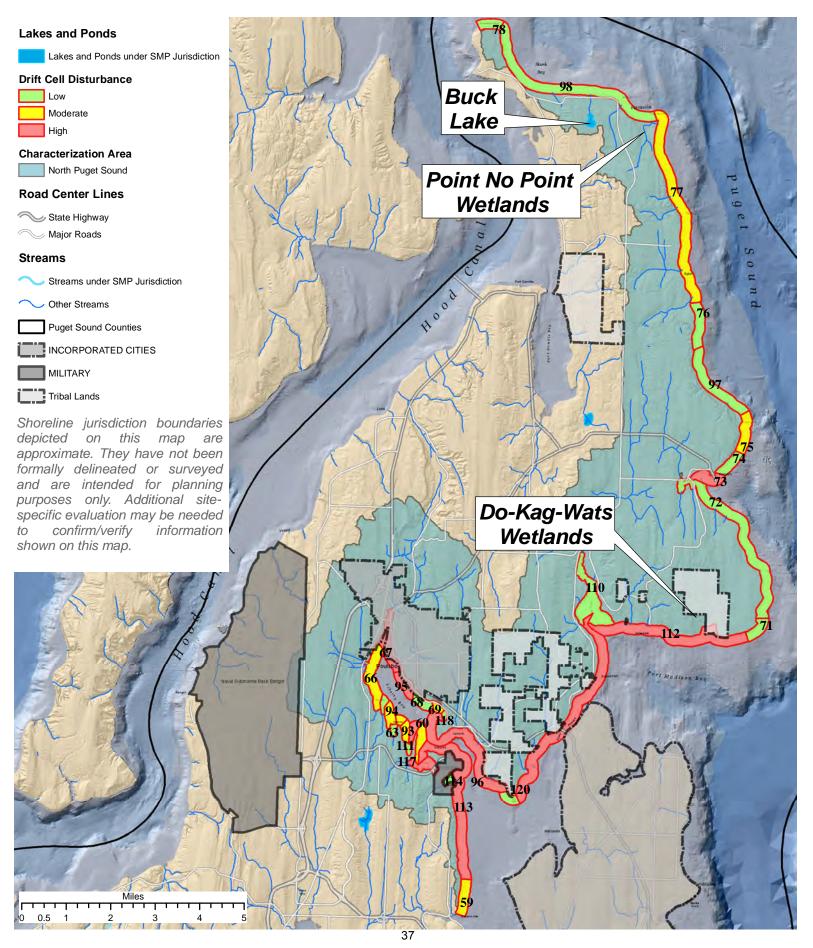
- Buck Lake
- Point No Point (marine associated floodplain)
- Do-kag-wats (marine associated floodplain)

The maps below show the drift cells along the marine shoreline and watershed drainage units in the North Puget Sound Characterization area, respectively. The color-coding of the drift cells represents the degree of disturbance, ranging from highly disturbed in red to less-disturbed in green. The map depicting the drainage units also shows the minimum required shoreline jurisdiction in green.



# Shoreline Master Program - North Puget Sound Marine and Freshwater Shoreline Jurisdiction



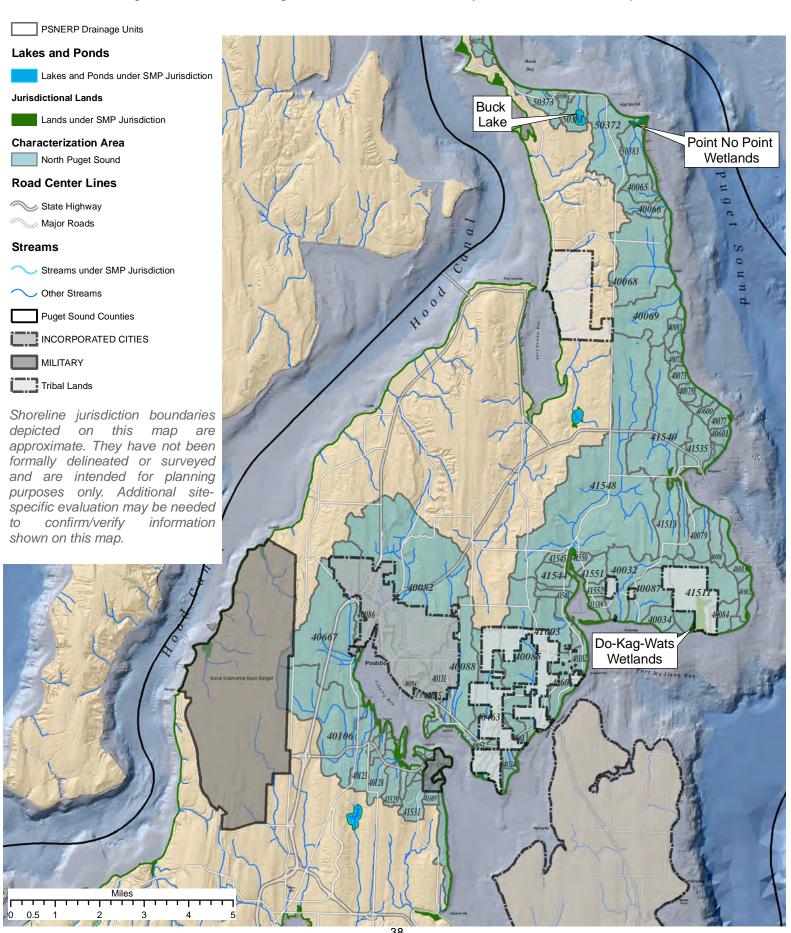




# Shoreline Master Program - North Puget Sound Drainage Units



Drainage Units from the Puget Sound Nearshore Ecosystem Restoration Project, 2009



#### 3.1.1 Marine Shoreline

North Puget Sound Drift Cell 78 (Foulweather Bluff)

**Drift Cell Disturbance Score:** Low (1)

Length (miles): 0.48 % Armored: 32.6

**Geomorphic Type:** Open Shore (Sediment Source Beach)

Fluvial Influences (PSNERP #s): 50375

Terrestrial Veg: Closed Canopy-58.28%, Non-forest-18.22%, Other Natural Veg-23.50%

Marine Veg: Kelp (patchy)
Overhanging Veg: 50-75%
Public Access: None
Current Population Est: 15

Future Build-out Population Est: 38

% of Total Parcels in Drift Cell Vacant/Underutilized: 57%

Priority Species/Habitat: Bald Eagle; Cliffs/Bluffs; Subtidal Hardshell; Geoduck; Seal and Sea

Lion Haulout

Historic Marsh (ft. sq.)/Channel Loss (ft.): 0.0 / 0.00

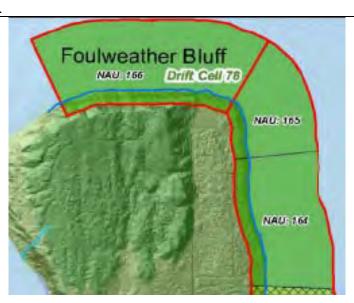
Shoreform Change: 0

Critical Areas: Cat.2 CARA; Mod/High Geohazard

Land Use: Rural Residential

Known Cultural and Historic Resources: Landform referent to Foulweather Bluff as a

mythological place.



North	Puget Sound	Drift Cell 78 (F	oulweather Bluf	f)	
NAU	Dominant	DP	Controlling	CF	Prioritization
#	Process (DP)	Stressors	Factors (CF)	Stressors	Recommendations
166	Sediment	Pilings	Move Energy	Pilings	Protect & Conserve
100	Source/Transport	Armoring	Wave Energy	Armoring	& Restore

North Puget Sound Drift Cell 98 (Hansville)

**Drift Cell Disturbance Score:** Low (1)

Length (miles): 4.44 % Armored: 18.1

**Geomorphic Type:** Open Shore (Sediment Source/Barrier Beach)

Fluvial Influences (PSNERP #s): 50375, 50377, 50374, 50378, 50379, 50373, 50380, 50382,

50381, 50372

Terrestrial Veg: Closed Canopy-29.08%, Non-forest-64.75%, Other Natural Veg-6.18%

Marine Veg: Kelp, Eelgrass Overhanging Veg: 0-25%

Public Access: 3 Undeveloped ROWs; 1 Park; 1 Local Access boat launch

**Current Population Est: 693** 

Future Build-out Population Est: 935

% of Total Parcels in Drift Cell Vacant/Underutilized: 22% Residential; 2% Commercial Priority Species/Habitat: Bald Eagle; Geoduck; Hardshell Clam; Great Blue Heron

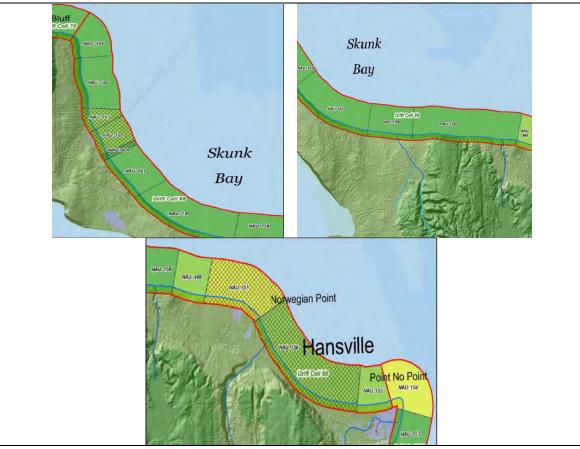
Historic Marsh (ft. sq.)/Channel Loss (ft.): 0.00 / 0.00

Shoreform Change: 0

Critical Areas: Cat. 1 CARA; Mod/High Geohazard; Frequently Flooded Areas; Wetlands

Land Use: Rural Residential, Rural Commercial, Public Facility

**Known Cultural and Historic Resources:** Historical Debris; Habitat referent to cranberry marsh west of Point No Point and referent to a village site and fishing marine mammal hunting site at Point No Point.



North	North Puget Sound Drift Cell 98 (Hansville)							
NAU #	Dominant Process (DP)	DP Stressors	Controlling Factors (CF)	CF Stressors	Prioritization Recommendations			
165	Sediment Source/Transport		Frequency of Disturbance		Protect & Conserve & Restore			
164	Sediment Source/Transport	Boat Launches	Frequency of Disturbance		Protect & Conserve & Restore			
163	Wave Deposition (Open Shore)	Armoring Pilings Groins	Wave Energy (Open Shore)	Armoring Pilings	Conserve & Restore & Restore Site Process			
162	Wave Deposition (Open Shore)	Armoring	Substrate	Navigation Channel	Conserve & Restore & Restore Site Process			
499	Sediment Source/Transport	Armoring	Wave Energy (Open Shore)	Armoring	Protect & Conserve & Restore & Restore Site Process			
161	Sediment Source/Transport	Armoring Boat Launches	Frequency of Disturbance		Protect & Conserve & Restore			
160	Sediment Source/Transport	Boat Launches Armoring	Substrate/FOD	Overhanging Structures	Protect & Conserve & Restore			
159	Sediment Source/Transport	Armoring	Substrate		Protect & Conserve & Restore			
158	Sediment Source/Transport	Armoring Boat Launches	Substrate		Protect & Conserve & Restore			
498	Sediment Source/Transport		Substrate		Conserve & Restore			
157	Sediment Source/Transport	Armoring Boat Launches	Frequency of Disturbance	Pilings Overhanging Structures	Restore & Restore Site Process			
156	Wave Deposition (Open Shore)	Pilings Groins Armoring	Substrate		Conserve & Restore & Restore Site Process			
155	Wave Deposition (Open Shore)	Armoring	Substrate	Navigation Channel	Conserve & Restore			

North Puget Sound Drift Cell 77 (Point No Point - Eglon)

**Drift Cell Disturbance Score:** Medium (2)

Length (miles): 4.66 % Armored: 10.7

Geomorphic Type: Open Shore/Embayment

Fluvial Influences (PSNERP #s): 50372, 50383, 40064, 40065, 40011, 40066, 40067, 40068,

40069

Terrestrial Veg: Closed Canopy-64.78%, Non-forest-17.38%, Other Natural Veg-17.84%

Marine Veg: Eelgrass (continuous); Kelp (patchy)

Overhanging Veg: 50-75%

Public Access: 1 Park, 2 Undeveloped County Property, 1 Marina (Eglon), 1 Undeveloped ROW

**Current Population Est: 193** 

**Future Build-out Population Est: 337** 

% of Total Parcels in Drift Cell Vacant/Underutilized: 39%

Priority Species/Habitat: Bald Eagle; Surf Smelt/Sand Lance Spawning; Mountain Quail;

Wetlands; Geoduck; Hardshell Clam; Dungeness Crab; Osprey; Coho

Historic Marsh (sq.ft)/Channel Loss (ft.): 0.00 / 0.00

Shoreform Change: 0

**Critical Areas:** Cat. 1 & 2 CARA; Frequently Flooded Area; Wetlands; High Geohazard **Land Use:** Rural Residential; Public Facility; Rural Wooded; 305(b) Waters of Concern;

Prohibited Shellfish Harvest Areas NAUs 151 and 153

**Known Cultural and Historic Resources:** Referent to a village site and a fishing and hunting site at Point No Point, a water referent to a creek south of Point No Point, and a landform referent

to Pilot Point.; Point No Point Light Station (WA and Natl. Registry)









North F	North Puget Sound Drift Cell 77 (Point No Point - Eglon)							
NAU#	Dominant Process (DP)	DP Stressors	Controlling Factors (CF)	CF Stressors	Prioritization Recommendations			
147	Sediment Source/Transport	Armoring	Wave Energy (Open)	Armoring	Protect & Conserve			
148	Fluvial Dep./ Wave Dep.	Armoring	Frequency of Dist.	Armoring	Protect & Conserve			
149	Sediment Source/Transport	Armoring	Substrate		Protect & Conserve			
150	Sediment Source/Transport	Armoring	Substrate		Protect & Conserve			
151	Wave Erosion	Armoring Groins	Wave Energy (Open)	Pilings Armoring	Conserve & Restore & Restore Site Processes			
152	Sediment Source/Transport		Frequency of Dist.	Pilings	Protect & Conserve & Restore			
153	Wave Deposition		Frequency of Dist.		Protect & Conserve & Restore			
154	Wave Deposition	Armoring	Substrate	Navigation Channel	Restore			
496	Fluvial/Wave Deposition		Substrate		Protect & Conserve & Restore & Restore Site Processes			
497	Sediment Source/Transport	Armoring	Wave Energy	Armoring	Protect & Conserve &Restore			

North Puget Sound Drift Cell 76 (South Eglon)

**Drift Cell Disturbance Score:** Low (1)

Length (miles): 1.14 **% Armored:** 3.0

**Geomorphic Type:** Open Shore (Sediment Source Beach) Fluvial Influences (PSNERP #s): 40070, 40002, 40071

Terrestrial Veg: Closed Canopy-79.13%, Non-forest-18.71%, Other Natural Veg-2.16%

Marine Veg: Eelgrass (continuous) **Overhanging Veg:** 75-100% Public Access: 1 Undeveloped ROW

**Current Population Est: 63** 

**Future Build-out Population Est: 93** 

% of Total Parcels in Drift Cell Vacant/Underutilized: 32%

Priority Species/Habitat: Geoduck: Bald Eagle Historic Marsh (sq.ft)/Channel Loss (ft.): 0.0 / 0.0

Shoreform Change: 0

Critical Areas: Moderate Geohazard area; Cat. 1&2 CARA

Land Use: Rural Residential

Known Cultural and Historic Resources: A water referent to a small creek and a referent to a

campsite for fishing and hunting near Eglon.



North Puget Sound Drift Cell 76 (South Eglon)								
NAU#	Dominant Process (DP)	DP Stressors	Controlling Factors (CF)	CF Stressors	Prioritization Recommendations			
146	Sediment Source/Transport	Armoring	Substrate		Protect & Conserve & Restore			
145	Sediment Source/Transport		Water Quality		Protect & Conserve & Restore			

North Puget Sound Drift Cell 97 (Sandy Beach Lane)

**Drift Cell Disturbance Score:** Low (1)

Length (miles): 1.96 % Armored: 20.6

Geomorphic Type: Open Shore (Sediment Source/Barrier Beach)

Fluvial Influences (PSNERP #s): 40072, 40073, 40075, 40074, 40076, 40600, 40077 Terrestrial Veg: Closed Canopy-66.97%, Non-forest-22.32%, Other Natural Veg-10.71%

Marine Veg: Eelgrass (continuous)

Overhanging Veg: 0-25% Public Access: None Current Population Est: 103

Future Build-out Population Est: 203

% of Total Parcels in Drift Cell Vacant/Underutilized: 45%

Priority Species/Habitat: Geoduck; Bald Eagle; Surf Smelt/Sand Lance Spawning; Wetlands

Historic Marsh (sq.ft.)/Channel Loss (ft.): 0.0 / 0.17

Shoreform Change: 0

Critical Areas: Cat.1 CARA; Frequently Flooded area; High Geohazard area

Land Use: Rural Residential

Known Cultural and Historic Resources: A referent to a multiseason campsite at Apple Cove

point for fishing and hunting.





North F	North Puget Sound Drift Cell 97 (Sandy Beach Lane)								
NAU#	Dominant Process (DP)	DP Stressors	Controlling Factors (CF)	CF Stressors	Prioritization Recommendations				
144	Sediment Source/Transport	Armoring	Substrate		Protect & Conserve & Restore				
143	Sediment Source/Transport	Armoring	Substrate		Conserve & Restore				
142	Wave Deposition	Armoring	Substrate		Protect & Conserve & Restore				

North Puget Sound Drift Cell 75 (Applecove Point)

Drift Cell Disturbance Score: Medium (2)

Length (miles): 0.9 % Armored: 98.4

Geomorphic Type: Open Shore (Barrier/Sediment Source Beach)

Fluvial Influences (PSNERP #s): 40077, 40601

Terrestrial Veg: Closed Canopy-34.16%, Non-forest-43.63%, Other Natural Veg-22.21%

Marine Veg: Eelgrass, Kelp Overhanging Veg: 25-50%

Public Access: 1 Undeveloped ROW

**Current Population Est: 93** 

Future Build-out Population Est: 100

% of Total Parcels in Drift Cell Vacant/Underutilized: 9%

Priority Species/Habitat: Geoduck; Dungeness Crab; Wetland; Bald Eagle

Historic Marsh (sq.ft)/Channel Loss (ft.): 0.0 / 0.0

Shoreform Change: 0

Critical Areas: Cat. 1&2 CARA; Frequently Flooded Area; High Geohazard

Land Use: Rural Residential

Known Cultural and Historic Resources: A referent to a multiseason campsite at Apple Cove

point for fishing and hunting.



North F	North Puget Sound Drift Cell 75 (Applecove Point)								
NAU#	Dominant Process (DP)	DP Stressors	Controlling Factors (CF)	CF Stressors	Prioritization Recommendations				
141	Wave Deposition	Pilings Armoring	Substrate		Protect & Conserve & Restore				
140	Wave Deposition	Armoring	Water Quality		Protect & Conserve &Restore				
139	Sediment Source/Transport	Armoring	Wave Energy (Open)	Armoring	Conserve & Restore & Restore Site Processes				

North Puget Sound Drift Cell 74 (South Applecove Point)

**Drift Cell Disturbance Score:** Low (1)

Length (miles): 0.68 % Armored: 39.1

Geomorphic Type: Open Shore (Sediment Source Beach)

Fluvial Influences (PSNERP #s): 40078, 40023

Terrestrial Veg: Closed Canopy-22%, Non-forest-32%, Other Natural Veg-15%

Marine Veg: Eelgrass, Kelp (patchy)

Overhanging Veg: 0-25%

Public Access: 1 Marina (Port of Kingston), 2 ROWs

**Current Population Est: 65** 

**Future Build-out Population Est: 113** 

% of Total Parcels in Drift Cell Vacant/Underutilized: 49% Residential, 16% Commercial

Priority Species/Habitat: Geoduck; Dungeness Crab; Bald Eagle; Mountain Quail

Historic Marsh (sq.ft.)/Channel Loss (ft.): 0.0 / 0.0

**Shoreform Change:** 0

Critical Areas: Cat.2 CARA; High Geohazard

Land Use: Rural Residential, Urban Low-Density Residential, Urban Medium/High-Density

Residential, Urban Low-Intensity Commercial Mixed Use

Known Cultural and Historic Resources: None/Unknown



North Puget Sound Drift Cell 74 (South Applecove Point)					
NAU#	Dominant Process (DP)	DP Stressors	Controlling Factors (CF)	CF Stressors	Prioritization Recommendations
138	Sediment Source/Transport	Armoring	Substrate	Navigation Channel	Restore

North Puget Sound Drift Cell 73 (Kingston)

**Drift Cell Disturbance Score:** High (3)

**Length (miles):** 0.82 **% Armored:** 111% \*\*

**Geomorphic Type:** Embayment

Fluvial Influences (PSNERP #s): 40023, 41535, 41537

Terrestrial Veg: Closed Canopy-11.42%, Non-forest-88.58%, Other Natural Veg-0%;

Noxious-Knotweed

Marine Veg: Kelp (patchy), Eelgrass (patchy)

Overhanging Veg: 0-25%

Public Access: 1 Marina (Port of Kingston and Ferry Terminal)

**Current Population Est: 80** 

**Future Build-out Population Est: 120** 

% of Total Parcels in Drift Cell Vacant/Underutilized: 18% Residential, 2% Commercial Priority Species/Habitat: Bald Eagle; Dungeness Crab; Mountain Quail; Glaucous Winged Gull;

Seabird Breeding Colony

Historic Marsh (sq.ft.)/Channel Loss (ft.): 103,709 / 29 Shoreform Change: -5545 (Bluff-backed Beach)

Critical Areas: Cat. 1 and 2 CARA; Frequently Flooded Area

**Land Use:** Urban Low-Intensity Commercial/Mixed Use; Urban Low-Density Residential; Public Facility; Port of Kingston; Leaking Underground Storage Tank; KPUD-North Peninsula; 305(b)

Waters of Concern

**Known Cultural and Historic Resources:** Referent to a camp site at Kingston; Mosquito Fleet Trail site; Kingston Hotel (WA Register)

\*\*Greater than 100% because of armored piers creating more "shoreline" than the natural feature



North F	North Puget Sound Drift Cell 73 (Kingston)									
NAU#	Dominant	DP	Controlling	CF	Prioritization					
NAU#	Process (DP)	Stressors	Factors (CF)	Stressors	Recommendations					
				Heavily						
				Modified	Enhance & Create					
137	Urban Modified	*	Wave Energy	Area	& Restore Site					
				Navigation	Processes					
				Channel						
136	Urban Modified	*	Slope	Heavily	Enhance & Create					

North F	North Puget Sound Drift Cell 73 (Kingston)								
NAU#	Dominant	DP	Controlling	CF	Prioritization				
NAU #	Process (DP)	Stressors	Factors (CF)	Stressors	Recommendations				
				Modified	& Restore Site				
				Area	Processes				
				Marinas					
135	Fluvial Deposition	Armoring Pilings Marinas Groins	Frequency of Disturbance	Pilings Marinas Overhang. Structures Heavily Modified Area	Enhance & Create & Restore Site Processes				
134	Fluvial Deposition	Armoring Pilings	Substrate		Enhance & Create & Restore Site Processes				

North Puget Sound Drift Cell 72 (Carpenter- Jefferson Point)

**Drift Cell Disturbance Score:** Low (1)

Length (miles): 5.53 % Armored: 39.4

Geomorphic Type: Open Shore / Embayment ( Sediment Source/Barrier Beach/Delta/Drowned

Channel Lagoon)

Fluvial Influences (PSNERP #s): 41513, 41540, 41604, 40021, 40079, 40080, 40083, 40602 Terrestrial Veg: Closed Canopy-34.84%, Non-forest-46.43%, Other Natural Veg-18.73%

Marine Veg: Eelgrass, Kelp (patchy), Salt Marsh

Overhanging Veg: 25-50%

Public Access: 1 Park; 1 Undeveloped County Parcel; 3 Undeveloped beach access ROWs; 4

Undeveloped view access ROWs **Current Population Est:** 533

**Future Build-out Population Est: 818** 

% of Total Parcels in Drift Cell Vacant/Underutilized: 19%

**Priority Species/Habitat:** Geoduck; Bald Eagle; Hardshell Clam; Subtidal Hardshell Clam; Dungeness Crab; Coho; Chum; Surf Smelt/Sand Lance Spawn; Glaucous Winged Gull; Wetlands

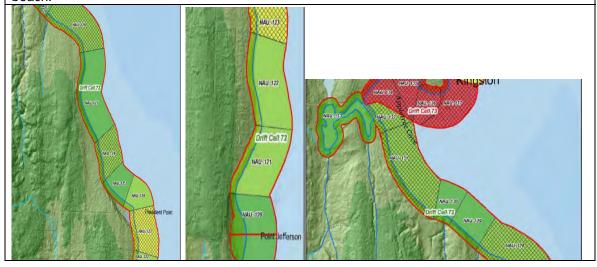
Historic Marsh (sq.ft.)/Channel Loss (ft.): 0.00 / 0.00

Shoreform Change: 0

Critical Areas: Cat. 1&2 CARA; Mod/High Geohazard; Frequently Flooded Areas; Wetlands

Land Use: Urban Low-Density Residential, Public Facility, Rural Residential

**Known Cultural and Historic Resources:** Artifacts; Historic Debris; Referent to campsites at Kingston and a point south of Kingston and a trail from Old Man House on the bluff above the beach.



North	North Puget Sound Drift Cell 72 (Carpenter- President Point)							
NAU	Dominant	DP	Controlling	CF	Prioritization			
#	Process (DP)	Stressors	Factors (CF)	Stressors	Recommendations			
133	Tidal Erosion/Wave Dep.	Armoring	Frequency of Disturbance		Protect & Conserve & Restore (Carpenter Estuary Enhancement)			
132	Wave Deposition	Pilings Armoring	Frequency of Disturbance	Pilings Overhang. Structure	Conserve & Restore & Restore Site Processes			
131	Sediment Source/Transport	Pilings Armoring	Frequency of Disturbance	Pilings Overhang.	Conserve & Restore			

North	North Puget Sound Drift Cell 72 (Carpenter- President Point)							
NAU	Dominant	DP	Controlling	CF	Prioritization			
#	Process (DP)	Stressors	Factors (CF)	Stressors	Recommendations			
		Boat Launches		Structure	Site Processes			
130	Fluvial Deposition	Armoring	Substrate		Protect & Conserve & Restore			
129	Sediment Source/Transport	Pilings Armoring	Wave Energy	Pilings Armoring	Protect & Conserve & Restore			
128	Sediment Source/Transport	Pilings Armoring Boat Launches	Wave Energy	Pilings Armoring	Conserve & Restore & Restore Site Processes			
127	Sediment Source/Transport	Pilings Armoring	Frequency of Disturbance	Pilings	Protect & Conserve & Restore			
126	Sediment Source/Transport	Pilings Groins Armoring	Substrate		Conserve & Restore & Restore Site Processes			
125	Wave Deposition	Pilings Armoring	Frequency of Disturbance	Pilings				
124	Wave Deposition	Pilings Armoring	Substrate	Navigation Channel	Protect & Conserve & Restore			
123	Wave Deposition	Pilings Armoring	Substrate	Navigation Channel	Restore & Restore Site Processes			
122	Wave Deposition	Pilings Armoring	Substrate	Navigation Channel	Conserve & Restore			
121	Sediment Source/Transport	Armoring	Substrate/Freq. of Dist.		Conserve & Restore			
120	Wave Deposition		Water Quality		Protect & Conserve & Restore			

North Puget Sound Drift Cell 71 (Point Jefferson)

**Drift Cell Disturbance Score:** Low (1)

Length (miles): 0.66 % Armored: 15.4

Geomorphic Type: Open Shore (Sediment Source Beach)

Fluvial Influences (PSNERP #s): 40602, 40090

Terrestrial Veg: Closed Canopy-16.13%, Non-forest-46.15%, Other Natural Veg-37.72%

**Marine Veg:** Eelgrass (patchy), Kelp (patchy)

Overhanging Veg: 0-25%

Public Access: 2 Undeveloped view access

**Current Population Est: 43** 

Future Build-out Population Est: 58

% of Total Parcels in Drift Cell Vacant/Underutilized: 25%

**Priority Species/Habitat:** Geoduck; Bald Eagle **Historic Marsh (sq.ft.)/Channel Loss (ft.):** 0 / 0

Shoreform Change: 0

Critical Areas: Cat.2 CARA, Mod/High Geohazard, Frequently Flooded Areas, Wetlands

Land Use: Rural Residential

**Known Cultural and Historic Resources:** Referents to campsites at President Point, the promontory south of President Point, and Jefferson Head. An archaeological shell midden site is

recorded south of Kingston.



North	North Puget Sound Drift Cell 71 (Point Jefferson)									
NAU #	Dominant Process (DP)	DP Stressors	Controlling Factors (CF)	CF Stressors	Prioritization Recommendations					
119	Sediment Source/Transport	Armoring	Light	Overhanging Structures Piers/Docks/Floats	Protect & Conserve & Restore					
118	Sediment Source/Transport	Armoring Boat Launch	Wave Energy	Armoring	Protect & Conserve & Restore					
117	Sediment Source/Transport	Pilings Armoring	Light	Piers/Docks/Floats	Conserve & Restore & Restore Site Processes					

North Puget Sound Drift Cell 112 (Indianola)

**Drift Cell Disturbance Score**: High (3)

Length (miles): 4.13 % Armored: 26.7

Geomorphic Type: Open Shore / Embayment (Barrier/Sediment Source Beach)
Fluvial Influences (PSNERP #s): 40084, 41511, 40659, 40034, 40087, 40032, 41554
Terrestrial Veg: Closed Canopy-19.77%, Non-forest-37.77%, Other Natural Veg-42.47%

Marine Veg: Eelgrass (patchy), Kelp (patchy)

Overhanging Veg: 0-25%

Public Access: 1 Park, 1 Port dock (Indianola), 3 Undeveloped beach access

**Current Population Est: 435** 

**Future Build-out Population Est: 485** 

% of Total Parcels in Drift Cell Vacant/Underutilized: 10%

Priority Species/Habitat: Chum; Coho; Bald Eagle; Surf Smelt/Sand Lance Spawning; Pacific

Herring Spawning; Geoduck; Hardshell Clam; Dungeness Crab

Historic Marsh (sq.ft.)/Channel Loss (ft.): 0.00 / 0.00

**Shoreform Change:** 0

Critical Areas: Cat. 2 CARA; Mod./High Geohazard; Critical Drainage Area; Wetlands

Land Use: Rural Residential, Tribal; 305(b) Waters of Concern; 303(d)

**Known Cultural and Historic Resources:** Artifacts; Historical Debris; Referents to camp sites at Jefferson Head and Indianola and a place name and clamming and fishing activity referent for the

beach along Indianola; Mosquito Fleet Trail dock- Indianola dock







North F	North Puget Sound Drift Cell 112 (Indianola)									
NAU#	Dominant Process (DP)	DP Stressors	Controlling Factors (CF)	CF Stressors	Prioritization Recommendations					
116	Sediment Source/Transport		Water Quality		Enhance					
115	Wave Deposition		Water Quality		Enhance					
515	Wave/Tidal Erosion / Fluvial	N/A	N/A	N/A	Enhance					

North F	North Puget Sound Drift Cell 112 (Indianola)							
NAU#	Dominant Process (DP)	DP Stressors	Controlling Factors (CF)	CF Stressors	Prioritization Recommendations			
	Deposition							
114	Wave Deposition		Frequency of Disturbance		Enhance			
113	Sediment Source/Transport	Armoring	Wave Energy	Armoring	Enhance			
112	Sediment Source/Transport	Pilings Groins Armoring Marinas	Frequency of Disturbance	Pilings Overhang. Structures Marinas	Enhance & Create & Restore Site Processes			
495	Fluvial/Wave Deposition	Groins Armoring	Water Quality	Water Quality	Enhance & Create & Restore Site Processes			
111	Wave Deposition	Armoring	Frequency of Disturbance		Enhance & Create & Restore Site Processes			
110	Wave Deposition	Armoring	Substrate		Enhance			
109	Wave Deposition	Armoring	Water Quality		Enhance			

North Puget Sound Drift Cell 110 (Miller Bay)

**Drift Cell Disturbance Score:** Low (1)

Length (miles): 4.96 % Armored: 36.5

**Geomorphic Type:** Embayment (Drowned Channel Lagoon)

Fluvial Influences (PSNERP #s): 41603 (Cowling); 41542; 41545; 41548 (Grovers); 41551;

41552; 41509

Terrestrial Veg: Closed Canopy-36.40%, Non-forest-57.32%, Other Natural Veg-6.27%

Overhanging Veg: 25-50%

Marine Veg: Eelgrass (patchy), Kelp (Patchy), Salt Marsh (patchy)

Public Access: 1 Undeveloped beach access

**Current Population Est: 448** 

**Future Build-out Population Est: 563** 

% of Total Parcels in Drift Cell Vacant/Underutilized: 21%

**Priority Species/Habitat:** Chinook, Chum, Coho, Steelhead, Bald Eagle, Surf Smelt/Sand Lance Spawning, Pacific Herring Spawning, Hardshell Clam, Great Blue Heron, Purple Martin,

Osprey, Lagoons

Historic Marsh (sq.ft.) (/Channel Loss (ft.): 0.0 / 2764

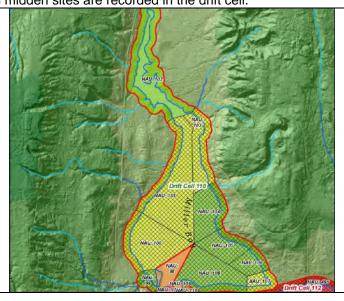
**Shoreform Change:** -760 (Barrier Estuary)

Critical Areas: Cat. 2 CARA; Mod. Geohazard; Frequently Flooded Areas; Critical Drainage

Areas, Wetlands

Land Use: Rural Residential; Rural Protection; Public Facility; 305(b) and 303(d)

**Known Cultural and Historic Resources:** Artifacts; Place name and landform referents to Miller Bay, sand spits, and shorelines and activity referents to campsites, fishing, and clamming. Two archaeological shell midden sites are recorded in the drift cell.



North Puget Sound Drift Cell 110 (Miller Bay)								
NAU	Dominant	DP	Controlling	CF	Prioritization			
#	Process (DP)	Stressors	Factors (CF)	Stressors	Recommendations			
108	Tidal Erosion / Wave Dep.	Pilings Armoring Floats	Wave Energy		Conserve & Restore & Restore Site Processes			
107	Tidal Erosion / Wave Dep.	Pilings Armoring Floats	Frequency of Disturbance	Pilings Floats & Docks	Restore & Restore Site Processes			
106	Tidal Erosion /	Pilings	Frequency of	Pilings	Conserve &			

North I	Puget Sound D	rift Cell 110 (N	Miller Bay)	North Puget Sound Drift Cell 110 (Miller Bay)							
NAU	Dominant	DP	Controlling	CF	Prioritization						
#	Process (DP)	Stressors	Factors (CF)	Stressors	Recommendations						
	Wave Dep.	Armoring	Disturbance	Floats &	Restore & Restore						
	•	Floats		Docks	Site Processes						
105	Tidal Erosion / Wave Dep.	Pilings Armoring Floats	Light	Floats & Docks Overhang. Structures	Conserve & Restore & Restore Site Processes						
104	Tidal Erosion / Wave Dep.	Pilings Armoring Floats	Light	Floats & Docks Overhang. Structures	Conserve & Restore & Restore Site Processes						
103	Tidal Erosion / Wave Dep.	Pilings Armoring Groins Floats	Light	Floats & Docks Overhang. Structures	Restore & Restore Site Processes						
102	Tidal Erosion / Wave Dep.	Pilings Armoring Floats	Light	Floats & Docks Overhang. Structures	Conserve & Restore						
101	Tidal Erosion / Wave Dep.	Pilings Armoring Groins Floats	Light/Substrate	Floats & Docks Overhang. Structures	Restore & Restore Site Processes						
100	Tidal Erosion / Wave Dep.	Pilings Armoring Marinas Groins Floats	Light	Floats & Docks Marinas Overhang. Structures	Restore & Restore Site Processes						
99	Tidal Erosion / Wave Dep.	Pilings Armoring	Light	Floats & Docks Overhang. Structures	Conserve & Restore & Restore Site Processes						

North Puget Sound Drift Cell 120 (Suquamish)

**Drift Cell Disturbance Score:** High (3)

**Length (miles):** 5.62 **% Armored:** 58.6

Geomorphic Type: Open Shore /Embayment (Sediment Source Beach/ Barrier Beach/Beach

Seep/Depositional Beach/Tidal Delta Lagoon/Drowned Channel/Delta)

Fluvial Influences (PSNERP #s): 41541, 40102, 40606, 40085, 40061, 40124, 40057 Terrestrial Veg: Closed Canopy-29.60%, Non-forest-61.67%, Other Natural Veg-8.74%

Marine Veg: Eelgrass (patchy), Kelp (patchy)

Overhanging Veg: 25-50%

Public Access: 1 boat ramp; 6 Undeveloped beach access

**Current Population Est: 580** 

**Future Build-out Population Est: 725** 

% of Total Parcels in Drift Cell Vacant/Underutilized: 21%

**Priority Species/Habitat:** Area of Ecological Significance; Chum; Coho; Bald Eagle; Surf Smelt/Sand Lance Spawning; Pacific Herring Spawning; Surf Scoter; Hardshell Clam; Geoduck; Dungeness Crab; Subtidal Hardshell Clam; Great Blue Heron; Osprey; Estuarine Zone **Historic** 

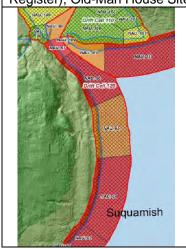
Marsh (sq.ft.)/Channel Loss (ft.): 0.00 / 0.00

Shoreform Change: 0

Critical Areas: Cat.1 CARA; Mod/High Geohazard; Critical Drainage Area; Wetlands

Land Use: Rural Residential, LAMIRD, Tribal; 305(b) Waters of Concern

**Known Cultural and Historic Resources:** Artifacts; Historical Debris; Activity referents to campsites on the shoreline, and activity referents to fishing, clamming, and hunting. Four archaeological shell midden sites are recorded in the drift cell; Agate Pass Bridge (WA and Natl. Register), Old-Man House Site (WA and Natl. Register); Mosquito Fleet Trail







North	North Puget Sound Drift Cell 120 (Suquamish)								
NAU	Dominant	DP	Controlling	CF Stressors	Prioritization				
#	Process (DP)	Stressors	Factors (CF)	CI Stressors	Recommendations				
98	Wave Deposition		Water Quality		Enhance				
97	Sediment Source/Transport	Pilings Armoring	Frequency of Disturbance	Pilings Overhang. Structure	Enhance & Create				
96	Fluvial Dep./ Wave Erosion	Pilings Groins Armoring	Substrate		Enhance & Create & Restore Site Processes				
95	Sediment Source/Transport	Pilings Armoring	Wave Energy	Pilings Armoring	Enhance & Restore Site Processes				
94	Sediment	Pilings	Substrate		Enhance & Create &				

North	n Puget Sound	Drift Cell 12	0 (Suquamish)		
NAU	Dominant	DP	Controlling	CF Stressors	Prioritization
#	Process (DP)	Stressors	Factors (CF)		Recommendations
	Source/Transport	Armoring Boat Launches			Restore Site Processes
93	Sediment Source/Transport	Pilings Armoring Boat Launches	Frequency of Disturbance	Pilings	Enhance & Create & Restore Site Processes
92	Wave Deposition	Pilings Armoring	Substrate	Navigation Channel	Enhance & Create & Restore Site Processes
91	Fluvial Dep./Wave Erosion	Pilings Armoring	Substrate	Navigation Channel	Enhance & Create & Restore Site Processes
90	Sediment Source/Transport	Pilings Armoring Boat Launches	Substrate	Navigation Channel	Enhance & Create & Restore Site Processes
89	Sediment Source/Transport	Armoring	Wave Energy	Armoring	Enhance
350	Sediment Source/Transport	Armoring	Water Quality		Enhance
349	Wave & Fluvial Dep./Tidal Erosion	Pilings Groins Armoring	Substrate		Enhance & Create & Restore Site Processes
348	Sediment Source/Transport	Pilings Groins Armoring Boat Launches	Substrate		Enhance & Create & Restore Site Processes
347	Sediment Source/Transport	Groins Armoring	Wave Energy	Armoring	Enhance & Restore Site Processes
508	Fluvial Deposition	Armoring	Light	Overhang.Str uctures Docks & Floats	Enhance
346	Sediment Source/Transport	Pilings Armoring	Frequency of Disturbance	Pilings Overhang. Structure	Enhance & Create & Restore Site Processes
345	Tidal Erosion/Wave Deposition	Armoring Floats	Substrate		Enhance
344	Wave Deposition	Pilings Armoring	Wave Energy	Pilings	Enhance & Create & Restore Site Processes
343	Sediment Source/Transport	Armoring	Wave Energy	Armoring	Enhance & Create & Restore Site Processes
342	Wave Deposition	Pilings Groins Armoring	Wave Energy	Pilings Armoring	Enhance & Create & Restore Site Processes
341	Sediment Source/Transport	Groins Armoring	Wave Energy	Armoring	Enhance & Create & Restore Site

North	North Puget Sound Drift Cell 120 (Suquamish)					
NAU	Dominant	DP	Controlling	CF Stressors	Prioritization	
#	Process (DP)	Stressors	Factors (CF)	CF Silessors	Recommendations	
		Boat Launches			Processes	
340	Sediment Source/Transport	Pilings Groins Armoring Boat Launches	Substrate/Wave Energy	Armoring	Enhance & Create & Restore Site Processes	
339	Wave Deposition	Pilings Armoring	Frequency of Disturbance	Pilings	Enhance & Create & Restore Site Processes	

North Puget Sound Drift Cell 70 (Point Bolin)

**Drift Cell Disturbance Score:** Low (1)

Length (miles): 0.29 % Armored: 24.4

Geomorphic Type: Open Shore (Sediment Source Beach)

Fluvial Influences (PSNERP #s): 40129, 40099

Terrestrial Veg: Closed Canopy-56.99%, Non-forest-21.19%, Other Natural Veg-21.83%

Marine Veg: Kelp (patchy)
Overhanging Veg: 50-75%

Public Access: None Current Population Est: 10

**Future Build-out Population Est: 18** 

% of Total Parcels in Drift Cell Vacant/Underutilized: 43%

Priority Species/Habitat: Area of Ecological Significance; Surf Smelt/Sand Lance Spawning;

Pacific Herring Spawning; Surf Scoter; Subtidal Hardshell Clam

Historic Marsh (sq.ft.)/Channel Loss (ft.): 0.0 / 0.0

Shoreform Change: 0

Critical Areas: Cat.2 CARA; Mod. Geohazard

Land Use: Rural Residential, Tribal

**Known Cultural and Historic Resources:** Artifacts; Activity referents to Old Man House village, Sandy Hook Village, and campsites on the shoreline, and activity referents to fishing, clamming, and hunting. The drift cell has seven archaeological shell middens and two petroglyph rocks. One of the sites is Old Man House, which is listed on the National Register of Historic Places.



North F	North Puget Sound Drift Cell 70 (Point Bolin)								
NAU#	Dominant Process (DP)	DP Stressors	Controlling Factors (CF)	CF Stressors	Prioritization Recommendations				
338	Sediment Source/Transport	Pilings Armoring	Wave Energy (Open)	Pilings Armoring	Protect & Conserve & Restore & Restore Site Processes				

North Puget Sound Drift Cell 96 (Lemolo)

**Drift Cell Disturbance Score**: High (3)

Length (miles): 3.52 % Armored: 72.8

Geomorphic Type: Open/Embayment; (Sediment Source Beach/Barrier Beach/Delta/Tidal

Delta/Modified

Fluvial Influences (PSNERP #s): 40099, 40058, 40056, 40119, 40053, 40463, 40695, 40088,

40111, 40055, 40609

Terrestrial Veg: Closed Canopy-36.23%, Non-forest-51.14%, Other Natural Veg-12.62%

Marine Veg: Eelgrass (continuous), Kelp (patchy)

Overhanging Veg: 25-50%

Public Access: 7 Undeveloped beach access

**Current Population Est: 330** 

Future Build-out Population Est: 370 (+12%)

% of Total Parcels in Drift Cell Vacant/Underutilized: 11%

Priority Species/Habitat: Chum, Coho, Steelhead, Bald Eagle, Surf Smelt/Sand Lance

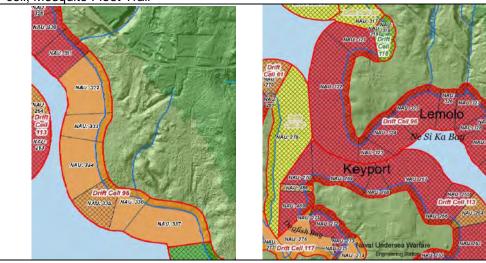
Spawning, Pacific Herring Spawning, Surf Scoter, Subtidal Hardshell Clam, Geoduck, Great Blue

Herron, Estuarine Zone; Area of Ecological Significance **Historic Marsh (sq.ft.)/Channel Loss (ft.):** 20712 / 242

**Shoreform Change:** -865 (Barrier Beach)

**Critical Areas:** Cat.2 CARA; Mod. Geohazard (small); Frequently Flooded Areas; Wetlands **Land Use:** Rural Residential; 305(b) Waters of Concern; 303(d); south end Unclassified, north end Approved Shellfish Harvest Areas

**Known Cultural and Historic Resources:** Artifacts; Historical Debris; Activity referents to a campsite, fishing, and shellfish collecting. Two boulders with petroglyphs are recorded in the drift cell; Mosquito Fleet Trail



North	North Puget Sound Drift Cell 96 (Lemolo)									
NAU	Dominant	DP	Controlling	CF	Prioritization					
#	Process (DP)	Stressors	Factors (CF)	Stressors	Recommendations					
337	Wave Deposition	Armoring Pilings	Wave Energy	Armoring Pilings	Enhance					
336	Wave Deposition	Armoring	Water Quality		Enhance					
335	Sediment Source/Transport	Groins	Wave Energy		Enhance & Restore Site Processes					
334	Wave Deposition	Armoring	Wave Energy	Armoring	Enhance					
333	Wave Deposition		NA		Enhance					
332	Wave Deposition	Armoring	Frequency of	Overhang.	Enhance					

NAU: 3

North Puget Sound Drift Cell 96 (Lemolo)						
NAU	Dominant	DP	Controlling	CF	Prioritization	
#	Process (DP)	Stressors	Factors (CF)	Stressors	Recommendations	
	, ,		Disturbance	Structure		
331	Fluvial Deposition	Groins Armoring	Light	Overhang. Structure Floats & Docks	Enhance & Create & Restore Site Processes	
330	Wave Deposition	Groins Armoring	Light	Overhang. Structure Floats & Docks	Enhance & Create & Restore Site Processes	
329	Wave Deposition	Pilings Armoring	Wave Energy	Heavily Mod. Area Armoring	Enhance & Create & Restore Site Processes	
328	Urban Modified		Wave Energy	Heavily Mod. Area	Enhance & Create & Restore Site Processes	
327	Tidal Erosion/Fluvial Deposition	Pilings Groins Armoring	Light	Floats & Docks	Enhance & Create & Restore Site Processes	
326	Sediment Source Transport	Armoring Boat Launches Pilings Groins	Wave Energy	Armoring Pilings	Enhance & Create & Restore Site Processes	
325	Fluvial Deposition	Pilings Groins Armoring	Substrate		Enhance & Create & Restore Site Processes	
324	Wave Deposition	Pilings Armoring	Substrate/Freq. of Dist.	Pilings	Enhance & Create & Restore Site Processes	
323	Sediment Source/Transport	Pilings Armoring	Substrate		Enhance & Create & Restore Site Processes	
322	Sediment Source/Transport	Pilings Armoring Groins Boat Launch	Wave Energy	Pilings Armoring	Enhance & Create & Restore Site Processes	
321	Sediment Source/Transport	Pilings Armoring Groins Boat Launch	Wave Energy	Pilings Armoring	Enhance & Create & Restore Site Processes	

North Puget Sound Drift Cell 118 (North Lemolo)

**Drift Cell Disturbance Score:** Low (1)

Length (miles): 0.35 % Armored: 65.9

**Geomorphic Type:** Open Shore (Depositional Beach)

Fluvial Influences (PSNERP #s): 40108

Terrestrial Veg: Closed Canopy-16.95%, Non-forest-81.10%, Other Natural Veg-1.95%

Overhanging Veg: 0-25%

Marine Veg: Salt Marsh (patchy)

Public Access: None Current Population Est: 35

Future Build-out Population Est: 40

% of Total Parcels in Drift Cell Vacant/Underutilized: 14%

Priority Species/Habitat: Area of Ecological Significance; Great Blue Heron, Historic Marsh

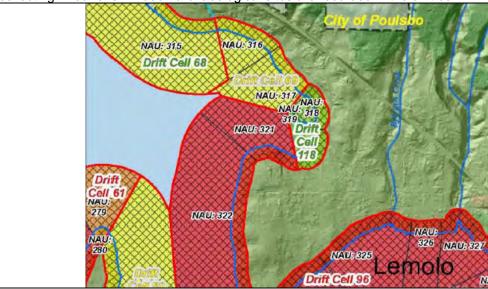
(sq.ft.)/Channel Loss (ft.): 0 / 0

**Shoreform Change:** 0

Critical Areas: Cat.2 CARA; Frequently Flooded Area

Land Use: Rural Residential; 305(b) Waters of Concern; Approved Shellfish Harvest Area Known Cultural and Historic Resources: Activity referents to campsites, fishing, and shellfish

collecting. Four shell midden archaeological sites are recorded in the drift cell.



North F	North Puget Sound Drift Cell 118 (North Lemolo)									
NAU#	Dominant Process (DP)	DP Stressors	Controlling Factors (CF)	CF Stressors	Prioritization Recommendations					
320	Wave Deposition	Armoring	Substrate		Conserve & Restore & Restore Site Processes					
319	Wave Deposition	Armoring	Substrate		Protect & Conserve & Restore					
318	Wave Deposition	Pilings Armoring	Substrate		Conserve & Restore & Restore Site Processes					

North Puget Sound Drift Cell 69 (Lemolo Shore Drive)

**Drift Cell Disturbance Score:** Medium (2)

**Length (miles):** 0.345 **% Armored:** 73.5

**Geomorphic Type:** Open Shore (Sediment Source/Depositional Beach)

Fluvial Influences (PSNERP #s): 40655

Terrestrial Veg: Closed Canopy-13.09%, Non-forest-74.93%, Other Natural Veg-11.98%

Marine Veg: Salt Marsh Fringe (patchy)

Overhanging Veg: 0-25%

Public Access: 1 Undeveloped beach access

**Current Population Est: 38** 

Future Build-out Population Est: 45

% of Total Parcels in Drift Cell Vacant/Underutilized: 18%

Priority Species/Habitat: Area of Ecological Significance; Surf Smelt/Sand Lance Spawning;

Estuarine Zone

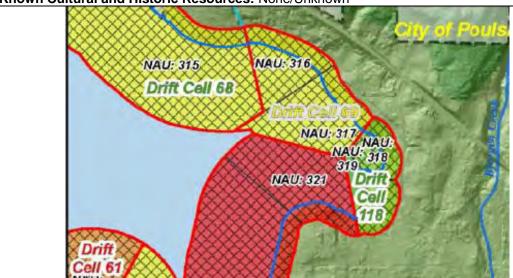
Historic Marsh (sq.ft.) /Channel Loss (ft.): 0.0 / 0.15

**Shoreform Change:** 0

Critical Areas: Cat.2 CARA; Frequently Flooded Area

Land Use: Rural Residential; 305(b) Waters of Concern; Approved Shellfish Harvest Area

Known Cultural and Historic Resources: None/Unknown



North F	North Puget Sound Drift Cell 69 (Lemolo Shore Drive)								
NAU#	Dominant Process (DP)	DP Stressors	Controlling Factors (CF)	CF Stressors	Prioritization Recommendations				
317	Sediment Source/Transport	Armoring Boat Launches	Light	Overhanging Structure Floats & Docks	Restore & Restore Site Processes				
316	Wave Deposition	Pilings Armoring	Frequency of Disturbance	Overhanging Structure	Restore & Restore Site Processes				

North Puget Sound Drift Cell 68 (Poulsbo – Partial City)

**Drift Cell Disturbance Score:** Low (1)

Length (miles): 0.53 % Armored: 78.7

Geomorphic Type: Open Shore (Sediment Source Beach)

Fluvial Influences (PSNERP #s): 40092, 40094

Terrestrial Veg: Closed Canopy-0.32%, Non-forest-99.68%, Other Natural Veg-0%

Marine Veg: None

Overhanging Veg: 0-25%

Public Access: None Current Population Est: 30

**Future Build-out Population Est: 35** 

% of Total Parcels in Drift Cell Vacant/Underutilized: 14%

Priority Species/Habitat: Surf Smelt/Sand Lance Spawning; Subtidal Hardshell Clam; Estuarine

Zone; Area of Ecological Significance

Historic Marsh (sq.ft.)/Channel Loss (ft.): 0.0 / 0.00

**Shoreform Change:** 0

Critical Areas: Area of Ecological Significance

Land Use: Rural Residential; 305(b) Waters of Concern; east end Approved, west end Prohibited

Shellfish Harvest Areas

Cultural Resources: Landform referents to promontories, activity referents to plant collecting,

clamming, and fishing, and a mythological referent to a large boulder.





North Puget Sound Drift Cell 68 (Poulsbo – Partial City)								
NAU#	Dominant Process (DP)	DP Stressors	Controlling Factors (CF)	CF Stressors	Prioritization Recommendations			
315	Wave Deposition	Pilings Armoring	Frequency of Disturbance	Pilings Overhanging Structures	Restore & Restore Site Processes			

North Puget Sound Drift Cell 66 (Liberty Bay – Partial City)

**Drift Cell Disturbance Score:** Medium (2)

Length (miles): 2.21 % Armored: 25.9

Geomorphic Type: Embayment (Open Shore) (Sediment Source Beach/Delta/Tidal

Delta/Drowned Channel)

Fluvial Influences (PSNERP #s): 40086, 40091, 40667, 40106, 40123

Terrestrial Veg: Closed Canopy-18.31%, Non-forest-69.77%, Other Natural Veg-11.92%

Overhanging Veg: 0-25%

Marine Veg: Salt Marsh (patchy)

Public Access: 1 beach access ROW

**Current Population Est: 193** 

Future Build-out Population Est: 225

% of Total Parcels in Drift Cell Vacant/Underutilized: 15%

Priority Species/Habitat: Chum, Coho, Steelhead, Bald Eagle, Surf Smelt/Sand Lance

Spawning, Harbor Seal, Hardshell Clam, Wetlands, Estuarine Zone

Historic Marsh (sq.ft.)/Channel Loss (ft.): 0.0 / 0.00

Shoreform Change: 0

Critical Areas: Cat.2 CARA; Mod. Geohazard; Frequently Flooded Area; Wetland

Land Use: Rural Residential, Poulsbo Urban Transition Area; 305(b) Waters of Concern and

303(d); Unclassified Shellfish Harvest Area

Known Cultural and Historic Resources: Activity referents to campsites, fishing, and collecting

oysters.





North Puget Sound Drift Cell 66 (Liberty Bay – Partial City)						
NAU#	Dominant Process (DP)	DP Stressors	Controlling Factors (CF)	CF Stressors	Prioritization Recommendations	
299	Tidal Erosion/Fluvial Dep.	Armoring Floats & Docks	Substrate		Protect & Conserve & Restore & Restore Site Processes	
298	Fluvial Deposition	Pilings Armoring	Substrate		Conserve & Restore	
297	Sediment Source/Transport	Pilings Armoring	Substrate		Conserve & Restore	
296	Sediment	Pilings	Frequency of	Overhang.	Conserve &	

North Puget Sound Drift Cell 66 (Liberty Bay – Partial City)								
NAU#	Dominant Process (DP)	DP Stressors	Controlling Factors (CF)	CF Stressors	Prioritization Recommendations			
	Source/Transport	Groins Armoring Boat Launches	Disturbance	Structures Pilings	Restore & Restore Site Processes			
295	Tidal Erosion/Fluvial Dep.	Pilings Armoring	Frequency of Disturbance	Pilings	Protect & Conserve & Restore			

North Puget Sound Drift Cell 65 (Scandia)

**Drift Cell Disturbance Score:** Low (1)

Length (miles): 0.41 % Armored: 73

Geomorphic Type: Embayment (Drowned Channel)

Fluvial Influences (PSNERP #s): 40123

Terrestrial Veg: Closed Canopy-12.26%, Non-forest-87.73%, Other Natural Veg-0%

Marine Veg: Salt Marsh (patchy)
Overhanging Veg: 25-50%

Public Access: None Current Population Est: 40

**Future Build-out Population Est: 48** 

% of Total Parcels in Drift Cell Vacant/Underutilized: 16%

Priority Species/Habitat: Area of Ecological Significance; Coho; Chum; Bald Eagle; Surf

Smelt/Sand Lance Spawning; Hardshell Clam; Wetlands; Estuarine Zone

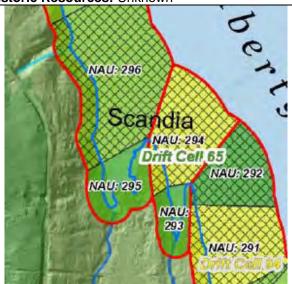
Historic Marsh (sq.ft.)/Channel Loss (ft.): 0.0 / 0.00

Shoreform Change: 0

Critical Areas: Cat.2 CARA; Frequently Flooded Areas

Land Use: Rural Residential; 303(d); Unclassified Shellfish Harvest Area

Known Cultural and Historic Resources: Unknown



North F	North Puget Sound Drift Cell 65 (Scandia)									
NAU#	Dominant Process (DP)	DP Stressors	Controlling Factors (CF)	CF Stressors	Prioritization Recommendations					
294	Wave Deposition	Pilings Armoring	Frequency of Disturbance	Pilings Overhanging Structures	Restore & Restore Site Processes					
293	Tidal Erosion/Fluvial Dep.	Armoring Floats & Docks	Substrate		Protect & Conserve & Restore					

North Puget Sound Drift Cell 94 (Little Scandia)

Drift Cell Disturbance Score: Medium (2)

Length (miles): 0.66 % Armored: 69.2

Geomorphic Type: Open Shore (Embayment) (Sediment Source Beach/Drowned Channel

Lagoon)

Fluvial Influences (PSNERP #s): 40123, 40612

Terrestrial Veg: Closed Canopy-15.80%, Non-forest-76.37%, Other Natural Veg-7.83%

Marine Veg: None

Overhanging Veg: 25-50%

Public Access: 1 Undeveloped beach access

**Current Population Est: 58** 

**Future Build-out Population Est: 65** 

% of Total Parcels in Drift Cell Vacant/Underutilized: 12% Residential; 4% Commercial Priority Species/Habitat: Area of Ecological Significance; Bald Eagle; Surf Smelt/Sand Lance

Spawning; Estuarine Zone

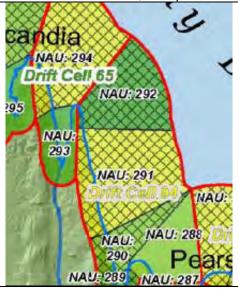
Historic Marsh (sq.ft.) /Channel Loss (ft.): 0.0 / 0.00

**Shoreform Change:** 0 **Critical Areas:** Cat. 2 CARA

Land Use: Rural Residential, Rural Protection; 305(b) Waters of Concern; Unclassified Shellfish

Harvest Area

Known Cultural and Historic Resources: Artifacts; Mosquito Fleet Trail?



North F	North Puget Sound Drift Cell 94 (Little Scandia)								
NAU#	Dominant Process (DP)	DP Stressors	Controlling Factors (CF)	CF Stressors	Prioritization Recommendations				
292	Sediment Source/Transport	Armoring	Substrate	0.1.00001.0	Protect & Conserve & Restore & Restore Site Processes				
291	Sediment Source/Transport	Pilings Groins Armoring Boat Launches	Wave Energy	Pilings Armoring	Restore & Restore Site Processes				
290	Sediment	Pilings	Frequency of	Pilings	Conserver &				

North F	North Puget Sound Drift Cell 94 (Little Scandia)									
NAU#	Dominant	DP	Controlling	CF	Prioritization					
NAU #	Process (DP)	Stressors	Factors (CF)	Stressors	Recommendations					
	Source/Transport	Armoring	Disturbance	Overhanging	Restore & Restore					
		Boat		Structures	Site Processes					
		Launches								
	Tidal				Protect & Conserve					
289	Erosion/Wave	Pilings	Frequency of	Pilings	& Restore &					
209		Armoring	Disturbance	Fillings	Restore Site					
	Dep.				Processes					
288	Sediment	Armoring	Frequency of	Overhanging	Conserve &					
200	Source/Transport	Annoning	Disturbance	Structures	Restore					

North Puget Sound Drift Cell 63 (East Pearson)

**Drift Cell Disturbance Score:** Low (1)

**Length (miles):** 0.56 **% Armored:** 35.5

**Geomorphic Type:** Embayment (Drowned Channel) **Fluvial Influences (PSNERP #s):** 40612, 40096

Terrestrial Veg: Closed Canopy-35.71%, Non-forest-55.92%, Other Natural Veg-8.36%

Overhanging Veg: 0-25%

Marine Veg: Salt Marsh (patchy)

Public Access: None Current Population Est: 65

**Future Build-out Population Est: 78** 

% of Total Parcels in Drift Cell Vacant/Underutilized: 17% Priority Species/Habitat: Area of Ecological Significance, Lagoons

Historic Marsh (sq.ft.)/Channel Loss (ft.): 0.0 / 0.00 Shoreform Change: -192 (Open Coastal Inlet)

Critical Areas: Cat.2 CARA, Frequently Flooded Area, Wetlands

Land Use: Rural Protection; 305(b) Waters of Concern

Known Cultural and Historic Resources: Artifacts; Place name for Pearson. One

archaeological shell midden is recorded in the drift cell.



North Puget Sound Drift Cell 63 (East Pearson)									
NAU#	Dominant Process (DP)	DP Stressors	Controlling Factors (CF)	CF Stressors	Prioritization Recommendations				
287	Tidal Erosion/Fluvial Dep.	Pilings Armoring	Light	Overhanging Structures Floats & Docks	Conserve & Restore				

North Puget Sound Drift Cell 62 (Pearson Point)

Drift Cell Disturbance Score: Medium (2)

Length (miles): 0.13 % Armored: 88.1

Geomorphic Type: Open Shore (Sediment Source Beach)

Fluvial Influences (PSNERP #s): 40112

Terrestrial Veg: Closed Canopy-0.89%, Non-forest-99.11%, Other Natural Veg-0%

Marine Veg: None

Overhanging Veg: 0-25%

Public Access: None Current Population Est: 15

**Future Build-out Population Est: 18** 

% of Total Parcels in Drift Cell Vacant/Underutilized: 17%

Priority Species/Habitat: Area of Ecological Significance; Bald Eagle, Sandlance/Surf Smelt;

Subtidal Hardshell Clam; Estuarine Zone

Historic Marsh (sq.ft.)/Channel Loss (ft.): 0.0 / 0.00

**Shoreform Change:** 0 **Critical Areas:** Cat.2 CARA

Land Use: Rural Protection; 305(b) Waters of Concern

Known Cultural and Historic Resources: Place name for Pearson.; Mosquito Fleet Trail





North F	North Puget Sound Drift Cell 62 (Pearson Point)									
NAU#	Dominant Process (DP)	DP Stressors	Controlling Factors (CF)	CF Stressors	Prioritization Recommendations					
286	Sediment Source/Transport	Pilings Armoring Boat Launch	Wave Energy	Pilings	Restore & Restore Site Processes					
285	Sediment Source/Transport	Pilings Armoring Boat Launch	Substrate		Restore & Restore Site Processes					

North Puget Sound Drift Cell 93 (West Pearson)

**Drift Cell Disturbance Score:** Medium (2)

Length (miles): 0.47 % Armored: 82.4

Geomorphic Type: Open Shore (Sediment Source Beach/Barrier Beach)

Fluvial Influences (PSNERP #s): 40098, 40114

Terrestrial Veg: Closed Canopy-32.44%, Non-forest-65.83%, Other Natural Veg-1.73%

Marine Veg: None

Overhanging Veg: 25-50%

Public Access: None Current Population Est: 48

**Future Build-out Population Est: 60** 

% of Total Parcels in Drift Cell Vacant/Underutilized: 19%

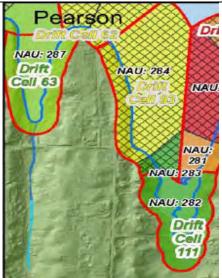
Priority Species/Habitat: Area of Ecological Significance; Bald Eagle; Surf Smelt/Sand Lance

Spawning; Subtidal Hardshell Clam; Estuarine Zone **Historic Marsh/Channel Loss (%):** 0.0 / 0.00

Shoreform Change: 0 Critical Areas: Cat.2 CARA

Land Use: Rural Protection; 305(b) Waters of Concern; Unclassified Shellfish Harvest Area

Known Cultural and Historic Resources: Place name for Pearson.



North F	North Puget Sound Drift Cell 93 (West Pearson)								
NAU#	Dominant Process (DP)	DP Stressors	Controlling Factors (CF)	CF Stressors	Prioritization Recommendations				
284	Sediment Source/Transport	Pilings Armoring Boat Launch	Light	Overhanging Structures Floats & Docks	Restore & Restore Site Processes				
283	Wave Deposition	Pilings Armoring	Wave Energy	Pilings Armoring	Protect & Conserve & Restore & Restore Site Processes				

North Puget Sound Drift Cell 111 (Pearson Bay)

**Drift Cell Disturbance Score:** Low (1)

Length (miles): 0.72 % Armored: 7.3

Geomorphic Type: Embayment (Drowned Channel Lagoon)

Fluvial Influences (PSNERP #s): 41507

Terrestrial Veg: Closed Canopy-22.14%, Non-forest-38.16%, Other Natural Veg-39.70%

Marine Veg: Salt Marsh (continuous)

Overhanging Veg: 0-25%

Public Access: None Current Population Est: 43

Future Build-out Population Est: 58

% of Total Parcels in Drift Cell Vacant/Underutilized: 30%

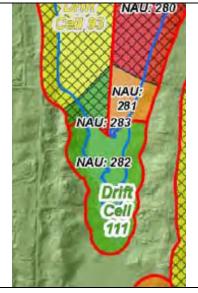
Priority Species/Habitat: Area of Ecological Significance; Bald Eagle, Wetlands, Estuarine Zone

Historic Marsh/Channel Loss (%): 0.15 / 0.00 Shoreform Change: -1384 (Barrier Estuary)

Critical Areas: Cat.2 CARA; Frequently Flooded Area; Wetlands

Land Use: Rural Protection

Known Cultural and Historic Resources: Unknown



North F	Puget Sound D	rift Cell 111 (P	earson 'Bay")		
NAU#	Dominant Process (DP)	DP Stressors	Controlling Factors (CF)	CF Stressors	Prioritization Recommendations
282	Tidal Erosion/Wave Dep.	Pilings Groins Armoring	Frequency of Disturbance	Overhanging Structures Pilings	Protect & Conserve & Restore

North Puget Sound Drift Cell 61 (West Virginia Point)

Drift Cell Disturbance Score: High (3)

Length (miles): 0.465 % Armored: 83.4

**Geomorphic Type:** Open Shore (Sediment Source Beach/Barrier Beach)

Fluvial Influences (PSNERP #s): 40052

Terrestrial Veg: Closed Canopy-22.02%, Non-forest-75.21%, Other Natural Veg-2.77%

Marine Veg: Salt Marsh (continuous)

Overhanging Veg: 0-25% Public Access: None Current Population Est: 55

**Future Build-out Population Est: 63** 

% of Total Parcels in Drift Cell Vacant/Underutilized: 14%

Priority Species/Habitat: Area of Ecological Significance; Bald Eagle, Surf Smelt/Sand Lance

Spawning, Subtidal Hardshell Clam, Geoduck, Rocksole Spawning, Estuarine Zone

Historic Marsh (sq.ft.)/Channel Loss (ft.): 0.0 / 0.00


**Shoreform Change:** 0

Critical Areas: Cat.2 CARA; Frequently Flooded Area; Wetland

Land Use: Rural Protection; 305(b) Waters of Concern

Known Cultural and Historic Resources: Activity referent to campsite between Scandia and

Keyport used for clamming and collecting oysters.



North F	North Puget Sound Drift Cell 61 (West Virginia Point)									
NAU#	Dominant Process (DP)	DP Stressors	Controlling Factors (CF)	CF Stressors	Prioritization Recommendations					
281	Wave Deposition	Pilings	Light	Floats & Docks	Enhance					
280	Sediment Source/Transport	Pilings Groins Armoring	Substrate		Enhance & Create & Restore Site Processes					
279	Sediment Source/Transport	Armoring	Wave Energy	Armoring	Enhance & Restore Site Processes					

North Puget Sound Drift Cell 60 (East Virginia Point)

Drift Cell Disturbance Score: Medium (2)

**Length (miles):** 0.76 **% Armored:** 66.9

**Geomorphic Type:** Open Shore (Sediment Source Beach)

Fluvial Influences (PSNERP #s): 40097, 40116

Terrestrial Veg: Closed Canopy-13.49%, Non-forest-86.51%, Other Natural Veg-0%

Marine Veg: None

Overhanging Veg: 0-25%

Public Access: None Current Population Est: 115

Future Build-out Population Est: 130

% of Total Parcels in Drift Cell Vacant/Underutilized:13%

Priority Species/Habitat: Area of Ecological Significance; Bald Eagle, Surf Smelt/Sand Lance

Spawning, Subtidal Hardshell Clam, Geoduck, Hardshell Clam, Rocksole Spawning

Historic Marsh (sq.ft.)/Channel Loss (ft.): 0.01 / 0.00

Shoreform Change: 0 Critical Areas: Cat.2 CARA

Land Use: Rural Protection; 305(b) Waters of Concern

Known Cultural and Historic Resources: Activity referent to camp site between Scandia and

Keyport used for clamming and collecting oysters; Mosquito Fleet Trail



North Puget Sound Drift Cell 60 (East Virginia Point)							
NAU#	Dominant Process (DP)	DP Stressors	Controlling Factors (CF)	CF Stressors	Prioritization Recommendations		
278	Sediment Source/Transport	Pilings Armoring Boat Launches	Frequency of Disturbance	Overhanging Structures	Restore & Restore Site Processes		

North Puget Sound Drift Cell 117 (Dogfish Bay)

Drift Cell Disturbance Score: High (3)

Length (miles): 1.94 % Armored: 39.9

Geomorphic Type: Embayment (Tidal Channel Marsh/Drowned Channel/Modified)
Fluvial Influences (PSNERP #s): 41523, 40128, 41529, 41524, 41525, 41527, 41526
Terrestrial Veg: Closed Canopy-26.71%, Non-forest-47.85%, Other Natural Veg-25.43%

Marine Veg: Salt Marsh (patchy)
Overhanging Veg: 0-25%

Public Access: 1 Park
Current Population Est: 123

Future Build-out Population Est: 145

% of Total Parcels in Drift Cell Vacant/Underutilized: 17%

Priority Species/Habitat: Area of Ecological Significance; Chum; Hardshell Clam; Lagoon;

Wetlands

Historic Marsh (area sq ft) /Channel Loss (length ft): 87,894 / 0.00

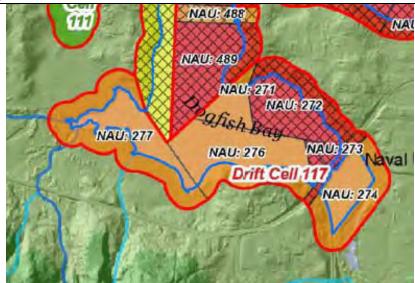
**Shoreform Change:** -2866 (Open Coastal Inlet)

Critical Areas: Cat.2 CARA; Frequently Flooded Area; Wetlands; Mod. Geohazard Area

Land Use: Rural Protection, LAMIRD; 305(b) Waters of Concern

Known Cultural and Historic Resources: Artifacts; Activity referent to collecting oysters in

Keyport lagoon.



North F	North Puget Sound Drift Cell 117 (Dogfish Bay)							
NAU#	Dominant Process (DP)	DP Stressors	Controlling Factors (CF)	CF Stressors	Prioritization Recommendations			
277	Tidal Erosion/Fluvial Dep.	Pilings Armoring	Water Quality	Water Quality	Enhance			
276	Sediment Source/Transport	Pilings Armoring Boat Launches	Light	Floats & Docks	Enhance			
275	Urban Modified		Wave Energy	Heavily Modified Area	Enhance & Create & Restore Site Processes			
274	Tidal Erosion	Pilings	Substrate		Enhance			

North F	North Puget Sound Drift Cell 117 (Dogfish Bay)									
NAU#	Dominant Process (DP)	DP Stressors	Controlling Factors (CF)	CF Stressors	Prioritization Recommendations					
		Armoring								
273	Urban Modified		Wave Energy	Heavily Modified Area	Enhance & Create & Restore Site Processes					
272	Wave Deposition	Pilings Armoring	Light	Floats & Docks	Enhance & Create & Restore Site Processes					
271	Wave Deposition	Armoring	Frequency of Disturbance		Enhance					

North Puget Sound Drift Cell 113 (Keyport)

**Drift Cell Disturbance Score**: High (3)

Length (miles): 4.43 % Armored: 36.4

Geomorphic Type: Open Shore/Embayment; (Sediment Source Beach/Depositional

Beach/Barrier Beach/Longshore Lagoon/Modified)

Fluvial Influences (PSNERP #s): 40115, 40062, 40118, 40121, 40120, 40615

Terrestrial Veg: Closed Canopy-53.99%, Non-forest-42.75%, Other Natural Veg-3.25%

Marine Veg: Eelgrass (patchy)
Overhanging Veg: 25-50%

Public Access: 2 Undeveloped beach access, 3 Undeveloped view access, 1 Port boat launch

**Current Population Est: 288** 

**Future Build-out Population Est: 378** 

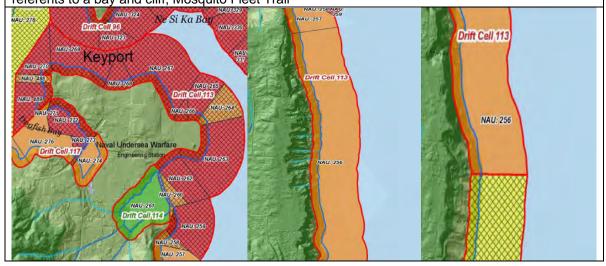
% of Total Parcels in Drift Cell Vacant/Underutilized: 25% Residential, 4% Commercial Priority Species/Habitat: Area of Ecological Significance; Bald Eagle; Surf Smelt/Sand Lance Spawning; Pacific Herring Spawning; Surf Scoter; Hardshell Clam; Subtidal Hardshell Clam; Geoduck: Pigeon Guillemot: Estuarine Zone

Historic Marsh (area sq ft)/Channel Loss (length ft): 47,195 / 1,458 Shoreform Change: -371 (Barrier Lagoon), -346 (Shoreform Absent)

Critical Areas: Cat.1 & 2 CARA; Mod/High Geohazard

**Land Use:** LAMIRD, Military, Rural Residential, Wastewater Pipeline Crossing and Treatment Plant); 305(b) Waters of Concern, 303(d); south end Prohibited Shellfish Harvest Area, north end Unclassified except NAUs 268-267 are Closed

**Known Cultural and Historic Resources:** Activity referent to camp site at Keyport and landform referents to a bay and cliff; Mosquito Fleet Trail



North I	North Puget Sound Drift Cell 113 (Keyport)								
NAU#	Dominant	DP	Controlling	CF	Prioritization				
10,10 "	Process (DP)	Stressors	Factors (CF)	Stressors	Recommendations				
489	Sediment Source/Transport	Pilings Armoring Boat Launches	Substrate		Enhance & Create & Restore Site Processes				
488	Wave/Fluvial Dep. / Tidal Eros.	Pilings Armoring	Wave Energy		Enhance & Restore Site Processes				
270	Sediment Source/Transport	Pilings Armoring	Wave Energy	Pilings	Enhance & Create & Restore Site Processes				

North F	North Puget Sound Drift Cell 113 (Keyport)					
NAU#	Dominant Process (DP)	DP Stressors	Controlling Factors (CF)	CF Stressors	Prioritization Recommendations	
269	Sediment Source/Transport	Pilings Groins Armoring Boat Launches	Wave Energy	Armoring	Enhance & Create & Restore Site Processes	
268	Sediment Source/Transport	Pilings Armoring Boat Launches Marinas	Frequency of Disturbance	Pilings Marinas Floats & Docks	Enhance & Create & Restore Site Processes	
267	Sediment Source/Transport	Pilings Groins Armoring Marinas	Wave Energy	Pilings Armoring Marinas	Enhance & Create & Restore Site Processes	
266	Urban Modified	*	Wave Energy/Slope	Heavily Mod. Area Armoring	Enhance & Create & Restore Site Processes	
265	Urban Modified	*	Wave Energy	Heavily Mod. Area Armoring	Enhance & Create & Restore Site Processes	
264	Wave Deposition	Armoring	Wave Energy	Armoring	Enhance & Restore Site Processes	
263	Wave Deposition	Armoring	Substrate		Enhance & Create & Restore Site Processes	
262	Wave Deposition	Groins Armoring	Substrate		Enhance & Create & Restore Site Processes	
260	Wave Deposition	Pilings Armoring	Wave Energy	Armoring	Enhance & Restore Site Processes	
259	Sediment Source/Transport	Pilings Groins Armoring	Wave Energy	Armoring	Enhance & Create & Restore Site Processes	
258	Sediment Source/Transport	Pilings Armoring	Wave Energy	Armoring	Enhance & Restore Site Processes	
257	Sediment Source/Transport	Pilings Armoring	Wave Energy	Armoring	Enhance	
256	Sediment Source/Transport	Pilings Groins Armoring	Frequency of Disturbance	Overhang. Structures	Enhance	

North Puget Sound Drift Cell 114 (Keyport Lagoon)

**Drift Cell Disturbance Score:** Low (1)

Length (miles): 0.80 % Armored: 1.5

**Geomorphic Type:** Embayment (Drowned Channel Lagoon) **Fluvial Influences (PSNERP #s):** 41530, 41531, 41609

Terrestrial Veg: Closed Canopy-46.02%, Non-forest-40.97%, Other Natural Veg-13.00%

Overhanging Veg: 25-50% Marine Veg: None Public Access: None Current Population Est: 0

Future Build-out Population Est: 0

Priority Species/Habitat: Area of Ecological Significance; Lagoons; Wetlands; Bald Eagle; Surf

Scoter; Pigeon Guillemot

Historic Marsh (area sq ft)/Channel Loss (length ft): 32,862 / 24

**Shoreform Change:** 0

Critical Areas: Cat.1 CARA; Fish and Wildlife Conservation Area; Moderate Geohazard;

Wetlands

Land Use: Military; 305(b) Waters of Concern

Known Cultural and Historic Resources: Activity referent to campsite at Keyport. One

archaeological shell midden is in the drift cell.



North F	Puget Sound Dr				
NAU#	Dominant Process (DP)	DP Stressors	Controlling Factors (CF)	CF Stressors	Prioritization Recommendations
261	Tidal Erosion/Wave Dep.	Armoring	Water Quality		Protect & Conserve & Restore (Keyport Lagoon Restoration)

North Puget Sound Drift Cell 59 (North Brownsville)

Drift Cell Disturbance Score: Medium (2)

**Length (miles):** 0.80 **% Armored:** 48.2

Geomorphic Type: Open Shore

Fluvial Influences (PSNERP #s): 40165

Terrestrial Veg: Closed Canopy-17.84%, Non-forest-46.84%, Other Natural Veg-35.32%

Marine Veg: Eelgrass (patchy)
Overhanging Veg: 0-25%

Public Access: Marina (Port of Brownsville)

**Current Population Est: 90** 

**Future Build-out Population Est: 113** 

% of Total Parcels in Drift Cell Vacant/Underutilized: 20%

Priority Species/Habitat: Area of Ecological Significance; Surf Smelt/Sand Lance Spawning,

Pacific Herring Spawning, Surf Scoter, Geoduck, Hardshell Clam Historic Marsh (area sq ft)/Channel Loss (length ft): 0.0 / 0.0

Shoreform Change: 0

Critical Areas: Cat.2 CARA; Mod/High Geohazard

Land Use: Rural Residential; 303(d); Approved Shellfish Harvest Area

**Known Cultural and Historic Resources:** Artifacts; Activity referents to a camp site at Burke Bay and plant collecting on the shoreline, landform referent to shoreline from Keyport to

Brownsville; Mosquito Fleet Trail



North F	Puget Sound Dr				
NAU#	Dominant	DP	Controlling	CF	Prioritization
NAU #	Process (DP)	Stressors	Factors (CF)	Stressors	Recommendations
255	Sediment Source/Transport	Pilings Armoring Marina	Frequency of Disturbance	Overhanging Structures Pilings Marina	Restore & Restore Site Processes

### 3.1.2 Freshwater Shoreline

### 3.1.2.1 Buck Lake

BUCK LAKE PSNERP Watershed # 50381 PHYSICAL ENVIRONMENT					
Water Flow Processes		Water Quality	Riparian Habitat		
Landscape (Watershed)	Site (Shoreline Jurisdiction)	Kitsap County Health District	Vegetation, LWD, Soils, etc.		
Delivery:	- 22 acres	- 2009: Improving trend (e.coli)	- Soils: Till		
Importance: Low/Low Impairment: Moderate/Moderate-High Synthesis: Conservation 2 / Least Impact to Processes 2 Surface Storage:	<ul><li>- Max depth 24 ft.</li><li>- mean depth 7 ft.</li><li>- 0.9 shoreline miles;</li><li>- volume 157 acre ft.</li></ul>	- Classified as mesoeutrophic, characterized by mostly clear water, mod. high plant and animal production	- Aerials show forested throughout, except for some open space/fields at County Park		
Importance: Moderate-High /High Impairment: Moderate / High Synthesis: Protection 2 Restoration / Restoration					
Groundwater Recharge: Importance: Low / Moderate-High Impairment: Moderate / Moderate-High Synthesis: Conservation 1 / Conservation 2					
Groundwater Discharge:					
Importance: High / High					
Impairment: Moderate / Moderate-High					
Synthesis: Protection 1-Restoration / Restoration 1					
Water Flow Synthesis:					
Importance: Low / Moderate-High					
Impairment: Moderate / Moderate-High Synthesis: Conservation 2 / Restoration 2X					

BUCK LAKE PSNERP Watersh BIOLOGICAL RESOURCES	ned # 50381		
Salmonids	Species	Noxious/Invasive Species	Other Designations
Known Present	Known Present	Known Present	Non-regulatory
- Unknown	- Osprey (2) - Great Blue Herron (2)	- None/Unknown	- None

BUCK LAKE PSNERP W LAND USE (BUILD ENVIR				
Land Use	Watershed Land Cover	Publicly Owned Lands	Critical Areas	Modifications & Utilities
Comprehensive Plan Designations	PSNERP (Watersheds)		Regulated	Shoreline Jurisdiction Only
Landscape (watershed): - Rural Residential - Rural Wooded - Public Facility  Site (shoreline jurisdiction): - Public Facility - Rural Residential  Residential Vacant/Underutilized Parcels: 10%	50381 Area: 265 Stream Miles: 1 Drains to Drift Cell #: 98 Pasture: 2 Scrub/Shrub: 10 Grassland: 14 Wetland: 15 Deciduous: 91 Evergreen: 48 Mixed: 53 Total Forested: 192 73.00% Total Impervious: 16 6.00%	- Buck Lake County Park (20 acres on east side of lake)  - Hansville Greenway (265 acres on west side of lake)  - WDFW Public Access (gravel boat launch for non-motorized boats immediately north of park)	- Moderate Geologic Hazard  - Cat. 2 CARA (SW shore)  - Class 2 Wildlife Habitat Conservation Area  - Lake	- KPUD-North Peninsula  - Trails (park parking lot and other amenities are outside of the jurisdiction boundary)  - Private access/dock immediately north of WDFW property  - Gravel boat launch and parking lot (WDFW)

## BUCK LAKE PSNERP Watershed # 50381 RECOMMENDATIONS

- Evaluate fish passage status of culvert at Twin Spits Rd. crossing, and extent of suitable habitat upstream
- Evaluate freshwater habitat conditions throughout the watershed
- Correct problems as warranted
- Water Flow Management :
  - Delivery: re-establish natural cover or use other green infrastructure measures
  - Storage: Protect and maintain existing condition by preventing development in floodplains or depressional wetlands and limit sediment transport into depressional wetlands by maintaining adequate buffers
  - Groundwater Recharge: Locate higher-intensity development in areas with lower permeability.
     Otherwise, select land use activities that minimize the use of impervious surfaces. This includes agriculture and clustered low-density residential development.
  - Groundwater Discharge: Protect and maintain discharge areas by preventing development that will permanently alter natural discharge patterns (impervious structures and surfaces). Other uses such as agriculture should avoid use of ditches in this area.

#### **JURISDICTION MAP**



#### 3.1.2.2 Point No Point

POINT NO POINT PSNERP Watershed# 50372, 50383 PHYSICAL ENVIRONMENT					
Water Flow Processes		Water Quality	Riparian Habitat		
Landscape (Watershed	Site (Shoreline Jurisdiction)	Kitsap County Health District	Vegetation, LWD, Soils, etc.		
Delivery: Importance: Low Impairment: Moderate-High Synthesis: Least Impact to Processes 2 Surface Storage: Importance: High Impairment: High Synthesis: Restoration Groundwater Recharge: Importance: Low Impairment: Moderate Synthesis: Conservation 2 Groundwater Discharge: Importance: High Impairment: High Synthesis: Restoration Water Flow Synthesis: Importance: High Impairment: Moderate-High Synthesis: Restoration 1	- Unknown	- None	- LWD present at marine rack line, but not above road (aerials)  - Tidal and marsh grasses; some taller shrubs  - Stream channelized to marine shoreline  - Soils: Till, Gravels		

POINT NO POINT PSNERP Watershed# 50372, 50383 BIOLOGICAL RESOURCES				
Salmonids	Species	Noxious/Invasive Species	Other Designations	
Known Present	Known Present	Known Present	Non-regulatory	
- Unknown	- Bald Eagle (1) - Great Blue Heron (2)	- Knotweed (4.73 acres)	- None	

# POINT NO POINT PSNERP Watershed# 50372, 50383 LAND USE (BUILD ENVIRONMENT)

LAND GOL (BOILD LITTING	·····				
Land Use	Watershed Land	Cover	Publicly Owned Lands	Critical Areas	Modifications & Utilities
Comprehensive Plan Designations	PSNERP (Waters	heds)		Regulated	Shoreline Jurisdiction Only
Landscape (watershed):	50372	50383	- Point No Point	- Cat. 2 CARA	- Point No Point Road
-Public Facility	Area: 915	380	Lighthouse and Park, 60.8 acres of undeveloped		
-Rural Residential			shoreline access	- Frequently Flooded Area	- Parking lot at north end
-Rural Commercial	Stream Miles: 4	3			
	Drains to			- Critical Drainage Area	- Berm 100 yards from
Site (shoreline jurisdiction):	Drift Cell #: 98	77			point
-Public Facility	Pasture: 81	19		- Moderate Geologic Hazard	- Tidal influenced outlets
-Rural Residential	Scrub/Shrub: 31	12		Tiazaiu	from shoreline and up
Desidential	Grassland: 91	36		- Class 1 and 2 Wildlife	Point No Point Rd.
Residential Vacant/Underutilized	Wetland: 35 Deciduous: 149	27 48		Habitat Conservation Area	
Parcels: 13%	Deciduous: 149 Evergreen: 197	46 85			- KPUD-North Peninsula
	Mixed: 194	101			
	Total	101			
	Forested: 540	233			
	59.0%				
	61%				
	Total				
	Impervious: 123	51			
	14%				
	14%				

## POINT NO POINT PSNERP Watershed# 50372, 50383 RECOMMENDATIONS

- Remove noxious weeds; replant
- Restore natural channels; remove obstructions to LWD transport (berm)
- Water Flow Management:
  - Delivery: Least Impact to processes
  - Storage: Re-establish natural hydrology of wetlands by plugging ditches that drain wetland and restore natural outlet and native vegetation to slow water; re-establish flooding by removing dikes/levees or raising incised channel; remove any floodplain fill
  - •Groundwater Recharge: Locate higher-intensity development in areas with lower permeability. Otherwise, select land use activities that minimize the use of impervious surfaces. This includes agriculture and clustered low-density residential development.
  - •Groundwater Discharge: Reduce pumpage levels in areas that are important recharge areas and restore natural discharge patterns by plugging/removing ditches and fill

#### **JURISDICTION MAP**



### 3.1.2.3 Do-Kag-Wats

DO-KAG-WATS PSNERP Watershed# 41511 PHYSICAL ENVIRONMENT					
Water Flow Processes		Water Quality	Riparian Habitat		
Landscape (Watershed	Site (Shoreline Jurisdiction)	Kitsap County Health District	Vegetation, LWD, Soils, etc.		
Delivery: Importance: Low Impairment: Moderate Synthesis: Conservation 2	- None	- None	- Soils: Peat - Marsh vegetation (aerials)		
Surface Storage: Importance: Moderate Impairment: Moderate Synthesis: Protection 3- Restoration					
Groundwater Recharge: Importance: Low Impairment: Low Synthesis: Conservation 1					
Groundwater Discharge: Importance: High Impairment: Low Synthesis: Protection 1					
Water Flow Synthesis: Importance: Low Impairment: Moderate Synthesis: Conservation 2					

DO-KAG-WATS PSNERP Watershed# 41511 BIOLOGICAL RESOURCES					
Salmonids Species Noxious/Invasive Species Other Designations					
Known Present Known Present Known Present Non-regulatory					
- Unknown	- Bald Eagle (1)	- None/Unknown	- None		

Land Use	Watershed Land	d Cover	Publicly Owned Lands	Critical Areas	Modifications & Utilities
Comprehensive Plan Designations	PSNERP (Water	sheds)		Regulated	Shoreline Jurisdiction Only
Landscape (watershed):		41511	- None	- Cat.2 CARA	- Multiple structures and
- Tribal	Area:	1165			parking lot, part of church
- Rural Residential	Stream Miles:	4		- Wetlands	facility (aerials)
	Drains to Drift Ce	ell #: 112			
Site (shoreline jurisdiction):	Pasture:	0		- Class One Wildlife	- Port of Indianola
- Tribal	Scrub/Shrub:	37		Habitat Conservation Area	
- Rural Residential	Grassland:	18			- KPUD-North Peninsula; KPUD-Indianola
	Wetland:	48			REOD-IIIulaliola
Residential	Deciduous:	402			- Path from church facility
Vacant/Underutilized	Evergreen:	296			parking lot out along beach
Parcels: 17%	Mixed:	322			berm
	Total Forested:	1020			
		88.00%			
	Total Impervious	: 37			
		3.00%			

## DO-KAG-WATS PSNERP Watershed# 41511 RECOMMENDATIONS

- Removal of creosote logs/pilings and debris
- Protect 35 acres salt marsh (Nearshore Prioritization)
- Water Flow Management:
  - Delivery: Re-establish natural cover or use other green infrastructure measures
  - Storage: Protect and maintain existing condition by preventing development in floodplains or depressional wetlands and limit sediment transport into depressional wetlands by maintaining adequate buffers
  - Groundwater Recharge: Locate higher-intensity development in areas with lower permeability.
     Otherwise, select land use activities that minimize the use of impervious surfaces. This includes agriculture and clustered low-density residential development.
  - Groundwater Discharge: Protect and maintain discharge areas by preventing development that will permanently alter natural discharge patterns (impervious structures and surfaces). Other uses such as agriculture should avoid use of ditches in this area.

#### **JURISDICTION MAP**



### 3.2 Central Puget Sound

The Central Puget Sound Characterization Area consists of nearly 41 miles of marine shoreline from Brownsville to just beyond the Puget Sound Naval Shipyard in north Sinclair Inlet, including all the watersheds that empty into Puget Sound between those points. Within this Characterization Area are the towns of Brownsville, Illahee, Tracyton, Silverdale and Rocky Point. The City of Bremerton, is not included in this report, except where Drift Cells are shared.

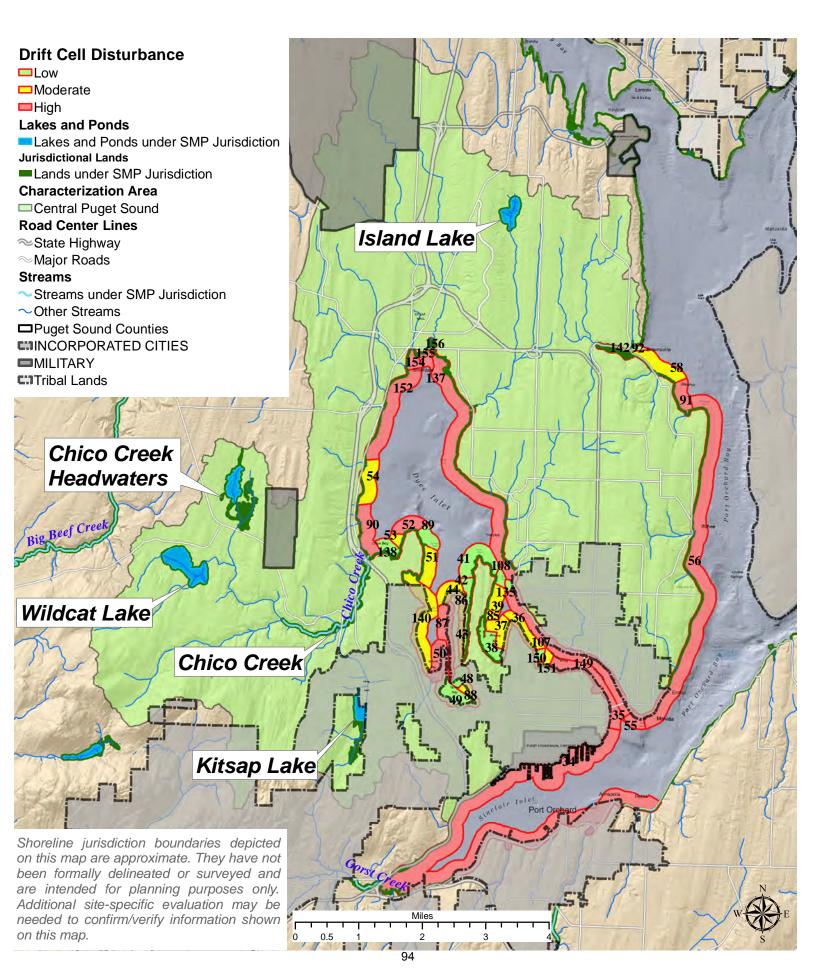
For the marine jurisdiction (200' upland, 1000' intertidal), there are **28 Drift Cells** which are comprised of 106 Nearshore Assessment Units (NAUs). There are 33 known and/or potential public access points within this Characterization Area, which include parks, ports, road-ends, right-of-ways and utility corridors.

For the freshwater jurisdictions, the North Puget Sound Characterization area has **five Freshwater Shoreline Jurisdictions**:

- Island Lake
- Chico Creek and floodplain
- Chico Headwaters wetland/marsh
- Wildcat Lake
- Kitsap Lake

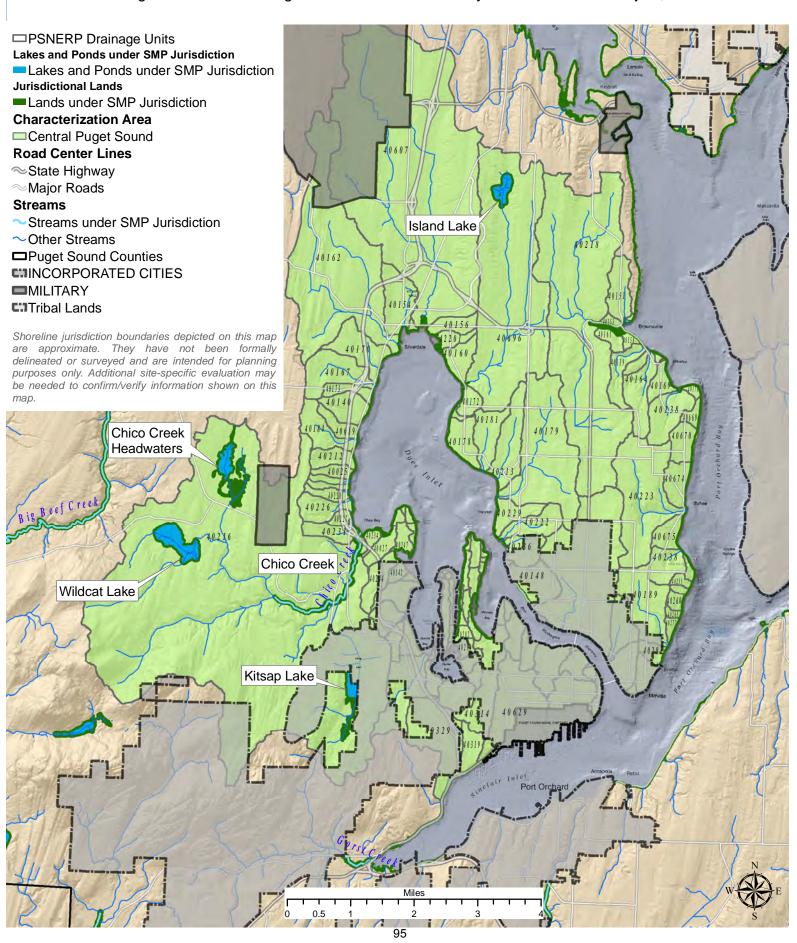
The maps below show the drift cells along the marine shoreline and watershed drainage units in the Central Puget Sound Characterization area, respectively. The color-coding of the drift cells represents the degree of disturbance, ranging from highly disturbed in red to less-disturbed in green. The map depicting the drainage units also shows the minimum required shoreline jurisdiction in green.

### Shoreline Master Program - Central Puget Sound Marine and Freshwater Jurisdiction



## Shoreline Master Program - Central Puget Sound Drainage Units

Drainage Units from the Puget Sound Nearshore Ecosystem Restoration Project, 2009



#### 3.2.1 Marine Shoreline

Central Puget Sound Drift Cell 92 (Brownsville Marina)

**Drift Cell Disturbance Score:** Low (1)

**Length (miles):** 0.19 **% Armored:** 90%

Geomorphic Type: Embayment

Fluvial Influences (PSNERP #s): 40137, 40151

Terrestrial Veg: Closed Canopy-10.31%, Non-forest-89.69%, Other Natural Veg-0%

Overhanging Veg: 0-25% Marine Veg: None

Public Access: Marina (Port of Brownsville

**Current Population Est: 3** 

Future Build-out Population Est: 3

% of Total Parcels in Drift Cell Vacant/Underutilized: 0% Residential, 33% Commercial Priority Species/Habitat: Surf Smelt spawning, Sand Lance spawning, Herring spawning, Surf

Scoter, Purple Martin, Great Blue Heron

Historic Marsh (area sq.ft.) /Channel Loss (length ft): 0 / 0

**Shoreform Change:** -656 (Barrier Beach), -290 (Open Coastal Inlet)

Critical Areas: Stream (F)

Land Use: Rural Residential, Public Facility, Port of Brownsville, Leaking Underground Storage

Tank, North Perry Ave. Water District; 303(d); Prohibited Shellfish Harvest Area

Known Cultural and Historical Resources: Artifacts; Activity referent to a campsite at Burke

Bay. An archaeological site is near the mouth of Burke Bay; Mosquito Fleet Trail



Central	Puget Sound [	Drift Cell 92 (Brownsville Marina)			
NAU#	Dominant Process (DP)	DP Stressors	Controlling Factors (CF)	CF Stressors	Prioritization Recommendations
254	Tidal Erosion/Wave Dep.	Pilings Armoring Floats & Docks	Light	Overhang. Structures Marinas	Restore & Restore Site Processes

Central Puget Sound Drift Cell 142 (Burke Bay)

**Drift Cell Disturbance Score:** Medium (2)

Length (miles): 1.21 % Armored: 1%

**Geomorphic Type:** Embayment (Drowned Channel)

Fluvial Influences (PSNERP #s): 40153, 40218, 40161, 40158

Terrestrial Veg: Closed Canopy-81.24%, Non-forest-17.50%, Other Natural Veg-1.26%

Marine Veg: Patchy Salt Marsh Overhanging Veg: 75-100%

Public Access: Undeveloped access (KC tidelands)

**Current Population Est: 13** 

**Future Build-out Population Est: 45** 

% of Total Parcels in Drift Cell Vacant/Underutilized: 53% Residential, 12% Commercial

Priority Species/Habitat: Chinook, Chum, Coho, Steelhead, Great Blue Heron

Historic Marsh (area sq.ft.) /Channel Loss (length ft): 0 / 151

Shoreline Change: -573 (Bluff-backed Beach)

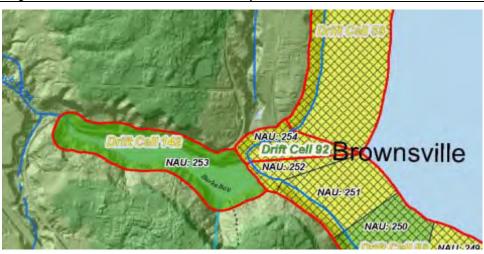
Critical Areas: Cat.2 CARA; Mod. and High Geologic Hazard; Wetland; Stream(F)

Land Use: Rural Residential; Urban Low-Density Residential; Port of Brownsville; North Perry

Ave. Water District; 303(d); Prohibited Shellfish Harvest Area

**Known Cultural and Historic Resources:** Activity referent to a campsite at Burke Bay. An

archaeological site is near the mouth of Burke Bay.



Centra	Puget Sound D	rift Cell 142 (E	Burke Bay)		
NAU#	Dominant Process (DP)	DP Stressors	Controlling Factors (CF)	CF Stressors	Prioritization Recommendations
253	Tidal Erosion/Fluvial Dep.	Pilings Groins Armoring	Water Quality	Water Quality	Protect & Conserve & Restore

Central Puget Sound Drift Cell 58 (S.Brownsville)

**Drift Cell Disturbance Score:** Medium (2)

Length (miles): 0.90 % Armored: 95%

**Geomorphic Type:** Open Shore (Embayment-250) (Sediment Source Beach/Delta) **Fluvial Influences (PSNERP #s):** 40158, 40139, 40163, 40164, 40165, 40166

Terrestrial Veg: Closed Canopy-44.74%, Non-forest-49.86%, Other Natural Veg-5.41%;

Noxious- Knotweed

Overhanging Veg: 0-25%

Marine Veg: Unknown

Public Access: 1 Port view access; 1 Undeveloped beach access (KC Tidelands)

**Current Population Est: 73** 

**Future Build-out Population Est: 95** 

% of Total Parcels in Drift Cell Vacant/Underutilized: 24%

Priority Species/Habitat: Pacific Herring spawning; Bald Eagle; Surf Scoter; Geoduck; Purple

Martin; Great Blue Heron

Historic Marsh (area sq.ft)/Channel Loss (length ft): 0 / 667

**Shoreform Change:** -1125 (Bluff-backed Beach)

Critical Areas: Cat. 2 CARA; Mod. and High Geologic Hazard;

Land Use: Urban Low-Density Residential; Port of Brownsville; North Perry Ave. Water District;

north end Prohibited Shellfish Harvest Area

**Known Cultural and Historic Resources:** Activity referent to a campsite at Burke Bay.



Centra	Central Puget Sound Drift Cell 58 (S.Brownsville)						
NAU#	Dominant	DP	Controlling	CF	Prioritization		
NAO #	Process (DP)	Stressors	Factors (CF)	Stressors	Recommendations		
252	Sediment Source/Transport	Armoring Marinas	Wave Energy	Armoring Marinas	Restore & Restore Site Processes		
251	Sediment Source/Transport	Pilings Armoring Marinas	Wave Energy	Pilings Armoring Marinas	Restore & Restore Site Processes		
250	Fluvial Deposition	Pilings Armoring	Frequency of Disturbance	Pilings Overhanging Structures	Conserve & Restore & Restore Site Processes		
249	Sediment Source/Transport	Pilings Armoring Boat Launch	Wave Energy	Pilings Armoring	Restore & Restore Site Processes		

Central Puget Sound Drift Cell 91 (Gilberton)

**Drift Cell Disturbance Score**: High (3)

Length (miles): 0.789 % Armored: 60%

Geomorphic Type: Open Shore (Embayment-246) (Sediment Source Beach/Tidal Delta Lagoon)

Fluvial Influences (PSNERP #s): 40166, 40138

Terrestrial Veg: Closed Canopy-33.80%, Non-forest-42.89%, Other Natural Veg-23.30%;

Noxious- Knotweed, Tansy Overhanging Veg: 0-25% Marine Veg: Unknown

Public Access: 2 Undeveloped beach access

**Current Population Est: 85** 

Future Build-out Population Est: 223

% of Total Parcels in Drift Cell Vacant/Underutilized: 32%

Priority Species/Habitat: Pacific Herring spawning; Bald Eagle; Hardshell clam;

Historic Marsh (area sq ft)/Channel Loss (length ft): 0/0

Shoreform Change: 0

Critical Areas: Cat.1 CARA; Mod. Geologic Hazard;

Land Use: Urban Low-Density Residential; Port of Brownsville; North Perry Ave. Water District;

Prohibited Shellfish Harvest Area

Known Cultural and Historic Resources: Activity referents to a camp site at University Point,

an intertidal spring, and plant collecting, fishing, and hunting; Mosquito Fleet Trail



Centra	Central Puget Sound Drift Cell 91 (Gilberton)						
NAU#	Dominant Process (DP)	DP Stressors	Controlling Factors (CF)	CF Stressors	Prioritization Recommendations		
248	Sediment Source/Transport	Pilings Groins Armoring Boat Launches	Wave Energy	Pilings Armoring	Enhance & Create & Restore Site Processes		
247	Sediment Source/Transport	Pilings Armoring	Substrate		Enhance & Create & Restore Site Processes		
246	Wave/Fluvial Dep./ Tidal Erosion	Pilings Armoring	Frequency of Disturbance	Pilings	Enhance & Create & Restore Site Processes		

Central Puget Sound Drift Cell 56 (Illahee-Manette)

Drift Cell Disturbance Score: High (3)

**Length (miles):** 5.69 **% Armored:** 53%

Geomorphic Type: Open Shore (Embayment-241,239, 507) (Sediment Source Beach/Delta

Lagoon/Delta/Depositional Beach)

Fluvial Influences (PSNERP #s): 40171, 40669, 40670, 40674, 40223, 40675, 40238, 40144,

40255, 40259, 40260, 40265, 40277, 40189, 40291, 40196

Terrestrial Veg: Closed Canopy-31.98%, Non-forest-50.81%, Other Natural Veg-17.21%

Marine Veg: Kelp (patchy), Eelgrass (continuous and patchy)

Overhanging Veg: 25-50%

Public Access: 2 Undeveloped view; 1 Port (Port of Illahee); 1 Park; 1 DNR (water access only)

**Current Population Est:** 488

**Future Build-out Population Est: 1333** 

% of Total Parcels in Drift Cell Vacant/Underutilized: 33%

Priority Species/Habitat: Surf Smelt, Sand Lance, Herring (spawning and holding), Bald Eagle,

Geoduck, Hardshell clam

Historic Marsh (area sq ft)/Channel Loss (length ft): 181,479 / 878

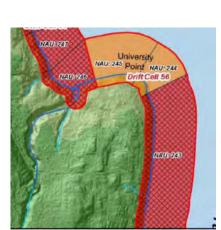
**Shoreform Change:** -1160 (Bluff-backed Beach)

Critical Areas: Cat. 1 and 2 CARA; Mod. and High Geologic Hazard;

Land Use: Urban Low-Density Residential, Public Facility, City; Port of Brownsville, Port of Illahee, Port of Bremerton; North Perry Ave. Water District, City of Bremerton Water; 303(d) (Enetai)

Known Cultural and Historic Resources: Artifact; Activity referents to campsites, fishing, collecting huckleberries, hunting, and a spiritual place at a spring. On archaeological site is near

the mouth of Gilberton Creek; 2 Mosquito Fleet Trail (Illahee and Enetai)









Central Puget Sound Drift Cell 56 (Illahee-Manette)					
NAU #	Dominant Process (DP)	DP Stressors	Controlling Factors (CF)	CF Stressors	Prioritization Recommendations
245	Sediment Source/Transport	Pilings Armoring	Wave Energy	Pilings Armoring	Enhance
244	Sediment Source/Transport		Water Quality		Enhance
243	Sediment Source/Transport	Pilings Groins Armoring Boat Launches	Light	Overhang. Structures Floats & Docks	Enhance & Create & Restore Site Processes
242	Sediment Source/Transport	Pilings Groins Armoring Boat Launches	Wave Energy	Pilings Armoring	Enhance & Create & Restore Site Processes
241	Fluvial Dep./Wave Deposition	Pilings Groins Armoring	Frequency of Disturbance	Pilings Overhang. Structures	Enhance
240	Sediment Source/Transport	Pilings Armoring Boat Launches	Substrate		Enhance & Create & Restore Site Processes
239	Fluvial Deposition	Armoring	Substrate		Enhance & Create & Restore Site Processes
238	Sediment Source/Transport	Pilings Armoring	Wave Energy	Pilings Armoring	Enhance & Create & Restore Site Processes
237	Sediment Source/Transport		Substrate	Navigation Channel	Enhance & Create
236	Sediment Source/Transport	Pilings	Substrate	Navigation Channel	Enhance & Create
235	Sediment Source/Transport	Pilings Armoring Boat Launches	Substrate	Navigation Channel	Enhance & Create & Restore Site Processes
234	Sediment Source/Transport	Armoring	Substrate	Navigation Channel	Enhance & Create
233	Sediment Source/Transport	Pilings Groins Armoring Boat Launch	Substrate	Navigation Channel	Enhance & Create & Restore Site Processes
507	Fluvial Dep. / Wave Deposition	Armoring	Substrate	Navigation Channel	Enhance & Create
232	Fluvial Dep./Wave Deposition	Armoring	Substrate	Navigation Channel	Enhance & Create
231	Sediment Source/Transport	Pilings Armoring Boat Launches	Substrate	Navigation Channel	Enhance & Create & Restore Site Processes
230	Sediment Source/Transport	Pilings Groins Armoring	Substrate	Navigation Channel	Enhance & Create & Restore Site Processes

Central Puget Sound		Drift Cell 56 (Illahee-Manette)			
NAU #	Dominant Process (DP)	DP Stressors	Controlling Factors (CF)	CF Stressors	Prioritization Recommendations
		Boat Launches			

**Central Puget Sound** Drift Cell 107 (Washington Narrows \*Mostly City of Bremerton)

**Drift Cell Disturbance Score:** High (3)

Length (miles): 2.94 % Armored: 55%

Geomorphic Type: Open Shore

Fluvial Influences (PSNERP #s): 40626, 40307, 40624, 40148

Terrestrial Veg: Closed Canopy-13.85%, Non-forest-69.27%, Other Natural Veg-16.88%

Noxious-Knotweed

Marine Veg: Kelp (continuous) Overhanging Veg: 0-25%

Public Access: 1 Undeveloped ROW

**Current Population Est: 28** 

**Future Build-out Population Est: 73** 

% of Total Parcels in Drift Cell Vacant/Underutilized: 27%

Priority Species/Habitat: Surf Smelt, Sand Lance, Bald Eagle, Waterfowl Concentration,

Hardshell clam, Subtidal Hardshell clam, Peregrine Falcon Historic Marsh (area sq ft)/Channel Loss (length ft): 0 / 150

**Shoreform Change:** -1299 (Bluff-backed Beach), -1803 (Barrier Beach)

Critical Areas: Mod. Geologic Hazard

**Land Use:** City, Urban Low-Density Residential; Port of Tracyton; City of Bremerton Water **Known Cultural and Historic Resources:** Artifacts; Activity referents to a campsite, fishing, and clamming, an Indian "fort", and a mythological place associated with a rock outcrop.

NAU: 363

NAU: 364

NAU: 363

NAU: 366

Centra	Central Puget Sound Drift Cell 107 (Washington Narrows *Mostly City of Bremerton)						
NAU#	Dominant Process (DP)	DP Stressors	Controlling Factors (CF)	CF Stressors	Prioritization Recommendations		
477	Sediment Source/Transport	Armoring	Substrate	Navigation Channel	Enhance & Create & Restore Site Processes		
476	Sediment Source/Transport	Pilings Armoring	Substrate		Enhance & Restore Site Processes		

Central Puget Sound Drift Cell 108 (SE Dyes Inlet)

**Drift Cell Disturbance Score:** High (3)

**Length (miles):** 0.475 **% Armored:** 49%

**Geomorphic Type:** Embayment (Open Shore-474) **Fluvial Influences (PSNERP #s):** 40236, 40222

Terrestrial Veg: Closed Canopy-34.92%, Non-forest-44.94%, Other Natural Veg-20.13%

Marine Veg: Kelp and Salt Marsh fringe (patchy)

Overhanging Veg: 0-25% Public Access: None Current Population Est: 20

**Future Build-out Population Est: 250** 

% of Total Parcels in Drift Cell Vacant/Underutilized: 50%

Priority Species/Habitat: Bald Eagle, Waterfowl Concentrations, Great Blue Heron

Historic Marsh (area sq ft)/Channel Loss (length ft): 0 / 161

**Shoreform Change:** -251 (Bluff-backed Beach)

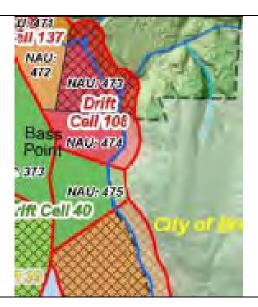
Critical Areas: None/Unknown

Land Use: Urban Low-Density Residential; Port of Tracyton; City of Bremerton Water

**Known Cultural and Historic Resources:** 

Reference to a mythological place associated with a rock outcrop, and two landform references to

a cove and a promontory.



Central I	Central Puget Sound Drift Cell 108 (SE Dyes Inlet)									
NAU#	Dominant Process (DP)	DP Stressors	Controlling Factors (CF)	CF Stressors	Prioritization Recommendations					
474(city)	Sediment Source/Transport	Armoring	Substrate		Enhance & Create					
473	Fluvial Deposition	Pilings Groins Armoring	Frequency of Disturbance	Pilings	Enhance & Create & Restore Site Processes					
472	Fluvial Deposition		Water Quality		Enhance					

Central Puget Sound Drift Cell 137 (East Dyes Inlet)

**Drift Cell Disturbance Score: High (3)** 

Length (miles): 4.51 % Armored: 57%

Geomorphic Type: Open Shore/Embayment

Fluvial Influences (PSNERP #s): 40229, 40179, 40213, 40181, 40178, 40141, 40172,

40174(Barker), 40172, 40160, 42201, 40156

Terrestrial Veg: Closed Canopy-21.50%, Non-forest-61.60%, Other Natural Veg-16.90%, Noxious-

Knotweed, Tansy

**Marine Veg:** Kelp (patchy), Eelgrass (patchy), Salt Marsh fringe (patchy and continuous)

Overhanging Veg: 0-25%

Public Access: 2 Undeveloped beach access; 1 Port (Port of Tracyton) 1 Park

**Current Population Est: 388** 

**Future Build-out Population Est: 1193** 

% of Total Parcels in Drift Cell Vacant/Underutilized: 46%

**Priority Species/Habitat:** Area of Ecological Significance, Surf Smelt, Sand Lance, Chinook, Chum, Coho, Steelhead, Bald Eagle, Waterfowl Concentrations, Estuarine Zone, Hardshell clam, Subtidal Hardshell clam

Historic Marsh (area sq ft)/Channel Loss (length ft): 210,407 / 1,019

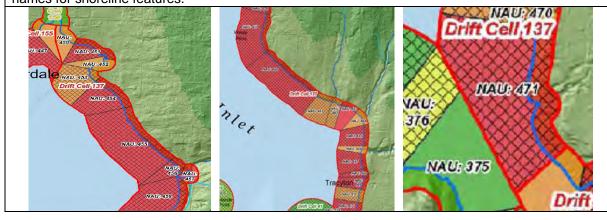
**Shoreform Change:** -391 (Barrier Beach)

Critical Areas: Cat. 1 and 2 CARA, Mod. and High Geologic Hazard (patchy), Frequently Flooded

Area, Wetland, Stream(F)

**Land Use:** Urban Low-Density Residential, Rural Residential, Port of Tracyton, Port of Silverdale, City of Bremerton Water, Silverdale Water District No.16; 305(b) Waters of Concern; All Prohibited Shellfish Harvest Areas, except at Windy Point (NAUs 458-459-Conditionally Approved)

**Known Cultural and Historic Resources:** A landform referent to a promontory and two place names for shoreline features.



Central Puget Sound Drift			ell 137 (East Dyes Inlet)		
NAU	Dominant	DP	Controlling	CF Stressors	Prioritization
#	Process (DP)	Stressors	Factors (CF)	01 011033013	Recommendations
	Fluvial	Pilings		Overhang.	Enhance & Create
471	Deposition	Groins	Substrate/Light	Structures	& Restore Site
	Deposition	Armoring		Floats & Docks	Processes
470	Sediment	Pilings	Frequency of	Pilings	Enhance & Restore
470	Source/Transport		Disturbance	Fillings	Site Processes
		Pilings	Wave Energy	Pilings	Enhance & Create
469		Armoring	& Restore Site		
		Armoring	(open)	Annoning	Processes
468	Wave Deposition	Pilings	Wave Energy	Pilings	Enhance & Create

Cent	ral Puget Sound	Drift Cell '	137 (East Dyes	Inlet)	
NAU	Dominant	DP	Controlling	CF Stressors	Prioritization
#	Process (DP)	Stressors	Factors (CF)		Recommendations
		Groins Armoring	(open)	Armoring	& Restore Site Processes
467	Sediment	Pilings Groins	Wave Energy	Pilings	Enhance & Create & Restore Site
	Source/Transport	Armoring	(open)	Armoring	Processes
466	Fluvial Deposition	Armoring	Substrate		Enhance
465	Sediment Source/Transport	Armoring Boat Launches	Substrate		Enhance & Create & Restore Site Processes
464	Fluvial Deposition		Substrate		Enhance
463	Sediment Source/Transport	Armoring Boat Launches	Substrate		Enhance & Create
462	Fluvial Deposition	Armoring	Substrate		Enhance & Restore Site Processes
461	Sediment Source/Transport	Pilings Armoring	Wave Energy (open)	Pilings Armoring	Enhance & Restore Site Processes
460	Sediment Source/Transport	Pilings Groins Armoring Boat Launches	Wave Energy (open)	Pilings Armoring	Enhance & Create & Restore Site Processes
459	Wave Deposition	Pilings Groins Armoring	Substrate		Enhance & Create & Restore Site Processes
458	Sediment Source/Transport	Pilings Armoring	Frequency of Disturbance	Pilings	Enhance & Create & Restore Site Processes
457	Tidal Erosion/Wave Deposition	Armoring	Light	Floats & Docks	Enhance & Create
456	Wave Deposition	Pilings Groins Armoring	Wave Energy (open)	Pilings Armoring	Enhance & Create & Restore Site Processes
455	Sediment Source/Transport	Pilings Groins Armoring Boat Launches	Substrate		Enhance & Create & Restore Site Processes
454	Wave Deposition	Pilings Armoring	Substrate		Enhance & Create & Restore Site Processes
453	Wave Deposition	Pilings Armoring	Wave Energy (open)	Pilings	Enhance & Restore Site Processes
452	Wave Deposition/Tidal Erosion	Pilings Armoring	Frequency of Disturbance	Pilings	Enhance
451	Wave Deposition/Tidal Erosion	Pilings Armoring	Light	Overhang. Structures Floats & Docks	Enhance & Create & Restore Site Processes

Centi	ral Puget Sound	Drift Cell 1	137 (East Dyes I	nlet)	
NAU #	Dominant Process (DP)	DP Stressors	Controlling Factors (CF)	Prioritization Recommendations	
450	Tidal Erosion/Wave Deposition	Armoring	Water Quality		Enhance

Central Puget Sound Drift Cell 156 (Clear Creek Estuary)

**Drift Cell Disturbance Score:** Medium (2)

Length (miles): 0.47 % Armored: 2.8%

Geomorphic Type: Embayment

Fluvial Influences (PSNERP #s): 40607

Terrestrial Veg: Closed Canopy-21.07%, Non-forest-46.45%, Other Natural Veg-32.48%;

Noxious- Knotweed, Tansy

Marine Veg: Salt Marsh fringe (continuous)

Overhanging Veg: 50-75%
Public Access: 1 ROW; 1 Park
Current Population Est: 0

**Future Build-out Population Est:** 0

**% of Total Parcels in Drift Cell Vacant/Underutilized:** 0% Residential, 36% Commercial **Priority Species/Habitat:** Area of Ecological Significance, Chinook, Chum, Coho, Steelhead,

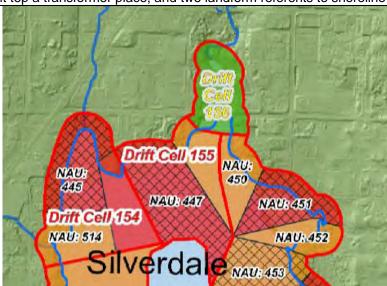
Bald Eagle, Waterfowl Concentrations,

Historic Marsh (area sq.ft.) /Channel Loss (length ft): 16,019 / 0'

**Shoreform Change:** -595 (Barrier Estuary)

Critical Areas: Cat.2 CARA, Frequently Flooded Area

Land Use: Urban Medium/High-Density Residential, Urban High-Intensity, Commercial/Mixed Use, Port of Silverdale, Silverdale Water District No.16; Prohibited Shellfish Harvest Area Known Cultural and Historic Resources: Village site referent at head of Dyes Inlet, with associated fishing, clamming, hunting, and huckleberry collecting activities, herring fishing activity referent, referent top a transformer place, and two landform referents to shoreline features.



Centra	Puget Sound	Drift Cell 156 (	Clear Creek Es	tuary)	
NAU#	Dominant Process (DP)	DP Stressors	Controlling Factors (CF)	CF Stressors	Prioritization Recommendations
449	Tidal Erosion/Wave Dep.	Armoring	Water Quality	Water Quality	Protect & Conserve & Restore

Central Puget Sound Drift Cell 155 (Silverdale)

**Drift Cell Disturbance Score:** High (3)

Length (miles): 0.23 % Armored: 41%

**Geomorphic Type:** Open Shore/ Embayment **Fluvial Influences (PSNERP #s):** 40607, 40159

Terrestrial Veg: Closed Canopy-7.38%, Non-forest-36.75%, Other Natural Veg-55.87%;

Noxious- Knotweed

Marine Veg: Salt Marsh fringe (patchy)

Overhanging Veg: 0-25% Public Access: 1 Park Current Population Est: 0

**Future Build-out Population Est:** 0

% of Total Parcels in Drift Cell Vacant/Underutilized: 0%

Priority Species/Habitat: Area of Ecological Significance, Waterfowl Concentration

Historic Marsh (area sq ft)/Channel Loss (length ft): 160,658 / 0

**Shoreform Change:** 0

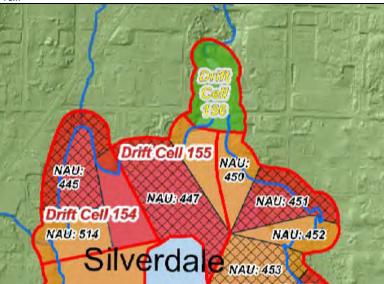
Critical Areas: Frequently Flooded Area

Land Use: Urban High-Intensity Commercial/Mixed Use, Port of Silverdale, Leaking Underground

Storage Tank, Silverdale Water District No.16; Prohibited Shellfish Harvest Area

**Known Cultural and Historic Resources:** Village site referent at head of Dyes Inlet, with associated fishing, clamming, hunting, and huckleberry collecting activities, and a landform referent to a small bay, to a transformer place, and two landform referents to shoreline features;

Mosquito Fleet Trail



Centra	Central Puget Sound Drift Cell 155 (Silverdale)									
NAU #	Dominant	DP	Controlling	CF	Prioritization					
IIAO #	Process (DP)	Stressors	Factors (CF)	Stressors	Recommendations					
448	Wave Deposition	Pilings Armoring	Frequency of Disturbance	Pilings	Enhance					
447	Urban Modified	Heavily Mod. Areas	Frequency of Disturbance	Pilings Heavily Mod. Areas	Enhance & Create & Restore Site Processes					

Central Puget Sound Drift Cell 154 (Old Town Silverdale)

**Drift Cell Disturbance Score:** High (3)

Length (miles): 0.58 % Armored: 97%

Geomorphic Type: Embayment

Fluvial Influences (PSNERP #s): 40159, 40024, 40154, 40162(Strawberry)

Terrestrial Veg: Closed Canopy-0%, Non-forest-100%, Other Natural Veg-0%; Noxious-

knotweed

Marine Veg: Salt Marsh fringe (patchy)

Overhanging Veg: 0-25%

Public Access: 1 view ROW; 1 beach ROW (KC tidelands)

**Current Population Est: 218** 

**Future Build-out Population Est: 218 (+0%)** 

% of Total Parcels in Drift Cell Vacant/Underutilized: 16% Residential, 22% Commercial Priority Species/Habitat: Area of Ecological Significance, Chum, Coho, Steelhead, Waterfowl

Concentration

Historic Marsh (area sq ft)/Channel Loss (length ft): 129,271 / 0

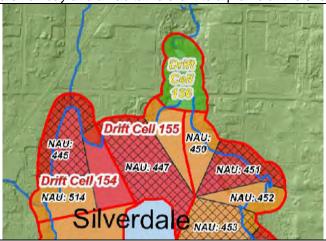
Shoreform Change: -505 (Barrier Beach), -466 (Barrier Estuary), -1128 (Open Coastal Inlet)

Critical Areas: Cat. 1 and 2 CARA,

**Land Use:** Urban High-Intensity Commercial/Mixed Use, Urban Low-Intensity Commercial Mixed Use, Port of Silverdale, Leaking Underground Storage Tank, Silverdale Water District No.16; 305(b) Waters of Concern: Prohibited Shellfish Harvest Area

**Known Cultural and Historic Resources:** 

Landform referent to a small bay and a habitat referent to a prairie at the shoreline.



Centr	Central Puget Sound Drift Cell 154 (Old Town Silverdale)								
NAU #	Dominant Process (DP)	DP Stressors	Controlling Factors (CF)	CF Stressors	Prioritization Recommendations				
446	Urban Modified	Heavily Mod. Areas	Wave Energy/Slope	Heavily Mod. Area	Enhance & Create				
445	Tidal Erosion/Fluvial Dep.	Heavily Mod. Areas Groins Armoring	Substrate		Enhance &Create & Restore Site Processes				
514	Fluvial Dep./ Wave Dep.	Armoring	Light	Overhang. Structures					

Central Puget Sound Drift Cell 152 (West Dyes Inlet)

**Drift Cell Disturbance Score**: High (3)

**Length (miles):** 1.72 **% Armored:** 91.8

**Geomorphic Type:** Open Shore (Embayment-441)

Fluvial Influences (PSNERP #s): 40162, 40170, 40167, 40173, 40140, 40619

Terrestrial Veg: Closed Canopy-9.23%, Non-forest-87.37%, Other Natural Veg-3.40%; Noxious-

Knotweed

Marine Veg: Eelgrass (patchy and continuous)

Overhanging Veg: 0-25%

Public Access: 1 Park; 2 Marina/Port (Port of Silverdale); 1 ROW beach access

**Current Population Est: 415** 

Future Build-out Population Est: 468

% of Total Parcels in Drift Cell Vacant/Underutilized: 11% Residential, 7% Commercial Priority Species/Habitat: Area of Ecological Significance, Surf Smelt, Sand Lance, Pacific

Herring (spawning), Chum, Estuarine Zone Historic Marsh/Channel Loss (%): 156,583 / 373

**Shoreform Change:** -80 (Barrier Beach) **Critical Areas:** Mod. Geologic Area (patchy)

Land Use: Urban Low-Density Residential, Urban Low-Intensity Commercial/Mixed Use, Port of Silverdale, Port of Bremerton, Silverdale Water District No.16; 305(b) Waters of Concern; north

end Prohibited and south end Conditionally Approved Shellfish Harvest Areas

**Known Cultural and Historic Resources:** Habitat referent to a prairie at the shoreline, plant collecting referent to cattails gathered at a creek mouth, and a water referent to a creek.



Centra	Central Puget Sound Drift Cell 152 (West Dyes Inlet)									
NAU#	Dominant Process (DP)	DP Stressors	Controlling Factors (CF)	CF Stressors	Prioritization Recommendation s					
444	Wave Deposition	Armoring	Frequency of Disturbance		Enhance					
443	Wave Deposition	Pilings Groins Armoring	Wave Energy	Pilings Armoring	Enhance & Create & Restore Site Processes					
442	Fluvial Dep./ Wave	Armoring	Substrate		Enhance & Create					

Centra	Central Puget Sound Drift Cell 152 (West Dyes Inlet)									
NAU#	Dominant Process (DP)	DP Stressors	Controlling Factors (CF)	CF Stressors	Prioritization Recommendation s					
	Erosion				& Restore Site Processes					
441	Fluvial Dep./Wave Dep.	Pilings Groins Armoring	Substrate		Enhance & Create & Restore Site Processes					
440	Sediment Source/Transport	Pilings Groins Armoring Boat Launch	Light	Overhang. Structures Floats & Docks	Enhance & Create & Restore Site Processes					
439	Sediment Source/Transport	Groins Armoring Boat Launch	Substrate		Enhance & Create & Restore Site Processes					

Central Puget Sound Drift Cell 54 (Chico Way)

**Drift Cell Disturbance Score:** Medium (2)

Length (miles): 0.80 % Armored: 93%

**Geomorphic Type:** Open Shore (Embayment-438)

Fluvial Influences (PSNERP #s): 40619, 40184, 40212.40025, 40026

Terrestrial Veg: Closed Canopy-17.55%, Non-forest-82.45%, Other Natural Veg-0%,

Noxious- knotweed

Overhanging Veg: 0-25%

Marine Veg: Unknown

Public Access: None

Current Population Est: 155

Future Build-out Population Est: 165

% of Total Parcels in Drift Cell Vacant/Underutilized: 10% Priority Species/Habitat: Surf Smelt, Sand Lance, Chum,

Historic Marsh/Channel Loss (%): 0 / 0

Shoreform Change: -1585 (Bluff-backed Beach)

Critical Areas: Stream (F)(NF)

Land Use: Urban Low-Density Residential, Port of Bremerton, Silverdale Water District No.16;

305(b) Waters of Concern; Conditionally Approved Shellfish Harvest Area

Known Cultural and Historic Resources: Habitat referent to crabapples and a landform

referent to gravelly beach substrate.



Centra	Central Puget Sound Drift Cell 54 (Chico Way)								
NAU#	Dominant Process (DP)	DP Stressors	Controlling Factors (CF)	CF Stressors	Prioritization Recommendations				
438	Fluvial Deposition	Armoring	Light	Overhang. Structures	Conserve & Restore & Restore Site Processes				
437	Fluvial Dep./Wave Erosion	Armoring	Substrate		Restore & Restore Site Processes				
436	Fluvial Dep./Wave Erosion	Armoring	Substrate		Conserve & Restore & Restore Site Processes				
435	Sediment Source/Transport	Armoring Boat Launches	Substrate		Restore & Restore Site Processes				

Central Puget Sound Drift Cell 90 (Chico Estuary)

**Drift Cell Disturbance Score**: High (3)

Length (miles): 1.24 % Armored: 53%

Geomorphic Type: Embayment (Open Shore-432)

Fluvial Influences (PSNERP #s): 40026, 40217, 40220, 40226, 40227, 40231, 40216(Chico),

40234

Terrestrial Veg: Closed Canopy-28%, Non-forest-60.62%, Other Natural Veg-11.37%;

Noxious- knotweed

Overhanging Veg: 25-50%

Marine Veg: Salt Marsh fringe (patchy and continuous)

Public Access: 1 ROW boat launch; 1 Undeveloped Park; 1 Undeveloped view access; 1

Undeveloped beach access **Current Population Est:** 165

**Future Build-out Population Est: 188** 

% of Total Parcels in Drift Cell Vacant/Underutilized: 13% Priority Species/Habitat: Chinook, Chum, Coho, Steelhead

Historic Marsh/Channel Loss (%): 0 / 268 Shoreform Change: -2924 (Bluff-backed Beach) Critical Areas: Cat.2 CARA, Frequently Flooded Area

**Land Use:** Urban Low-Density Residential, Rural Residential, Port of Bremerton, Erland Point Water Co.; 305(b) Waters of Concern; north end Conditionally Approved, south end Approved

Shellfish Harvest Areas

### **Known Cultural and Historic Resources:**

Landform referent to a gravelly beach and activity referent to a village near the mouth of Chico

Creek; Mosquito Fleet Trail



Centra	Central Puget Sound Drift Cell 90 (Chico Estuary)								
NAU#	Dominant Process (DP)	DP Stressors	Controlling Factors (CF)	CF Stressors	Prioritization Recommenda tions				
434	Fluvial Deposition	Pilings Armoring	Substrate		Enhance & Create & Restore Site Processes				

Centra	Central Puget Sound Drift Cell 90 (Chico Estuary)									
NAU#	Dominant Process (DP)	DP Stressors	Controlling Factors (CF)	CF Stressors	Prioritization Recommenda tions					
433	Fluvial Deposition	Groins Armoring Pilings	Frequency of Disturbance	Overhang.Structures Pilings	Enhance & Create & Restore Site Processes					
432	Wave Deposition	Groins Armoring	Substrate/Wave Energy		Enhance & Create & Restore Site Processes					
431	Tidal Erosion/Flu vial Dep.	Pilings Groins Armoring	Light	Overhang.Structures Floats & Docks	Enhance					

Central Puget Sound Drift Cell 138 (East Chico Bay)

**Drift Cell Disturbance Score:** Low (1)

**Length (miles):** 0.61 **% Armored:** 11.4%

Geomorphic Type: Embayment

Fluvial Influences (PSNERP #s): 40234, 40027, 40228

Terrestrial Veg: Closed Canopy-17.11%, Non-forest-53.14%, Other Natural Veg-29.75%

Noxious- Knotweed

Marine Veg: Salt Marsh (continuous)

Overhanging Veg: 0-25% Public Access: None Current Population Est: 55

**Future Build-out Population Est: 68** 

% of Total Parcels in Drift Cell Vacant/Underutilized: 19%

Priority Species/Habitat: None/Unknown

Historic Marsh (area sq.ft.) /Channel Loss (length ft): 211,008 / 907

**Shoreform Change:** 0

Critical Areas: Cat.2 CARA, Frequently Flooded Area

Land Use: Rural Residential, Port of Bremerton, Erland Point Water Co.; 305(b) Waters of

Concern; Approved Shellfish Harvest Area

Known Cultural and Historic Resources: Landform referent to a small lagoon.



Centra	Central Puget Sound Drift Cell 138 (East Chico Bay)						
NAU#	Dominant Process (DP)	DP Stressors	Controlling Factors (CF)	CF Stressors	Prioritization Recommendations		
430	Tidal Erosion/Wave Dep.	Pilings Armoring	Frequency of Disturbance	Pilings	Protect & Conserve & Restore & Restore Site Processes		

Central Puget Sound Drift Cell 53 (West Erlands Point)

**Drift Cell Disturbance Score:** Medium (2)

**Length (miles):** 0.23 **% Armored:** 76%

Geomorphic Type: Open Shore

Fluvial Influences (PSNERP #s): 40228

Terrestrial Veg: Closed Canopy-5.89%, Non-forest-91.14%, Other Natural Veg-2.97%,

Overhanging Veg: Unknown
Marine Veg: Unknown
Public Access: None
Current Population Est: 45

**Future Build-out Population Est:** 45 (+0%)

% of Total Parcels in Drift Cell Vacant/Underutilized: 0%

Priority Species/Habitat: None/Unknown

Historic Marsh (area sq.ft.) /Channel Loss (length ft): 0 / 0

Shoreform Change: 0
Critical Areas: None/Unknown

Land Use: Rural Residential, Port of Bremerton, Erland Point Water Co.:305(b) Waters of

Concern; Approved Shellfish Harvest Area

Known Cultural and Historic Resources: Landform referents to a small lagoon and a

promontory.



Centi	ral Puget Sound	Drift Cell 53 (West Erlands Point)				
NAU #	Dominant Process (DP)	DP Stressors	Controlling Factors (CF)	CF Stressors	Prioritization Recommendations	
429	Sediment Source/Transport	Pilings Armoring Boat Launches	Light	Overhang.Structures Floats & Docks	Conserve & Restore & Restore Site Processes	

Central Puget Sound Drift Cell 52 (Erlands Point)

**Drift Cell Disturbance Score:** High (3)

Length (miles): 0.30 % Armored: 91%

Geomorphic Type: Open Shore

Fluvial Influences (PSNERP #s): 40228, 40224, 40225

Terrestrial Veg: Closed Canopy-8.62%, Non-forest-91.38%, Other Natural Veg-0%

Overhanging Veg: 0-25%
Marine Veg: Kelp (patchy)
Public Access: None
Current Population Est: 43

Future Build-out Population Est: 43

% of Total Parcels in Drift Cell Vacant/Underutilized: 0%

Priority Species/Habitat: Surf Smelt, Sand Lance, Subtidal Hardshell clam

Historic Marsh (area sq ft)/Channel Loss (length ft): 0/0

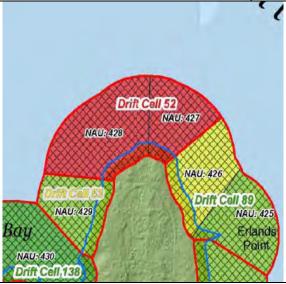
Shoreform Change: 0

Critical Areas: None/Unknown

Land Use: Rural Residential, Port of Bremerton, Erland Point Water Co.; 305(b) Waters of

Concern; Conditionally Approved Shellfish Harvest Area

**Known Cultural and Historic Resources:** Landform referent to a promontory.



Centra	Central Puget Sound Drift Cell 52 (Erlands Point)								
NAU#	Dominant Process (DP)	DP Stressors	Controlling Factors (CF)	CF Stressors	Prioritization Recommendations				
428	Sediment Source/Transport	Groins Armoring Boat Launches	Substrate		Enhance &Create &Restore Site Processes				
427	Sediment Source/Transport	Pilings Groins Armoring Boat Launches	Wave Energy	Pilings Armoring	Enhance &Create & Restore Site Processes				

Central Puget Sound Drift Cell 89 (East Erlands Point)

**Drift Cell Disturbance Score:** Low (1)

Length (miles): 0.345 % Armored: 53%

Geomorphic Type: Open Shore

Fluvial Influences (PSNERP #s): 40225,40241

Terrestrial Veg: Closed Canopy-15.23%, Non-forest-77.22%, Other Natural Veg-7.54%,

Overhanging Veg: 0-25%
Marine Veg: Eelgrass (patchy)

Public Access: None Current Population Est: 50

**Future Build-out Population Est: 53** 

% of Total Parcels in Drift Cell Vacant/Underutilized: 5%

Priority Species/Habitat: Surf Smelt, Sand Lance

Historic Marsh (area sq ft)/Channel Loss (length ft): 0.0 / 0.0

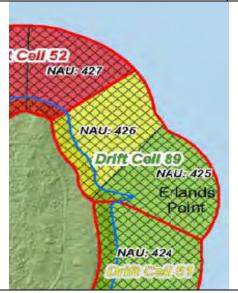
**Shoreform Change:** -337 (Barrier Beach)

Critical Areas: None/Unknown

Land Use: Rural Residential, Port of Bremerton, Erland Point Water Co.; Conditionally Approved

Shellfish Harvest Area

**Known Cultural and Historic Resources:** Landform referent to a promontory.



Centra	Central Puget Sound Drift Cell 89 (East Erlands Point)								
NAU#	Dominant Process (DP)	DP Stressors	Controlling Factors (CF)	CF Stressors	Prioritization Recommendations				
426	Wave Deposition	Pilings Armoring	Substrate		Restore &Restore Site Processes				
425	Wave Deposition	Pilings Armoring	Substrate		Conserve &Restore & Restore Site Processes				

Central Puget Sound Drift Cell 51 (South Elands Pt)

**Drift Cell Disturbance Score:** Medium (2)

**Length (miles):** 0.62 **% Armored:** 49%

Geomorphic Type: Open Shore

Fluvial Influences (PSNERP #s): 40241

Terrestrial Veg: Closed Canopy-16.39%, Non-forest-80.41%, Other Natural Veg-3.20%,

Noxious- Knotweed **Overhanging Veg:** 0-25%

**Marine Veg:** Eelgrass (patchy), Salt Marsh fringe (patchy)

Public Access: 1 Undeveloped beach access

**Current Population Est: 88** 

Future Build-out Population Est: 88

% of Total Parcels in Drift Cell Vacant/Underutilized: 0% Priority Species/Habitat: Area of Ecological Significance Historic Marsh (area sq.ft.) /Channel Loss (length ft): 0 / 0

Shoreform Change: 0 Critical Areas: None/Unknown

Land Use: Rural Residential, Port of Bremerton, Erland Point Water Co.; Conditionally Approved

Shellfish Harvest Area

Known Cultural and Historic Resources: Activity referent to a potlatch house and two landform

references to large boulders on the beach.



Centra	I Puget Sound	Drift Cell 51 (	South Erlands Pt)		
NAU	Dominant	DP	Controlling	CF	Prioritization
#	Process (DP)	Stressors	Factors (CF)	Stressors	Recommendations
424	Wave Deposition	Pilings Groins Armoring	Substrate/Wave Energy	Armoring Pilings	Conserve &Restore & Restore Site Processes

Central Puget Sound Drift Cell 140 (West Ostrich Bay \*Mostly City of Bremerton)

**Drift Cell Disturbance Score:** Medium (2)

Length (miles): 2.28 % Armored: 60%

**Geomorphic Type:** Open Shore (Embayment-423,416)

Fluvial Influences (PSNERP #s): 40247, 40244, 40142, 40252, 40145, 40279, 40280, 40285 Terrestrial Veg: Closed Canopy-31.20%, Non-forest-53.10%, Other Natural Veg-15.70%;

Noxious- Knotweed

**Marine Veg:** Salt Marsh fringe (continuous, patchy), Eelgrass (patchy)

Overhanging Veg: 0-25%

Public Access: 1 Undeveloped beach access

**Current Population Est: 73** 

Future Build-out Population Est: 85

% of Total Parcels in Drift Cell Vacant/Underutilized: 15%

Priority Species/Habitat: Area of Ecological Significance, Surf Smelt, Sand Lance, Seal and

Sea Lion Haul Out

Historic Marsh (area sq ft)/Channel Loss (length ft): 69,279 / 485 Shoreform Change: -1275 (Barrier Beach), -486 (Bluff-backed Beach)

Critical Areas: None/Unknown

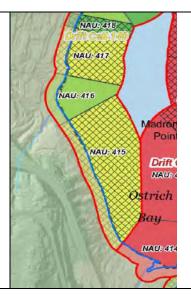
Land Use: Rural Residential, City, Port of Bremerton, Erland Point Water Co., City of Bremerton

Water

Known Cultural and Historic Resources: Artifacts; Two landform referents to promontories and

a place name referent for an area south of Elwood Point.





Centra	I Puget Sound D	Prift Cell 140 (V	Vest Ostrich Ba	ay *Mostly city)	
NAU#	Dominant	DP	Controlling	CF	Prioritization
IIAO #	Process (DP)	Stressors	Factors (CF)	Stressors	Recommendations
423	Tidal Erosion/Fluvial Deposition	Pilings Armoring	Frequency of Disturbance	Pilings	Protect & Conserve & Restore

Central Puget Sound Drift Cell 43 (Mud Bay \* NAU 385 in City of Bremerton)

**Drift Cell Disturbance Score:** Medium (2)

Length (miles): 0.72 % Armored: 37%

Geomorphic Type: Embayment/Open Shore Fluvial Influences (PSNERP #s): 40146, 40282

Terrestrial Veg: Closed Canopy-44.60%, Non-forest-45.82%, Other Natural Veg-9.58%,

Noxious- Knotweed, Tansy **Overhanging Veg:** 25-50%

**Marine Veg:** Salt Marsh fringe (continuous and patchy)

Public Access: None Current Population Est: 23

**Future Build-out Population Est: 30** 

% of Total Parcels in Drift Cell Vacant/Underutilized: 30%

**Priority Species/Habitat:** Area of Ecological Significance, Bald Eagle **Historic Marsh (area sg ft)/Channel Loss (length ft):** 0 / 147

Shoreform Change: 0 Critical Areas: None/Unknown

Land Use: City, Urban Low-Density Residential, Port of Bremerton, State Clean-up Site, City of

Bremerton Water, Rocky Point Water District 12

Known Cultural and Historic Resources: Landform referent to a promontory. A shell midden is

recorded in the drift cell.



Centra	I Puget Sound D	Drift Cell 43 (Mi	ud Bay *385 in	City of Breme	rton)
NAU#	Dominant Process (DP)	DP Stressors	Controlling Factors (CF)	CF Stressors	Prioritization Recommendations
384	Tidal Erosion	Pilings	Frequency of Disturbance	Pilings	Protect & Conserve & Restore

Central Puget Sound Drift Cell 42 (E.Mud Bay)

**Drift Cell Disturbance Score:** Low (1)

Length (miles): 1.28 % Armored: 33%

**Geomorphic Type:** Embayment (512,511); Open Shore(383,382,381); Rocky Shore (380)

Fluvial Influences (PSNERP #s): 40282, 40147, 40245

Terrestrial Veg: Closed Canopy-44.01%, Non-forest-55.92%, Other Natural Veg-0.07%,

Overhanging Veg: 0-25%

**Marine Veg:** Salt Marsh fringe (patchy), Kelp (patchy)

Public Access: None Current Population Est: 175

**Future Build-out Population Est: 273** 

% of Total Parcels in Drift Cell Vacant/Underutilized: 25%

Priority Species/Habitat: Area of Ecological Significance, Bald Eagle, Great Blue Heron

Historic Marsh (area sq ft)/Channel Loss (length ft): 0.0 / 0.0

Shoreform Change: 0

Critical Areas: Cat.2 CARA, Mod. Geological Hazard

Land Use: Urban Low-Density Residential, Port of Bremerton, Rocky Point Water District No.12

Known Cultural and Historic Resources: Artifacts; Landform referent to a promontory.



Centr	Central Puget Sound Drift Cell 42 (E.Mud Bay)								
NAU	Dominant Process	DP	Controlling	CF	Prioritization				
#	(DP)	Stressors	Factors (CF)	Stressors	Recommendations				
512	Tidal Erosion	Armoring	Substrate		Protect & Conserve &				
312	ridai Erosiori	Annoning	Substrate		Restore				
383	Sediment	Pilings	Light	Overhang.	Conserve & Restore				

Centr	Central Puget Sound Drift Cell 42 (E.Mud Bay)								
NAU #	Dominant Process (DP)	DP Stressors	Controlling Factors (CF)	CF Stressors	Prioritization Recommendations				
	Source/Transport	Armoring Boat Launches		Structure Floats & Docks					
511	Wave Deposition/Tidal Erosion	Armoring	Frequency of Disturbance	Overhang. Structure	Conserve & Restore				
382	Wave Deposition		Substrate		Protect & Conserve & Restore				
381	Wave Deposition	Armoring	Substrate		Conserve & Restore & Restore Site Processes				
380	Wave Deposition/Transport	Pilings Groins Armoring	Light	Overhang. Structure Floats & Docks	Restore & Restore Site Processes				

Central Puget Sound Drift Cell 41 (Rocky Point)

**Drift Cell Disturbance Score:** Low (1)

Length (miles): 0.99 % Armored: 80%

**Geomorphic Type:** Rocky Shoreline (Embayment-374) **Fluvial Influences (PSNERP #s):** 40623, 40235, 40237

Terrestrial Veg: Closed Canopy-35.71%, Non-forest-62.68%, Other Natural Veg-1.60%,

Noxious- Knotweed **Overhanging Veg:** 0-25%

Marine Veg: Kelp (continuous, patchy), Salt Marsh fringe (patchy)

Public Access: None Current Population Est: 170

Future Build-out Population Est: 258

ruture build-out ropulation Est. 200

% of Total Parcels in Drift Cell Vacant/Underutilized: 22%

Priority Species/Habitat: Area of Ecological Significance, Surf Smelt, Sand Lance, Bald Eagle,

Great Blue Heron

Historic Marsh (area sq ft)/Channel Loss (length ft): 0 / 42

Shoreform Change: 0

Critical Areas: Cat.2 CARA, Mod. Geological Hazard

Land Use: Urban Low-Density Residential, Port of Bremerton, Rocky Point Water District No.12;

305(b) Waters of Concern

**Known Cultural and Historic Resources:** Mythological referents to a battle represented by rock

outcrops. A shell midden archaeological site is recorded in the drift cell.



Centra	Central Puget Sound Drift Cell 41 (Rocky Point)								
NAU#	Dominant Process (DP)	DP Stressors	Controlling Factors (CF)	CF Stressors	Prioritization Recommendations				
379	Wave Deposition/Trans port	Pilings Armoring Boat Launches	Frequency of Disturbance	Overhanging Structures	Conserve & Restore & Restore Site Processes				
378	Wave Deposition/Trans port	Groins Armoring	Substrate		Conserve & Restore & Restore Site Processes				
377	Wave Deposition/Trans	Armoring Boat	Wave Energy/FOD		Protect &Conserve & Restore & Restore				

Centra	Central Puget Sound Drift Cell 41 (Rocky Point)								
NAU#	Dominant Process (DP)	DP Stressors	Controlling Factors (CF)	CF Stressors	Prioritization Recommendations				
	port	Launches			Site Processes				
376	Wave Deposition/Trans port	Pilings Armoring Boat Launches	Wave Energy	Pilings	Restore & Restore Site Processes				
375	Transport	Armoring	Water Quality		Protect & Conserve & Restore				
374	Wave,Tidal Erosion/ Fluvial Dep.	Pilings Armoring	Substrate		Restore & Restore Site Processes				

Central Puget Sound Drift Cell 40 (Bass Point)

**Drift Cell Disturbance Score:** Low (1)

Length (miles): 0.17 % Armored: 6%

Geomorphic Type: Rocky Shoreline

Fluvial Influences (PSNERP #s): 40237, 40246

Terrestrial Veg: Closed Canopy-28.41%, Non-forest-71.59%, Other Natural Veg-0%,

Noxious- Knotweed Overhanging Veg: 0-25%

Marine Veg: Kelp (continuous)

Public Access: 1 Undeveloped beach access

**Current Population Est: 10** 

**Future Build-out Population Est: 15** 

% of Total Parcels in Drift Cell Vacant/Underutilized: 20%

Priority Species/Habitat: Area of Ecological Significance, Surf Smelt, Sand Lance, Bald Eagle,

Waterfowl Concentration, Great Blue Heron

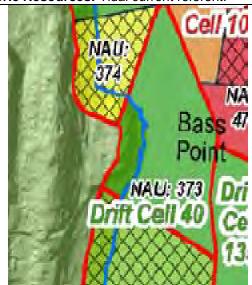
Historic Marsh (area sq.ft.) /Channel Loss (length ft): 0.0 / 0.0

Shoreform Change: 0

Critical Areas: Mod. Geologic Hazard Area

Land Use: Urban Low-Density Residential, Port of Bremerton, Rocky Point Water District No. 12

Known Cultural and Historic Resources: Tidal current referent.



Centra	Central Puget Sound Drift Cell 40 (Bass Point)								
NAU#	Dominant Process (DP)	DP Stressors	Controlling Factors (CF)	CF Stressors	Prioritization Recommendations				
373	Sediment Transport	Armoring Boat Launch	Light	Floats/Docks	Protect & Conserve & Restore				

Central Puget Sound Drift Cell 39 (East Rocky Point)

**Drift Cell Score:** Medium (2) **Length (miles):** 0.87 **% Armored:** 36%

Geomorphic Type: Open Shore

Fluvial Influences (PSNERP #s): 40246,40249, 40022

Terrestrial Veg: Closed Canopy-14.22%, Non-forest-63.42%, Other Natural Veg-22.36%,

Overhanging Veg: 0-25%

Marine Veg: Kelp (patchy), Salt Marsh (patchy)

Public Access: None Current Population Est: 40

Future Build-out Population Est: 400

% of Total Parcels in Drift Cell Vacant/Underutilized: 64%

Priority Species/Habitat: Area of Ecological Significance, Bald Eagle, Waterfowl Concentration,

Geoduck

Historic Marsh (area sq ft)/Channel Loss (length ft): 88,834 / 0

**Shoreform Change:** 0 **Critical Areas:** Cat.2 CARA

Land Use: Urban Low-Density Residential, Port of Bremerton, Rocky Point Water District No. 12

Known Cultural and Historic Resources: None/Unknown



Centra	Central Puget Sound Drift Cell 39 (East Rocky Point)				
NAU#	Dominant	DP	Controlling	CF	Prioritization
	Process (DP)	Stressors	Factors (CF)	Stressors	Recommendations
372	Wave Deposition	Pilings Groins Armoring	Substrate		Conserve & Restore & Restore Site Processes

Central Puget Sound Drift Cell 85 (North Yacht Club)

**Drift Cell Disturbance Score:** Medium (2)

Length (miles): 0.18 % Armored: 74%

Geomorphic Type: Open Shore

Fluvial Influences (PSNERP #s): 40022, 40263

Terrestrial Veg: Closed Canopy-0.69%, Non-forest-97.20%, Other Natural Veg-2.21%,

Overhanging Veg: 0-25%

Marine Veg: Eelgrass (patchy)

Public Access: 1 Undeveloped beach access (KC Tidelands)

**Current Population Est: 20** 

**Future Build-out Population Est: 80** 

% of Total Parcels in Drift Cell Vacant/Underutilized: 67% Priority Species/Habitat: Bald Eagle, Waterfowl Concentration Historic Marsh (area sq ft)/Channel Loss (length ft): 5135 / 0

Shoreform Change: 0

Critical Areas: None/Unknown

Land Use: Urban Low-Density Residential, Port of Bremerton, Leaking Underground Storage

Tank, Rocky Point Water District No.12

Known Cultural and Historic Resources: None/Unknown



Centra	Puget Sound	Drift Cell 85 (North Yacht Club)			
NAU#	Dominant Process (DP)	DP Stressors	Controlling Factors (CF)	CF Stressors	Prioritization Recommendations
371	Sediment Source/Transport	Pilings Armoring Boat Launches	Substrate		Conserve & Restore & Restore Site Processes

Centra	Central Puget Sound Drift Cell 38 (Phinney Bay)						
NAU#	Dominant Process (DP)	DP Stressors	Controlling Factors (CF)	CF Stressors	Prioritization Recommendations		
370	Sediment Source / Transport	Armoring Boat Launches Marinas	Substrate		Conserve & Restore		
369	Tidal Erosion	Pilings Armoring	Water Quality		Protect & Conserve & Restore		
368	Fluvial Deposition	Pilings Armoring	Light	Floats & Docks	Conserve & Restore & Restore Site Processes		
367	Fluvial Deposition	Pilings Armoring	Water Quality	Water Quality	Conserve & Restore & Restore Site Processes		

Central Puget Sound Drift Cell 34 (Sinclair Inlet-A \*portions in City of Bremerton)

**Drift Cell Disturbance Score:** High (3)

Length (miles): 16.86 % Armored: 42%

**Geomorphic Type:** Embayment

Fluvial Influences (PSNERP #s): 40319, 40329

Terrestrial Veg: Closed Canopy-7.28%, Non-forest-79.12%, Other Natural Veg-13.60%, Noxious-

Poison Hemlock, Giant Hogweed, Knotweed

Overhanging Veg: 0-25% Marine Veg: Unknown

Public Access: 1 Park (view only?)
Current Population Est: 323

**Future Build-out Population Est: 723** 

% of Total Parcels in Drift Cell Vacant/Underutilized: 27% Residential, 14% Commercial

**Priority Species/Habitat:** Seabird Colony (x2), Caspian Tern, Purple Martin **Historic Marsh (area sq ft)/Channel Loss (length ft):** 224,941 / 1518

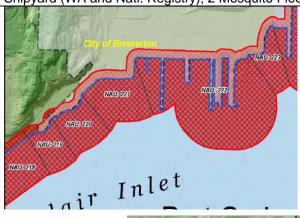
Shoreform Change: -4197 (Barrier Beach), -275 (Barrier Estuary), -15321 (Bluff-backed Beach),

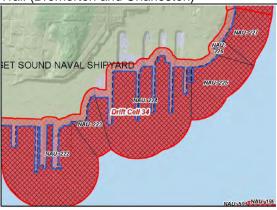
-21605 (Open Coastal Inlet), -5483 (Rocky Platform)

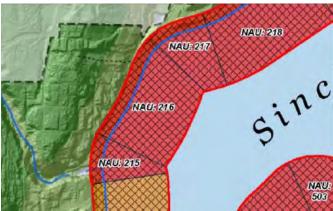
Critical Areas: Cat.2 CARA, Mod. Geologic Hazard, Critical Drainage Area

**Land Use:** City, Federal, Urban High-Intensity Commercial/Mixed Use, Urban Medium/High Density Residential, Port of Bremerton, Leaking Underground Storage Tank (x3), State Clean-up Site (x6), Federal (Superfund)Clean-up Site (x1), Navy (PSNS) Water, City of Bremerton Water; 305(b) Waters of Concern, Cat. 4b; 303(d)

Known Cultural and Historic Resources: Artifacts; Historical Debris; Place name referent to a locality now in the Puget Sound Naval Shipyard and two water referents to creeks flowing into Sinclair Inlet. Three archaeological sites are recorded in the drift cell; Puget Sound Naval Shipyard (WA and Natl. Registry); 2 Mosquito Fleet Trail (Bremerton and Charleston)







Centra	Central Puget Sound Drift Cell 34 (Sinclair Inlet-A *portions in City of Bremerton)					
NAU#	Dominant	DP	Controlling	CF	Prioritization	
IIAO #	Process (DP)	Stressors	Factors (CF)	Stressors	Recommendations	
219	Urban Modified	Heavily Mod. Area	Substrate		Enhance & Create & Restore Site	
		71100			Processes	
		Heavily Mod. Area	Wave Energy	Heavily Mod.	Enhance & Create	
218	Urban Modified			Area	& Restore Site	
				Armoring	Processes	
					Enhance & Create	
217	Fluvial Deposition	Armoring	Substrate		& Restore Site	
					Processes	
		Heavily Mod.		Heavily Mod.	Enhance & Create	
216	Urban Modified	Area	Wave Energy	Area	& Restore Site	
		Armoring		Armoring	Processes	
					Enhance & Create	
215	Fluvial Deposition	Armoring	Substrate		& Restore Site	
					Processes	

### 3.2.2 Freshwater Shoreline

## 3.2.2.1 Island Lake

ISLAND LAKE PSNERP Watershed # 40696 PHYSICAL ENVIRONMENT						
Water Flow Processes		Water Quality	Riparian Habitat			
Landscape (Watershed)	Site (Shoreline Jurisdiction)	Kitsap County Health District	Vegetation, LWD, Soils, etc.			
Delivery: Importance: Low Impairment: High Synthesis: Least Impact to Processes 1 Surface Storage: Importance: Moderate-High Impairment: High Synthesis: Restoration 2 Groundwater Recharge: Importance: Low Impairment: High Synthesis: Least Impact to Processes 1 Groundwater Discharge: Importance: High Impairment: High Synthesis: Restoration Water Flow Synthesis: Importance: Moderate Impairment: High Synthesis: Restoration- Least Impact 1	- Surrounding aquifer has not recharged in recent years, possibly due to a lack of stormwater infiltration (Haring, 2000)	- 2009: failed 2 e.coli tests  - Mesotrophic classification  - Swimmers Itch incidents increasing	- North and south ends of lake are mostly wooded (aerials)  - Barker Creek headwaters at south end is channelized through the church camp and has little/no riparian cover  - East and west ends of the County Park offer little/no riparian cover (lawns, some shrubs)			

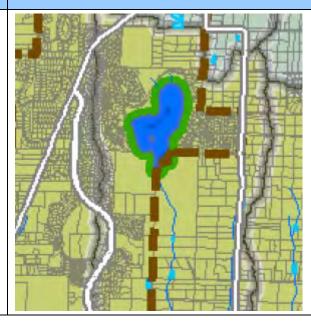
ISLAND LAKE PSNERP Watershed # 40696 BIOLOGICAL RESOURCES						
Salmonids	Salmonids Species Noxious/Invasive Species Other Designations					
Known Present Known Present Known Present Non-regulatory						
- Unknown	- Bald Eagle (1)	- None/Unknown	- None			

ISLAND LAKE PSNERP Watershed # 40696 LAND USE (BUILD ENVIRONMENT)							
Land Use	Watershed Land Cover	Publicly Owned Lands	Critical Areas	Modifications & Utilities			
Comprehensive Plan Designations	PSNERP (Watersheds)		Regulated	Shoreline Jurisdiction Only			
Landscape (watershed): - Urban Low Density Residential - Public Facility - Urban Med/High Density Residential - Urban Low Intensity Commercial/Mixed Use - Rural Residential  Site (shoreline jurisdiction): - Urban Low Density Residential - Public Facility  Residential Vacant/Underutilized	40696 Area: 2527 Stream Miles: 15 Drains to Drift Cell #: 137 Pasture: 24 Scrub/Shrub: 43 Grassland: 60 Wetland: 54 Deciduous: 180 Evergreen: 569 Mixed: 379 Total Forested: 1128 45.00% Total Impervious: 1190 47.00%	- Island Lake County Park (23 acres w/swimming, fishing, picnic shelters, playground and community center - closed OctMarch)	- Cat.1 CARA (entire)  - Moderate Geologic Hazard (northwest)  - Critical Drainage Area  - Class One Wildlife Habitat Conservation Area  - Lake	- SFRs on the east and west sides of the lake; 20+ floats/overwater structures  - Christa camp at south end with large pier/float  - Bare shoreline along portions of County Park  - Port of Brownsville; Port of Silverdale (SW shore)  - Silverdale Water District No. 16 (west); Island Lake Water Co. (east)			

# ISLAND LAKE PSNERP Watershed # 40696 RECOMMENDATIONS

**JURISDICTION MAP** 

- Water Flow Management :
  - Delivery: Least Impact to Processes
  - Storage: Re-establish natural hydrology in wetlands by plugging ditches that drain wetlands and restore natural outlet and native vegetation to slow water; remove any floodplain fill
  - Groundwater Recharge: Least Impact to Processes
  - Groundwater Discharge: Reduce pumpage levels in areas that are important recharge areas and restore natural discharge patterns by plugging/removing ditches and fill



### 3.2.2.2 Chico Creek

CHICO CREEK PSNERP Water PHYSICAL ENVIRONMENT	CHICO CREEK PSNERP Watershed # 40216 PHYSICAL ENVIRONMENT						
Water Flow Processes		Water Quality	Riparian Habitat				
Landscape (Watersheds)	Site (Shoreline Jurisdiction)	Kitsap County Health District	Vegetation, LWD, Soils, etc.				
Delivery: Importance: Moderate / Moderate-High / Modeate / Moderate-High / Moderate-High / Moderate-High / Moderate-High / Impairment: High / Moderate-High / High / Moderate-High / High / Moderate-High / Low / Moderate / Low Synthesis: Restoration-Least Impact 1 / Restoration-Least Impact 1 / Restoration-Least Impact 2 / Protection 2 / Restoration / Protection 2 Surface Storage: Importance: Moderate / Moderate / Moderate - High / Moderate - High / Moderate - High / High	- From Kitsap Golf and Country Club: Min 1.9cfs (1996); Max 500 cfs (1995); Mean Annual est. 26 cfs (Chico Alt. Futures, 2002)  - Summer low flows with potential for drying up, inhibiting fish passage and life stages; no further consumptive use  - 100 yr. Floodplain (and Channel Migration Zone?) located within 200' jurisdiction	- Improving long term trend; stationary short-term trend  - Meeting water quality standards for fecal coliform; no health advisory  - 305(b) Below Northlake Way: Temp(5), DO(5), FC(1), pH(1); Above Northlake Way: FC(1), pH(1), DO(5)  - 303(d): Temperature and DO  - Water quality likely affected by highway runoff (SR3 and Chico Way)	- Poor LWD and pool habitat in the channelized section (Haring, 2000)  - Upstream of railroad is generally good habitat (LWD, pools)  - Gravels present, though compacted in areas with fine sediments; also advanced outwash near upstream-most portion of jurisdiction  - Riparian conditions generally poor from mouth to Kitsap Golf and Country Club (KGCC) (encroachment, lack of vegetation); newly planted through KGCC; fair/poor from KGCC to railroad; good/excellent above railroad				

CHICO CREEK PSNERP Wat PHYSICAL ENVIRONMENT	ershed # 40216		
Water Flow Processes		Water Quality	Riparian Habitat
Landscape (Watersheds)	Site (Shoreline Jurisdiction)	Kitsap County Health District	Vegetation, LWD, Soils, etc.
Moderate / Moderate-High Impairment: High / Moderate- High / High / Moderate-High / Low / Low / Low Synthesis: Restoration 2 / Restoration 1 / Restoration 2 / Restoration 1 / Protection 1 / Protection 3 / Protection 2			
Groundwater Discharge: Importance: Moderate-High / Moderate-High / High / Moderate- High / Moderate-High / Low / Low			
Impairment: High / Moderate- High / High / Moderate / Low / Moderate-High / Low Synthesis: Restoration 2 / Restoration 2X / Restoration / Protection 2-Restoration / Protection 2 / Least Impact 2 / Conservation 1			
Water Flow Synthesis: Importance: Moderate / Moderate-High / Moderate-High / Moderate-High / Moderate-High / Moderate / Low Impairment: High / Moderate-			
High / High / Moderate-High / Low / Moderate / Low Synthesis: Restoration-Least Impact 1 / Restoration 2X / Restoration 2 / Restoration 2X / Protection 2 / Protection 3-Restoration / Conservation 1			

#### CHICO CREEK PSNERP Watershed # 40216 **BIOLOGICAL RESOURCES Noxious/Invasive Species Other Designations** Salmonids **Species Known Present Known Present Known Present** Non-regulatory - Area of Ecological Significance - Cutthroat - Osprey (2) - Knotweed - Chum - Tansy - Coho - Watershed: Knotweed, Tansy, Giant Hogweed - Steelhead (1)

Land Use	Watershed Land Cover	Publicly Owned Lands	Critical Areas	Modifications & Utilities
Comprehensive Plan Designations	PSNERP (Watersheds)		Regulated	Shoreline Jurisdiction Only
Landscape (watershed): - Urban Reserve - Mineral Resource (?) - Rural Residential - Rural Wooded -Rural Protection - Urban Low-Density Residential - Public Facility - City - Military - Rural Commercial	Area: 10424 Stream Miles: 52 Drains to Drift Cell #: 90 Pasture: 7 Scrub/Shrub: 1205 Grassland: 206 Wetland: 195 Deciduous: 345 Evergreen: 6030 Mixed: 999	- Erlands Point Preserve (35 acres designated for riparian habitat)  - Chico Way Salmon Viewing Park (4.5 acres above Golf Club Hill Rd. designated as riparian habitat and passive recreation and education)	- Cat.1 CARA up to Chico Way crossing; Cat.2 CARA upstream  - Frequently Flooded Area  - Moderate Geologic Hazard (upper)  - Class 1 and 2 Wildlife Habitat Conservation Area  - Stream (S)(F)	- Culverts at Kittyhawk Drive and SR3 are velocity barriers at high flows  - DOT Trash Rack at RM 0.3  - Box culvert at Golf Club Hill Road and associated weirs are barriers at low flows  - Channelized within rip- rap from mouth up to
Site (shoreline jurisdiction): - Rural Residential - Public Facility - Rural Commercial - Rural Wooded  Residential Vacant/Underutilized Parcels: 20%  Commercial Vacant/Underutilized Parcels: 2%	Total Forested: 7374 71.00% Total Impervious: 1014 10.00%			Kitsap Golf and Country Club - SFRs

# CHICO CREEK PSNERP Watershed # 40216 RECOMMENDATIONS

- Implement LID
- Reduce impacts of road crossings: Kitty Hawk Drive, SR3, Golf Club Hill Road,
- Removal of DOT trash rack after bridges in place
- Improve riparian and channel conditions below railroad crossing
- Continue creating off-channel habitat for salmonid rearing and resting
- Implement recommendations of the Chico Creek Alternative Futures Plan
- Water Flow Management:
  - Delivery: Lower- re-establish natural cover or use other green infrastructure measures; Upper- For new development, protect forest cover through clustering of structures, roads, utilities and limit clearing to approximately 35% of a site
  - Storage: Lower- Re-establish natural hydrology by plugging ditches
    that drain wetlands and restore natural outlet and native vegetation
    to slow water; re-establish overbank flooding by raising incised
    channel and remove floodplain fill; Upper: Protect and maintain
    existing condition by preventing development in floodplains or
    depressional wetlands and limit sediment transport into
    depressional wetlands by maintaining adequate buffers.
  - Groundwater Recharge: Lower- Avoid/minimize impacts to recharge areas through clustering and provide native cover on balance of site to facilitate infiltration. Existing urban development can be retrofitted using green infrastructure measures such as permeable pavement or rain gardens; Upper- Locate higherintensity development in areas with lower permeability. Otherwise, select land use activities that minimize the use of impervious surfaces. This includes agriculture and clustered low-density residential development.
  - Groundwater Discharge: Lower- Reduce pumpage levels in areas that are important recharge areas and restore natural discharge patterns by plugging/removing ditches and fill; Upper- Protect and maintain discharge areas by preventing development that will permanently alter natural discharge patterns (impervious structures and surfaces).

#### **JURISDICTION MAP**



## 3.2.2.3 Kitsap Lake and Wetland

KITSAP LAKE and WETLAND PS PHYSICAL ENVIRONMENT	SNERP Watershed # 40216		
Water Flow Processes		Water Quality	Riparian Habitat
Landscape (Watershed)	Site (Shoreline Jurisdiction)	Kitsap County Health District	Vegetation, LWD, Soils, etc.
Delivery: Importance: Moderate Impairment: Moderate-High Synthesis: Restoration-Least Impact 2 Surface Storage: Importance: Moderate-High Impairment: Moderate-High Synthesis: Restoration 2X Groundwater Recharge: Importance: High Impairment: Moderate-High Synthesis: Restoration 1 Groundwater Discharge: Importance: Moderate-High Impairment: Moderate Synthesis: Protection 2-Restoration Water Flow Synthesis: Importance: Moderate-High Impairment: Moderate-High Impairment: Moderate-High Impairment: Moderate-High Impairment: Moderate-High Impairment: Moderate-High Synthesis: Restoration 2X	- 250 acres in area - Max. depth 29 ft. (average 18 ft.) - 2.7 miles of shoreline - associated wetland at the south end of the lake near the park	- Camp McKean (north of jurisdiction): Toxic Algae Bloom Advisory (microcystin) - Mesotrophic - Swimmers Itch - Park closed during summer 2009 (starting mid-July) - 305(b): Total Phosphorus (3), FC (5) - 303(d): FC	<ul> <li>Much of the lakeside riparian vegetation has been replaced with lawns and landscaping.</li> <li>Soils: Peat, Lacustrine, Till. Jurisdiction surrounded by bedrock</li> <li>Stream, lake and wetlands provide "prime" spawning and rearing habitat</li> </ul>

KITSAP LAKE and WETLAND BIOLOGICAL RESOURCES	PSNERP Watershed # 40216		
Salmonids	Species	Noxious/Invasive Species	Other Designations
Known Present	Known Present	Known Present	Non-regulatory
- Coho - Steelhead (1)	- Unknown	<ul><li>None</li><li>Watershed: Knotweed, Tansy, Giant Hogweed</li><li>planted trout and warm-water game fish</li></ul>	- Class B Refugia

#### KITSAP LAKE and WETLAND PSNERP Watershed # 40216 LAND USE (BUILD ENVIRONMENT) **Publicly Owned Lands Critical Areas** Modifications & Utilities Land Use **Watershed Land Cover Comprehensive Plan PSNERP** (Watersheds) Regulated **Shoreline Jurisdiction Designations** Only Landscape (watershed): 40216 - Kitsap Lake Park - Cat.2 CARA - Shoreline is heavily (operated by city of developed with SFRs, - Urban Reserve Bremerton), 34 acres, boat many with bulkheads - Mineral Resource(?) Area: 10424 - Frequently Flooded Area launch, pier, picnic area - Rural Residential Stream Miles: 52 - City of Bremerton Water - Rural Wooded Drains to Drift Cell #: 90 - Moderate Geologic Hazard (west side of lake) - Rural Protection Pasture: 7 - State Clean-Up Site - Urban Low-Density Scrub/Shrub: 1205 Residential - Moderate Geologic Grassland: 206 - Public Facility Hazard (west side of lake) Wetland: 195 - City - Wetland Deciduous: 345 - Military - Rural Commercial Evergreen: 6030 - Lake Mixed: 999 Site (shoreline jurisdiction): Total Forested: 7374 - Class 1 Wildlife Habitat - Urban Reserve 71.00% Conservation Area - Mineral Resource(?) Total Impervious: 1014 10.00% Residential Vacant/Underutilized Parcels: 26%

# KITSAP LAKE and WETLAND PSNERP Watershed # 40216 RECOMMENDATIONS

**JURISDICTION MAP** 

- >Implement LID; retro-fit BMPs to existing development
- >Reduce impacts of road crossings
- >Develop and implement a short-term LWD strategy in Kitsap Creek, up to the railroad crossing
- >Water Flow Management:
  - Delivery: Re-establish natural cover or use other green infrastructure measures
  - Storage: Re-establish natural hydrology by plugging ditches that drain wetlands and restore natural outlets and native vegetation to slow water; re-establish overbank flooding by removing dikes/levees or raising incised channel. Also, remove any floodplain fill.
  - Groundwater Recharge: Avoid/minimize impacts to recharge areas through clustering and provide native cover on balance of site to facilitate infiltration. Existing urban development can be retrofitted using green infrastructure measures such as permeable pavement and rain gardens.
  - Groundwater Discharge: Protect and maintain discharge areas by preventing development that will permanently alter natural discharge patterns (impervious structures and surfaces). Other uses such as agriculture should avoid use of ditches in this area.



## 3.2.2.4 Chico Headwaters Pond

CHICO HEADWATERS POND PSNERP Watershed # 40216 PHYSICAL ENVIRONMENT				
Water Flow Processes		Water Quality	Riparian Habitat	
Landscape (Watershed)	Site (Shoreline Jurisdiction)	Kitsap County Health District	Vegetation, LWD, Soils, etc.	
Delivery: Importance: Moderate-High Impairment: Moderate Synthesis: Protection 2- Restoration	- Surface flow primarily in the winter (Chico Alt. Futures, 2002) - Pond/Lake area over 20 acres	- None - Concern over lead from rifle range (?)	- Soil: Till and Gravels - Low modification (aerials)	
Surface Storage: Importance: Moderate Impairment: Moderate Synthesis: Protection 3- Restoration				
Groundwater Recharge: Importance: Moderate Impairment: Low Synthesis: Protection 3				
Groundwater Discharge: Importance: Low Impairment: Moderate-High Synthesis: Least Impact 2				
Water Flow Synthesis: Importance: Moderate Impairment: Moderate Synthesis: Protection 3- Restoration				

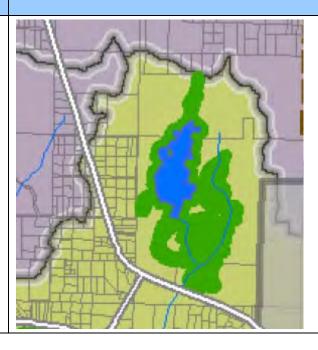
#### CHICO WETLAND PSNERP Watershed # 40216 **BIOLOGICAL RESOURCES Noxious/Invasive Species Other Designations** Salmonids **Species Known Present Known Present Known Present** Non-regulatory - Area of Ecological Significance - None/Unknown - Osprey (2) - None mapped (Scotchbroom known) (entire) - Watershed: Knotweed, Tansy, Giant Hogweed

Land Use	Watershed Land Cover	Publicly Owned Lands	Critical Areas	Modifications & Utilities
Comprehensive Plan Designations	PSNERP (Watersheds)		Regulated	Shoreline Jurisdiction Only
Landscape (watershed):  - Urban Reserve  - Mineral Resource(?)  - Rural Residential  - Rural Wooded  - Rural Protection  - Urban Low-Density Residential  - Public Facility  - City  - Military  - Rural Commercial	Area: 10424 Stream Miles: 52 Drains to Drift Cell #: 90 Pasture: 7 Scrub/Shrub: 1205 Grassland: 206 Wetland: 195 Deciduous: 345 Evergreen: 6030	- Newberry Hill Heritage Park (874 acres, with combined 274 KC Parks and 600 DNR); undeveloped, some trails	<ul> <li>Cat.1 CARA (NW half);</li> <li>Cat.2 CARA (SE half)</li> <li>Frequently Flooded Area</li> <li>Moderate Geologic Hazard (patchy)</li> <li>Wetlands</li> <li>Class 2 Wildlife Habitat Conservation Area</li> </ul>	- Seabeck Hwy crosses southern tip  - Kitsap Rifle and Revolver Club Gun Range (SE end)  - DNR(?) road crosses through southern half and part of west end  - Port of Bremerton
Site (shoreline jurisdiction): - Rural Wooded  Residential Vacant/Underutilized	Mixed: 999 Total Forested: 7374 71.00% Total Impervious: 1014		Gonselvation Area	- Silverdale Water District No.16

# CHICO WETLAND PSNERP Watershed # 40216 RECOMMENDATIONS

**JURISDICTION MAP** 

- Water Flow Management:
  - Delivery: For new development, protect forest cover through clustering of structures, roads, utilities and limit clearing to approximately 35% of a site
  - Storage: Protect and maintain existing condition by preventing development in floodplains or depressional wetlands and limit sediment transport into depressional wetlands by maintaining adequate buffers
  - Groundwater Recharge: Locate higher-density development in areas with lower permeability. Otherwise, select land use activities that minimize the use of impervious surfaces. This includes agriculture and clustered low-density residential development
  - Groundwater Discharge: Least Impact to Processes



## 3.2.2.5 Wildcat Lake

WILDCAT LAKE PSNERP Watershed # 40216 PHYSICAL ENVIRONMENT					
Water Flow Processes		Water Quality	Riparian Habitat		
Landscape (Watershed	Site (Shoreline Jurisdiction)	Kitsap County Health District	Vegetation, LWD, Soils, etc.		
Delivery: Importance: Moderate-High Impairment: Moderate Synthesis: Protection 2- Restoration Surface Storage: Importance: Moderate Impairment: Moderate Synthesis: Protection 3- Restoration Groundwater Recharge: Importance: Moderate Impairment: Low Synthesis: Protection 3 Groundwater Discharge: Importance: Low Impairment: Moderate-High Synthesis: Least Impact 2 Water Flow Synthesis: Importance: Moderate Impairment: Moderate Impairment: Moderate Synthesis: Protection 3- Restoration	- 33 feet deep max 120 acres - 2160 acre feet volume - 2.2 miles of shoreline (DOE 1997)	- 2009: passed e.coli sampling  - Unidentified illness in July 2009  - Blue-Green Algae Advisory, August 2009  - 305(b): Total Phosphorus (1); Wildcat Creek FC(5)	- Focal Sub Watershed Refugia (FSW) Areas  - Moderately developed with some remaining good riparian areas  - Soils: Till with some Unknown/Undifferentiated along the south shore; Some possible Advanced Outwash near the outlet of Wildcat Creek		

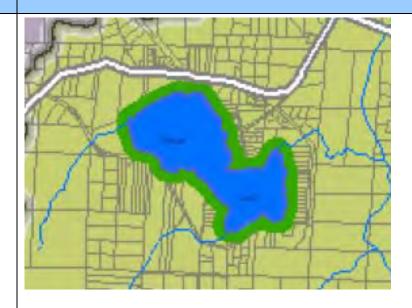
WILDCAT LAKE PSNERP Watershed # 40216 BIOLOGICAL RESOURCES					
Salmonids	Species	Noxious/Invasive Species	Other Designations		
Known Present	Known Present Known Present Non-regulatory				
- Coho (after 1999) - Steelhead (after 1999) (1) - Cutthroat (residential)	- Common Loon (1)	<ul><li>Knotweed</li><li>Watershed: Knotweed, Tansy,</li><li>Giant Hogweed</li><li>Warm-water game fish</li></ul>	-None		

LAND USE (BUILD ENVIR	WILDCAT LAKE PSNERP Watershed # 40216  LAND USE (BUILD ENVIRONMENT)  Land Use Watershed Land Cover Publicly Owned Lands Critical Areas Modifications & Utilities					
Comprehensive Plan Designations	PSNERP (Watersheds)	Tubility Owned Lands	Regulated	Shoreline Jurisdiction Only		
Landscape (watershed):  - Urban Reserve  - Mineral Resource(?)  - Rural Residential  - Rural Wooded  - Rural Protection  - Urban Low-Density Residential  - Public Facility  - City  - Military  - Rural Commercial  Site (shoreline jurisdiction):  - Rural Residential  - Public Facility  Residential  Vacant/Underutilized Parcels: 14%	Area: 10424 Stream Miles: 52 Drains to Drift Cell #: 90 Pasture: 7 Scrub/Shrub: 1205 Grassland: 206 Wetland: 195 Deciduous: 345 Evergreen: 6030 Mixed: 999 Total Forested: 7374 71.00% Total Impervious: 1014 10.00%	- Wildcat Lake County Park (11 acres, fishing, swimming, picnic, basketball, volleyball, playground)  - WDFW Boat Launch (east shore of lake at end of Lakeview Ct. NW)	- Cat.2 CARA (except eastern end)  - Moderate Geologic Hazard Area (partial)  - Frequently Flooded Area  - Class One Wildlife Habitat Conservation Area	- Moderate shoreline development; significant armoring (May, 2003)  - Cleared beach/boat launch areas at Wildcat Lake County Park, Lutherhaven and WDFW sites  - Private Wells  - Partial fish passage barrier at Wildcat Lake		
Commercial Vacant/Underutilized Parcels: 1%						

# WILDCAT LAKE PSNERP Watershed # 40216 RECOMMENDATIONS

**JURISDICTION MAP** 

- Implement LID
- Reduce impacts of road crossings
- Water Flow Management :
  - Delivery: For new development, protect forest cover through clustering of structures, roads, utilities and limit clearing to approximately 35% of a site
  - Storage: Protect and maintain existing condition by preventing development in floodplains or depressional wetlands and limit sediment transport into depressional wetlands by maintaining adequate buffers
  - Groundwater Recharge: Locate higher-density development in areas with lower permeability. Otherwise, select land use activities that minimize the use of impervious surfaces. This includes agriculture and clustered low-density residential development
  - Groundwater Discharge: Least Impact to Processes



## 3.3 South Puget Sound

The South Puget Sound Characterization Area consists of nearly 38 miles of marine shoreline from just beyond the Puget Sound Naval Shipyard in north Sinclair Inlet to the Kitsap-Pierce County line, including all the watersheds that empty into Puget Sound between those points. Within this Characterization Area are the towns of Gorst, Manchester, Southworth, Blake and Olalla. The City of Port Orchard, is not included in this report, except where Drift Cells are shared. Blake Island is also included in this Characterization Area.

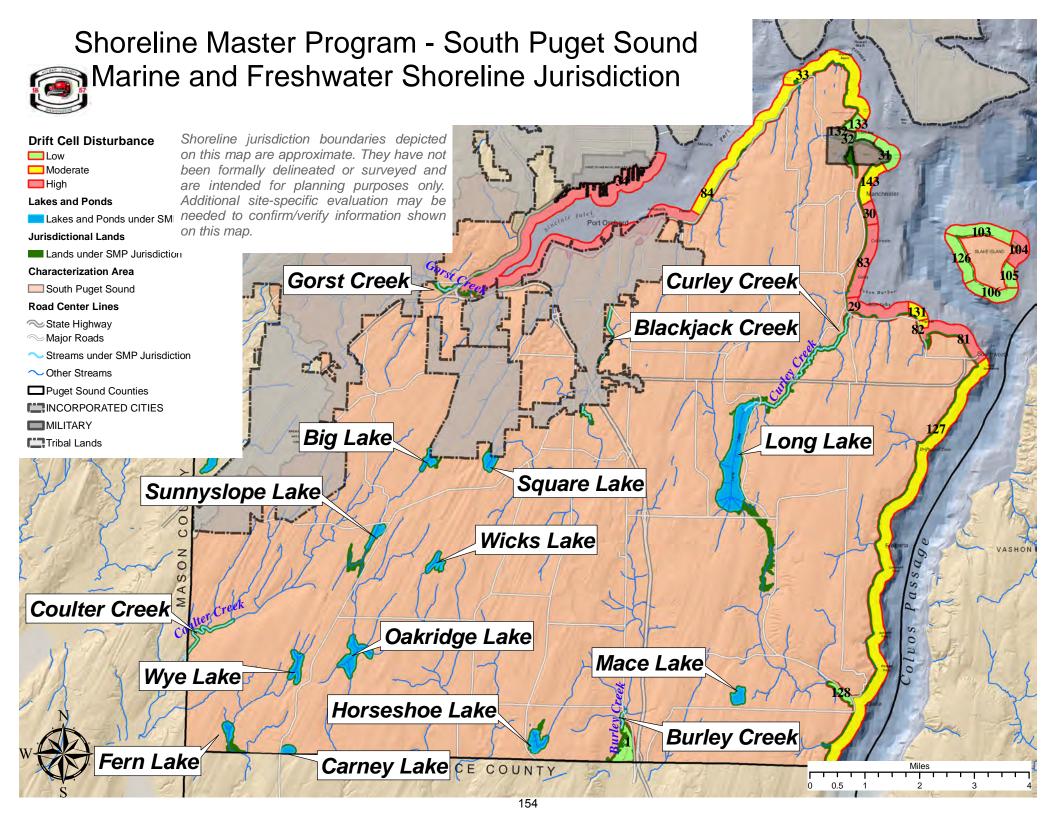
For the marine jurisdiction (200' upland, 1000' intertidal), there are **22 Drift Cells** which are comprised of 129 Nearshore Assessment Units. There are 34 known and/or potential public access points within this Characterization Area, which includes parks, ports, right-of-ways, and utility corridors.

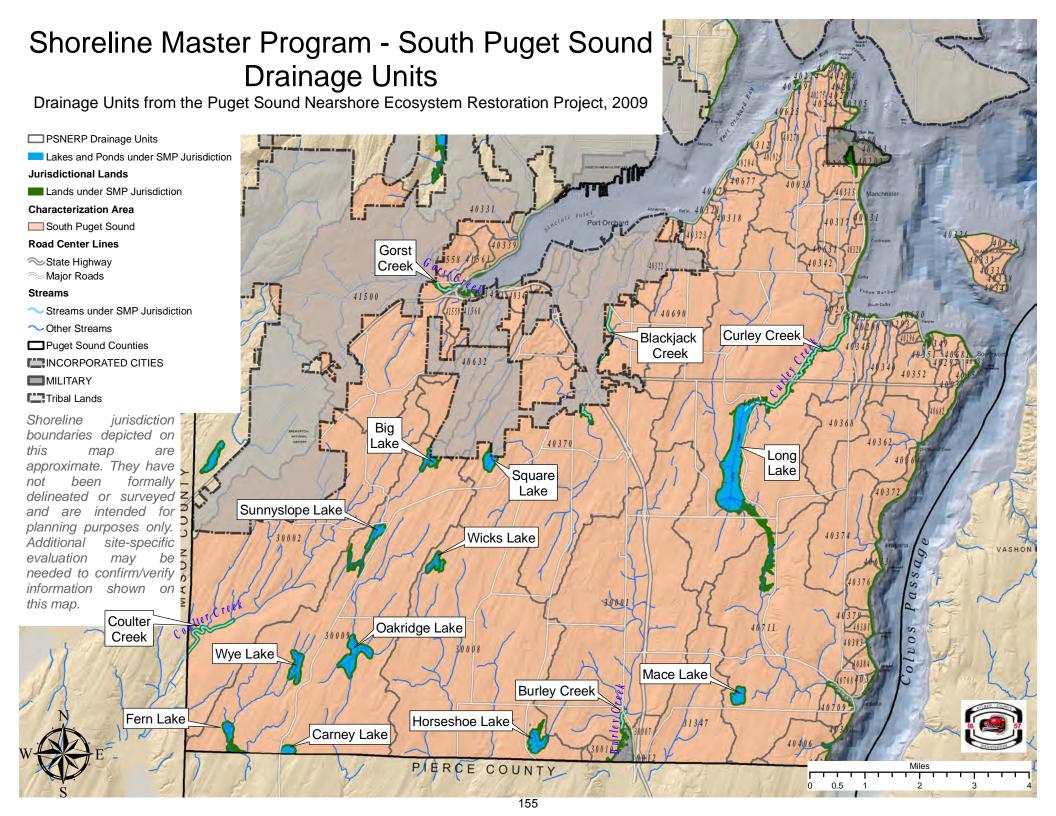
For the freshwater jurisdictions, the South Puget Sound Characterization area has 17 Freshwater Shoreline Jurisdictions:

- Gorst Creek and floodplain
- Blackjack Creek and floodplain
- Square Lake
- Lower Curley Creek and floodplain
- Long Lake
- Upper Curley Creek
- Mace Lake
- Burley Creek and floodplain
- Horseshoe Lake
- Wicks Lake

- Big Lake (McCormick Woods)
- Rocky wetland
- Sunnyslope Wetland
- Carney Lake
- Wye Lake
- Fern Lake
- Coulter Creek and floodplain

The maps below show the drift cells along the marine shoreline and watershed drainage units in the South Puget Sound Characterization area, respectively. The color-coding of the drift cells represents the degree of disturbance, ranging from highly disturbed in red to less-disturbed in green. The map depicting the drainage units also shows the minimum required shoreline jurisdiction in green.





#### 3.3.1 Marine Shoreline

# South Puget Sound Drift Cell 34 (Sinclair-B \*portions in City of Bremerton and Port Orchard)

**Drift Cell Disturbance Score:** High (3)

**Length (miles):** 16.86 **% Armored:** 42%

**Geomorphic Type:** Embayment; Rocky Shoreline (214); Open Shore (198)

Fluvial Influences (PSNERP #s): 40331, 40339, 41561, 41558, 41500(Gorst), 41559.

41560,40343, 40632, 40341, 40632, 40341,40344,40334, 40335, 40348, 40333, 40358, 40330,

40325, 40370(Blackjack), 40324, 40690, 40323, 40321

Terrestrial Veg: Closed Canopy - 7.28%, Non-forest - 79.12%, Other Natural Veg - 13.60%

Noxious- Knotweed, Giant Hogweed

Marine Veg: Salt Marsh fringe (patchy); Kelp (continuous); Eelgrass (beds)

Overhanging Veg: 0-25%

Public Access: 1 Park; 1 Public Dock (Annapolis)

**Current Population Est: 323** 

Future Build-out Population Est: 723

% of Total Parcels in Drift Cell Vacant/Underutilized: 27% Residential, 14% Commercial Priority Species/Habitat: Surf Smelt, Sand Lance, Chinook, Chum, Coho, Steelhead, Bald Eagle, Waterfowl Concentration, Shorebird Concentration, Hardshell clam, Great Blue Heron, Mountain Quail

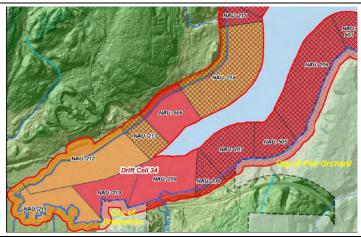
Historic Marsh (area sq ft)/Channel Loss (length ft): 224,941 / 1518

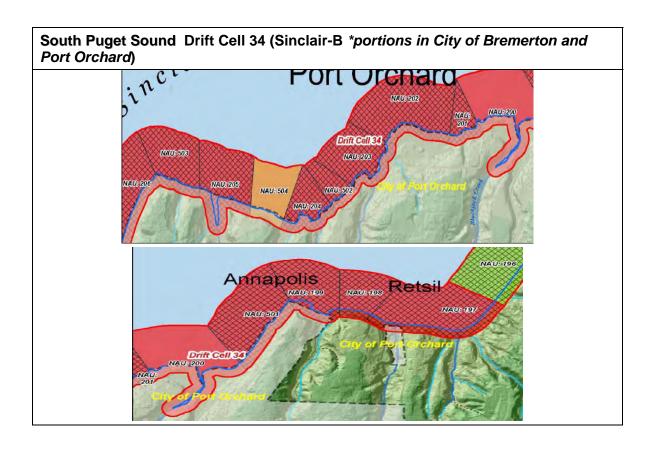
**Shoreform Change:** -4197 (Barrier Beach), -275 (Barrier Estuary), -15321(Bluff-Backed Beach), -21605 (Open Coastal Inlet), -5483 (Rocky Platform)

**Critical Areas:** Cat. 1 and 2 CARA, Mod. and High Geologic Hazard, Critical Drainage Area, Stream (F)(NF)(S)

**Land Use:** Urban Medium/High-Density Residential, Urban Reserve, Urban Industrial, Urban High-Intensity Commercial/Mixed Use, Port of Bremerton, State Clean-up Site (x5), Leaking Underground Storage Tank (x4), City of Bremerton Water, City of Port Orchard Water, Annapolis Water District; 305(b) Waters of Concern

**Known Cultural and Historic Resources:** Artifacts; Historical Debris; Place name referent to a locality now in the Puget Sound Naval Shipyard and two water referents to creeks flowing into Sinclair Inlet. Three archaeological sites are recorded in the drift cell; Mosquito Fleet Trail





	South Puget Sound Drift Cell 34 (Sinclair-B *portions in City of Bremerton and Port Orchard)					
NAU #	Dominant Process (DP)	DP Stressors	Controlling Factors (CF)	CF Stressors	Prioritization Recommendations	
214	Transport	Armoring	Wave Energy		Enhance & Restore Site Processes	
506	Tidal Erosion/Fluvial Deposition	Armoring	Substrate		Enhance & Create	
213	Tidal Erosion/Fluvial Deposition	Pilings Armoring	Wave Energy		Enhance & Restore Site Processes	
212	Tidal Erosion/Fluvial Deposition	Pilings Armoring	Frequency of Disturbance	Pilings	Enhance	
211	Tidal Erosion/Fluvial Deposition	Pilings	Water Quality		Enhance	
209	Fluvial Deposition	Heavily Mod. Area Armoring	Wave Energy	Heavily Mod. Area	Enhance & Create	
208	Urban Modified	Heavily Mod.	Substrate		Enhance & Create	

	South Puget Sound Drift Cell 34 (Sinclair-B *portions in City of Bremerton and Port Orchard)					
NAU #	Dominant Process (DP)	DP Stressors	Controlling Factors (CF)	CF Stressors	Prioritization Recommendations	
		Area			& Restore Site Processes	
207	Urban Modified	Pilings Heavily Mod. Area	Frequency of Disturbance	Pilings Heavily Mod. Area Marinas	Enhance & Create & Restore Site Processes	
199	Fluvial Deposition	Armoring	Substrate		Enhance & Create & Restore Site Processes	
198	Wave Deposition	Pilings Armoring Marinas	Water Quality	Water Quality	Enhance & Create & Restore Site Processes	
197	Fluvial Deposition	Pilings Armoring	Water Quality	Water Quality	Enhance & Create & Restore Site Processes	

#### South Puget Sound Drift Cell 84 (Retsil-Waterman)

**Drift Cell Disturbance Score:** Medium (2)

Length (miles): 3.19 % Armored: 83%

Geomorphic Type: Open, Embayment, Rocky

Fluvial Influences (PSNERP #s): 40321, 40318, 40678, 40677, 40204, 40312, 40192, 40625,

40278

Terrestrial Veg: Closed Canopy- 9.87%, Non-forest - 85.64%, Other Natural Veg - 4.49%

Noxious- Knotweed, Giant Hogweed

Overhanging Veg: 0-25%

Marine Veg: Eelgrass (patchy and continuous), Kelp (patchy)

Public Access: 2 Undeveloped beach access; 1 Undeveloped view access; 1 Public Dock (Port

of Waterman)

**Current Population Est: 525** 

**Future Build-out Population Est: 863** 

% of Total Parcels in Drift Cell Vacant/Underutilized: 20% Residential, <1% Commercial Priority Species/Habitat: Surf Smelt, Sand Lance, Pacific Herring (holding area), Chum, Coho, Bald Eagle, Waterfowl Concentration, Harlequin Duck

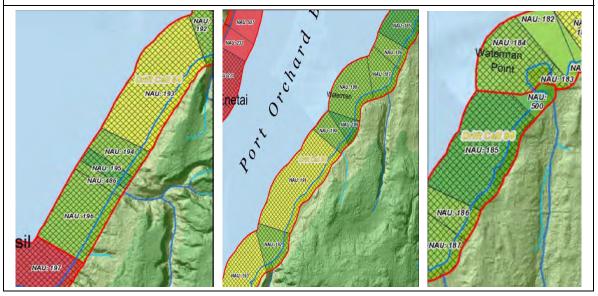
Historic Marsh (area sq ft)/Channel Loss (length ft): 17375 / 205

Shoreform Change: +881 (Barrier Estuary), -1545 (Bluff-Backed Beach), -2136 (Open Coastal

Inlet)

**Critical Areas:** Cat.2 CARA, Mod. and High Geologic Hazard, Frequently Flooded Area **Land Use:** Urban Low-Density Residential, Rural Residential, Port of Waterman, Annapolis Water District; 305(b) Waters of Concern, 303(d)

**Known Cultural and Historic Resources:** Activity referents to three camp sites where salmon and smelt were dried, activity referents to clamming and fishing localities and hunting and plant collecting activities, landform referents to promontories, and water referents to creeks; Mosquito Fleet Trail



South	South Puget Sound Drift Cell 84 (Retsil-Waterman)					
NAU #	Dominant Process (DP)	DP Stressors	Controlling Factors (CF)	CF Stressors	Prioritization Recommendations	
196	Wave Deposition	Armoring Pilings	Wave Energy (Open)	Armoring Pilings	Conserve & Restore & Restore Site Processes	
486	Fluvial Deposition	Armoring	Substrate		Conserve & Restore & Restore Site Processes	
195	Fluvial Deposition	Armoring	Substrate		Protect & Conserve & Restore & Restore Site Processes	
194	Wave Deposition	Armoring	Substrate		Conserve & Restore & Restore Site Processes	
193	Sediment Source/Transport	Pilings	Substrate		Restore & Restore Site Processes	
192	Fluvial Deposition	Armoring Pilings	Substrate		Conserve & Restore & Restore Site Processes	
191	Wave Deposition	Armoring Pilings Groins	Wave Energy (Open)	Armoring Pilings	Restore & Restore Site Processes	
190	Wave Deposition	Armoring	Substrate		Conserve & Restore & Restore Site Processes	
189	Wave Deposition	Armoring Pilings	Wave Energy (Open)	Armoring Pilings	Protect & Conserve & Restore & Restore Site Processes	
188	Wave Deposition	Armoring Pilings	Wave Energy (Open)	Armoring Pilings	Conserve & Restore & Restore Site Processes	
187	Fluvial Deposition	Armoring Pilings	Frequency of Disturbance	Pilings Overhanging Struct.	Conserve & Restore & Restore Site Processes	
186	Wave Deposition & Transport	Armoring Pilings	Wave Energy (Rocky)	Pilings	Conserve & Restore & Restore Site Processes	
185	Wave Deposition & Transport	Armoring Boat Launches Culverts Groins	Water Quality		Protect & Conserve & Restore & Restore Site Processes	

South Puget Sound Drift Cell 84 (Retsil-Waterman)					
NAU #	Dominant Process (DP)	DP Stressors	Controlling Factors (CF)	CF Stressors	Prioritization Recommendations
500	Wave & Tidal Erosion, Fluvial Deposition	Armoring	Substrate		Protect & Conserve & Restore

#### South Puget Sound Drift Cell 33 (Rich Passage)

**Drift Cell Disturbance Score:** Medium (2)

Length (miles): 2.6 % Armored: 60%

Geomorphic Type: Embayment, Rocky

Fluvial Influences (PSNERP #s): 40269, 40274, 40275, 40261, 40262, 40264, 40268, 40281,

40305

Terrestrial Veg: Closed Canopy- 40.49%, Non-forest - 53.06%, Other Natural Veg - 6.46%

Marine Veg: Kelp (patchy and continuous), Eelgrass (patchy)

Overhanging Veg: 25-50%

Public Access: 2 Parks, 1 Undeveloped beach access

**Current Population Est: 275** 

**Future Build-out Population Est: 333** 

% of Total Parcels in Drift Cell Vacant/Underutilized: 13%

Priority Species/Habitat: Area of Ecological Significance, Bald Eagle, Surf Scoter, Seal and

Sea Lion Haul Out

Historic Marsh (area sq ft)/Channel Loss (length ft): 8179 / 103

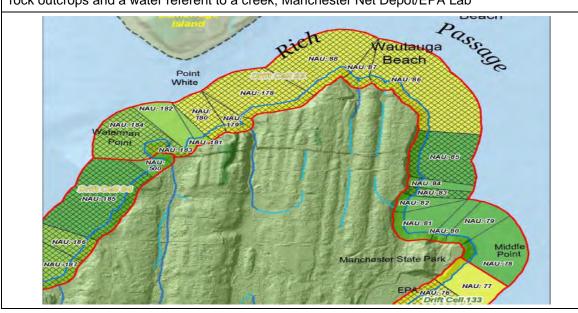
**Shoreform Change:** 0

Critical Areas: Mod. Geologic Hazard

Land Use: Rural Residential, Public Facility, Port of Waterman, Annapolis Water District, Private

Wells; 305(b) Waters of Concern

**Known Cultural and Historic Resources:** Artifacts; Landform referents to two localities with rock outcrops and a water referent to a creek; Manchester Net Depot/EPA Lab



South	South Puget Sound Drift Cell 33 (Rich Passage)				
NAU #	Dominant Process (DP)	DP Stressors	Controlling Factors (CF)	CF Stressors	Prioritization Recommendations
184	Transport	Armoring Groins	Wave Energy (Rocky)	Groins	Conserve & Restore & Restore Site Processes
183	Wave & Tidal Erosion, Fluvial Deposition	Armoring	Substrate		Conserve & Restore & Restore Site Processes
182	Wave Deposition & Transport	Armoring	Wave Energy (Rocky)		Conserve & Restore
181	Wave Deposition & Transport	Armoring	Wave Energy (Rocky)		Conserve & Restore
180	Wave Deposition & Transport	Armoring Pilings	Wave Energy (Rocky)	Pilings	Restore & Restore Site Processes
179	Wave & Tidal Erosion, Fluvial Deposition	Armoring Pilings Groins	Wave Energy (Embayment)	Navigation Channel	Restore & Restore Site Processes
178	Transport	Armoring Pilings	Wave Energy (Rocky)	Pilings	Restore & Restore Site Processes
88	Transport	Armoring Boat Launches Groins	Wave Energy (Rocky)	Groins	Restore & Restore Site Processes
87	Wave & Tidal Erosion, Fluvial Deposition	Armoring	Substrate	Navigation Channel	Restore & Restore Site Processes
86	Transport	Armoring Boat Launches Pilings	Wave Energy (Rocky)	Pilings	Restore & Restore Site Processes
85	Transport	Armoring Boat Launches Groins	Substrate		Protect & Conserve & Restore & Restore Site Processes
84	Transport	Armoring	Wave Energy (Rocky)		Protect & Conserve & Restore
83	Transport	Armoring Boat Launches	Wave Energy (Rocky)		Protect & Conserve & Restore & Restore Site Processes
82	Transport		Water Quality		Protect & Conserve & Restore

South	South Puget Sound Drift Cell 33 (Rich Passage)						
NAU #	Dominant Process (DP)	DP Stressors	Controlling Factors (CF)	CF Stressors	Prioritization Recommendations		
81	Wave & Tidal Erosion, Fluvial Deposition		Frequency of Disturbance		Protect & Conserve & Restore		
80	Transport	Armoring	Water Quality		Protect & Conserve & Restore		
79	Transport	Armoring	Wave Energy (Rocky)		Protect & Conserve & Restore		
78	Transport	Armoring	Frequency of Disturbance		Protect & Conserve & Restore		

## South Puget Sound Drift Cell 133 (N Clam Bay)

**Drift Cell Disturbance Score:** Medium (2)

Length (miles): 0.45 % Armored: 21%

Geomorphic Type: Open Shore

Fluvial Influences (PSNERP #s): 40193, 40305

Terrestrial Veg: Closed Canopy-30.13%, Non-forest: 69.31%, Other Vegetation: 0.57%

Overhanging Veg: 25-50%

Marine Veg: Eelgrass fringe (patchy)

Public Access: 1 Park
Current Population Est: 0

**Future Build-out Population Est:** 0

% of Total Parcels in Drift Cell Vacant/Underutilized: 0

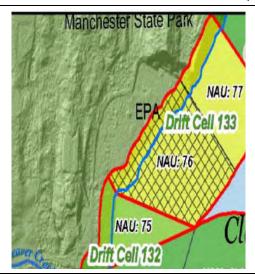
Priority Species/Habitat: Area of Ecological Significance, Surf Scoter, Great Blue Heron

Historic Marsh(area sq ft)/Channel Loss (length ft): 0 / 0

**Shoreform Change:** -562 (Barrier Beach) **Critical Areas:** Frequently Flooded Area

Land Use: Public Facility

Known Cultural and Historic Resources: Landform referent to the promontory at Point Glover.



South Puget Sound Drift Cell 133 (N Clam Bay)						
NAU #	Dominant Process (DP)	DP Stressors	Controlling Factors (CF)	CF Stressors	Prioritization Recommendations	
77	Transport	Armoring Marinas	Water Quality	Net Pens, Marinas	Restore	
76	Wave Deposition	Armoring Pilings Marinas	Water Quality	Net Pens, Marinas	Restore & Restore Site Processes	

#### South Puget Sound Drift Cell 143 (Manchester)

**Drift Cell Disturbance Score:** Medium (2)

Length (miles): 0.97 % Armored: 63%

Geomorphic Type: Rocky, Open Shore

Fluvial Influences (PSNERP #s): 40031, 40202, 40203, 40315, 40317

Terrestrial Veg: Closed Canopy-2.03%, Non-forest-96.21%, Other Natural Veg-1.76%,

Knotweed

Overhanging Veg: 0-25%

Marine Veg: Eelgrass (patchy), Kelp (continuous)

Public Access: 1 Park/Boat Launch (Port of Manchester), 3 Undeveloped beach access

**Current Population Est: 188** 

**Future Build-out Population Est: 233** 

% of Total Parcels in Drift Cell Vacant/Underutilized: 22% Residential, 1% Commercial Priority Species/Habitat: Area of Ecological Significance, Surf Smelt/Sand Lance, Bald Eagle,

Great Blue Heron

Historic Marsh(area sq ft)/Channel Loss (length ft): 0 / 306

Shoreform Change: 0

Critical Areas: Cat.1 & 2 CARA, Mod. Geologic Hazard, Critical Drainage Area

Land Use: LAMIRD, Military, Leaking Underground Storage Tank; 305(b) Waters of Concern,

303(d); Prohibited Shellfish Harvest Area

**Known Cultural and Historic Resources:** Activity referent for a summer camp site at the mouth of a creek where clams were dug and dried; Mosquito Fleet Trail



South Puget Sound Drift Cell 143 (Manchester)						
NAU	Dominant	DP	Controlling Factors (CF)	CF	Prioritization	
#	Process (DP)	Stressors		Stressors	Recommendations	

South	South Puget Sound Drift Cell 143 (Manchester)						
NAU #	Dominant Process (DP)	DP Stressors	Controlling Factors (CF)	CF Stressors	Prioritization Recommendations		
65	Wave Deposition & Transport	Armoring Pilings	Wave Energy (Rocky)	Pilings	Protect & Conserve & Restore		
64	Sediment Source/Transport	Armoring Boat Launches Pilings Marinas Groins	Wave Energy (Open)	Armoring Pilings Marinas	Restore & Restore Site Processes		
63	Fluvial Deposition, Wave Deposition	Armoring Pilings	Frequency of Disturbance	Pilings	Enhance & Create & Restore Site Processes		

#### South Puget Sound Drift Cell 30 (South Manchester)

**Drift Cell Disturbance Score**: High (3)

Length (miles): 0.38 % Armored: 92%

Geomorphic Type: Open Shore

Fluvial Influences (PSNERP #s): 40031

Terrestrial Veg: Closed Canopy-14.42%, Non-forest-66.10%, Other Natural Veg-19.49%

Overhanging Veg: 0-25%

Marine Veg: Kelp (patchy)

Public Access: None

**Current Population Est: 85** 

**Future Build-out Population Est: 90** 

% of Total Parcels in Drift Cell Vacant/Underutilized: 6%

Priority Species/Habitat: Surf Smelt, Sand Lance, Pacific Herring (holding), Bald Eagle,

Geoduck

Historic Marsh (sq.ft.)/Channel Loss (ft.): 0 / 0

**Shoreform Change:** 0

Critical Areas: Cat. 1 CARA, Mod. Geologic Hazard, Critical Drainage Area

Land Use: LAMIRD, Port of Manchester, Manchester Water District; 303(d); Approved Shellfish

Harvest Area

Known Cultural and Historic Resources: Landform referent for the shoreline north of Colby.



South Puget Sound Drift Cell 30 (South Manchester)						
NAU #	Dominant Process (DP)	DP Stressors	Controlling Factors (CF)	CF Stressors	Prioritization Recommendations	
516	Sediment Source/Transport	Armoring Boat Launches Pilings Groins	Wave Energy (Open)	Armoring Pilings	Enhance & Create & Restore Site Processes	

#### South Puget Sound Drift Cell 83 (Colchester-Colby)

**Drift Cell Disturbance Score**: High (3)

Length (miles): 1.45 % Armored: 75%

Geomorphic Type: Open Shore

Fluvial Influences (PSNERP #s): 40320, 40631, 40342, 40295

Terrestrial Veg: Closed Canopy-8.88%, Non-forest -84.73%, Other Natural Veg -6.39%

Noxious- English Ivy/Blackberries, Knotweed

Overhanging Veg: 0-25%

Marine Veg: Eelgrass (patchy), Kelp (continuous, patchy), Salt Marsh fringe (patchy)

Public Access: 1 Park(?); 2 Undeveloped beach access

**Current Population Est: 270** 

**Future Build-out Population Est: 308** 

% of Total Parcels in Drift Cell Vacant/Underutilized: 13%

Priority Species/Habitat: Pacific Herring (holding), Dungeness Crab, Geoduck

Historic Marsh(area sq ft)/Channel Loss (length ft): 0 / 306

**Shoreform Change:** -1118 (Bluff-Backed Beach)

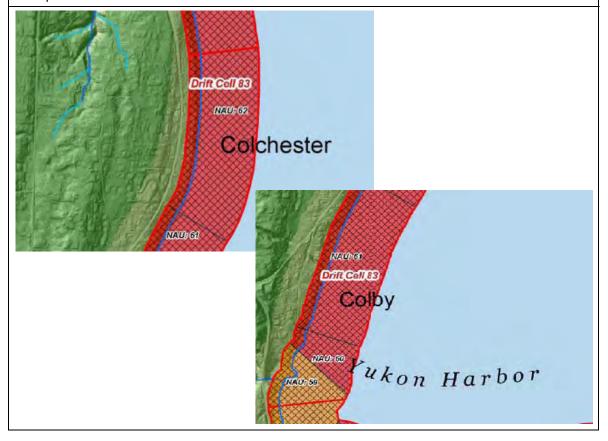
Critical Areas: Cat.1 CARA, Mod. Geologic Hazard, Critical Drainage Area

Land Use: LAMIRD, Rural Residential, Port of Manchester, State Clean-up Site, Manchester

Water District; 305(b) Waters of Concern, 303(d); Approved Shellfish Harvest Area

Known Cultural and Historic Resources: Landform referent for the shoreline north of Colby;

Mosquito Fleet Trail



South	South Puget Sound Drift Cell 83 (Colchester-Colby)						
NAU #	Dominant Process (DP)	DP Stressors	Controlling Factors (CF)	CF Stressors	Prioritization Recommendations		
62	Sediment Source/Transport	Armoring Boat Launches Pilings Groins	Substrate		Enhance & Create & Restore Site Processes		
61	Sediment Source/Transport	Armoring Boat Launches Pilings Groins	Substrate		Enhance & Create & Restore Site Processes		
60	Sediment Source/Transport	Armoring Boat Launches	Substrate		Enhance & Create & Restore Site Processes		
59	Sediment Source/Transport	Armoring Pilings	Wave Energy (Open)	Armoring Pilings	Enhance & Restore Site Processes		

#### South Puget Sound Drift Cell 29 (South Colby)

**Drift Cell Disturbance Score:** High (3)

Length (miles): 2.07 % Armored: 60%

**Geomorphic Type:** Open Shore/Embayment (55, 58)

Fluvial Influences (PSNERP #s): 40295, 40035, 40034, 40298, 40368, 40346, 40293

Terrestrial Veg: Closed Canopy – 29.22%, Non-forest – 59.69%, Other Natural Veg – 11.09%

Overhanging Veg: 0-25%

Marine Veg: Eelgrass (patchy), Kelp (continuous, patchy), Salt Marsh fringe (patchy)

Public Access: 4 Undeveloped beach access

**Current Population Est: 200** 

Future Build-out Population Est: 280

% of Total Parcels in Drift Cell Vacant/Underutilized: 29% Residential, 1% Commercial

Priority Species/Habitat: Pacific Herring (holding), Chinook, Chum, Coho, Steelhead, Waterfowl

Concentration, Dungeness Crab, Geoduck

Historic Marsh (area sq ft)/Channel Loss (length ft): 0 / 0

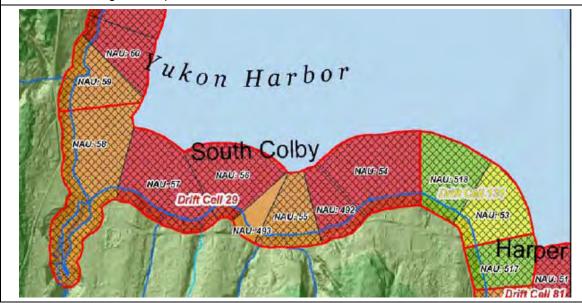
Critical Areas: Cat.1 and 2 CARA, Mod. Geologic Hazard, Stream (F)(S)(NF)

Land Use: Rural Residential, Rural Protection, Port of Manchester, Port of Bremerton,

Manchester Water District; 305(b) Waters of Concern, 303(d); Approved Shellfish Harvest Area

Known Cultural and Historic Resources: Artifacts; Activity referent for a reek at Colby, where

salmon were caught; Mosquito Fleet Trail



South Puget Sound Drift Cell 29 (South Colby)						
NAU #	Dominant Process (DP)	DP Stressors	Controlling Factors (CF)	CF Stressors	Prioritization Recommendations	
58	Tidal Erosion/Fluvial Deposition	Armoring Floats Pilings	Substrate		Enhance & Restore Site Processes.	

South	South Puget Sound Drift Cell 29 (South Colby)					
NAU #	Dominant Process (DP)	DP Stressors	Controlling Factors (CF)	CF Stressors	Prioritization Recommendations	
		Groins				
57	Sediment Source/Transport	Armoring Boat Launches Pilings Groins	Wave Energy (Open)	Armoring Pilings	Enhance & Create & Restore Site Processes	
56	Sediment Source/Transport	Armoring Boat Launches Pilings Groins	Wave Energy (Open)	Armoring Pilings	Enhance & Create & Restore Site Processes	
493	Sediment Source/Transport	Armoring Boat Launches	Substrate		Enhance	
55	Fluvial Deposition	Armoring Pilings	Substrate		Enhance & Restore Site Processes	
492	Wave Deposition	Armoring Pilings Groins	Wave Energy (Open)	Armoring Pilings	Enhance & Create & Restore Site Processes	
54	Sediment Source/Transport	Armoring Boat Launches Pilings Groins	Wave Energy (Open)	Armoring Pilings	Enhance & Create & Restore Site Processes	

## South Puget Sound Drift Cell 131 (North Harper)

**Drift Cell Disturbance Score:** Medium (2)

**Length (miles):** 0.26 **% Armored:** 99%

Geomorphic Type: Open Shore

Fluvial Influences (PSNERP #s): 40680

Terrestrial Veg: Closed Canopy- 10.18%, Non-forest - 89.82%, Other Natural Veg - 0%

Overhanging Veg: 0-25%

Marine Veg: Kelp (patchy)

Public Access: Public Dock (Harper)

**Current Population Est: 35** 

**Future Build-out Population Est: 40** 

% of Total Parcels in Drift Cell Vacant/Underutilized: 12%

Priority Species/Habitat: Geoduck, Dungeness Crab

Historic Marsh (area sq ft)/Channel Loss (length ft): 0 / 329

**Shoreform Change:** 0 **Critical Areas:** Unknown

Land Use: Rural Residential, Port of Bremerton, Manchester Water District; 303(d); Approved

Shellfish Harvest Area

Known Cultural and Historic Resources: Mosquito Fleet Trail



South Puget Sound Drift Cell 131 (North Harper)						
NAU #	Dominant Process (DP)	DP Stressors	Controlling Factors (CF)	CF Stressors	Prioritization Recommendations	
518	Sediment Source/Transport	Armoring Boat Launches	Substrate		Conserve & Restore & Restore Site Processes	
53	Wave Deposition	Armoring Pilings	Substrate		Restore & Restore Site Processes	

# South Puget Sound Drift Cell 131 (North Harper) NAU Dominant Process (DP) DP Controlling CF Prioritization Recommendations

#### South Puget Sound Drift Cell 82 (Harper Dock)

**Drift Cell Disturbance Score:** Medium (2)

**Length (miles):** 0.14 **% Armored:** 101%

Geomorphic Type: Open Shore

Fluvial Influences (PSNERP #s): 40294

Terrestrial Veg: Closed Canopy- 12.87%, Non-forest - 87.13%, Other Natural Veg - 0%

Overhanging Veg: 0-25%

Marine Veg: Kelp (patchy)

Public Access: None

**Current Population Est: 25** 

Future Build-out Population Est: 28

% of Total Parcels in Drift Cell Vacant/Underutilized: 10%

Priority Species/Habitat: Geoduck, Dungeness Crab

Historic Marsh/Channel Loss (%): 0 / 0

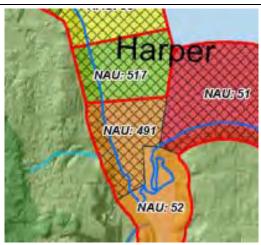
Shoreform Change: 0

Critical Areas: Mod. Geologic Hazard

Land Use: Rural Residential, Manchester Water District; 303(d); Approved Shellfish Harvest

Area

Known Cultural and Historic Resources: Unknown



South Puget Sound Drift Cell 82 (Harper Dock)						
NAU #	Dominant Process (DP)	DP Stressors	Controlling Factors (CF)	CF Stressors	Prioritization Recommendations	
517	Wave Deposition	Armoring Pilings Groins	Wave Energy (Open)	Armoring Pilings	Conserve & Restore & Restore Site Processes	

#### South Puget Sound Drift Cell 81 (North Southworth)

**Drift Cell Disturbance Score**: High (3)

Length (miles): 2.27 % Armored: 52%

Geomorphic Type: Embayment

Fluvial Influences (PSNERP #s): 40294, 40296, 40353, 40352, 40351, 40036, 40350, 40349,

40297, 40681

Terrestrial Veg: Closed Canopy-30.88%, Non-forest - 54.72%, Other Natural Veg - 14.39%

Noxious- Knotweed

Overhanging Veg: 0-25%

Marine Veg: Kelp (patchy), Eelgrass (continuous, patchy), Salt Marsh fringe (patchy)

Public Access: 1 Park; 2 Undeveloped beach access; 1 Ferry Terminal

**Current Population Est: 165** 

**Future Build-out Population Est: 208** 

% of Total Parcels in Drift Cell Vacant/Underutilized: 20%

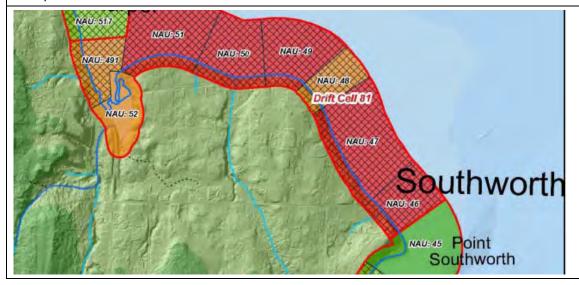
Priority Species/Habitat: Surf Smelt, Sand Lance, Bald Eagle, Geoduck

Historic Marsh (area sq ft)/Channel Loss (length ft): 0 / 0

Shoreform Change: 0

Critical Areas: Cat.2 CARA, Mod. Geologic Hazard, Wetland, Frequently Flooded Area Land Use: Rural Residential, Public Facility, Port of Bremerton, Leaking Underground Storage Tank, Manchester Water District; 305(b) Category 4c; Approved Shellfish Harvest Area Known Cultural and Historic Resources: Landform referent for Point Southworth; end of

Mosquito Fleet Trail



South Puget Sound Drift Cell 81 (North Southworth)						
NAU #	Dominant Process (DP)	DP Stressors	Controlling Factors (CF)	CF Stressors	Prioritization Recommendations	
491	Wave Deposition	Armoring Pilings	Wave Energy (Open)	Armoring Pilings	Enhance & Restore Site Processes	

South	South Puget Sound Drift Cell 81 (North Southworth)							
NAU #	Dominant Process (DP)	DP Stressors	Controlling Factors (CF)	CF Stressors	Prioritization Recommendations			
52	Tidal Erosion, Wave Deposition	Armoring Pilings	Frequency of Disturbance	Pilings	Enhance			
51	Wave Deposition	Armoring Pilings	Substrate		Enhance & Create & Restore Site Processes			
50	Fluvial Deposition	Armoring	Substrate	Navigation Channel	Enhance & Create & Restore Site Processes			
49	Sediment Source/Transport	Armoring Boat Launches Pilings Groins	Substrate	Navigation Channel	Enhance & Create & Restore Site Processes			
48	Sediment Source/Transport	Armoring Pilings	Wave Energy (Open)	Armoring Pilings	Enhance & Restore Site Processes			
47	Sediment Source/Transport	Armoring Boat Launches Pilings Groins	Wave Energy (Open)	Armoring Pilings	Enhance & Create & Restore Site Processes			
46	Sediment Source/Transport	Pilings Marinas	Frequency of Disturbance	Pilings Marinas	Enhance & Create & Restore Site Processes			

#### South Puget Sound Drift Cell 127 (Colvos Passage)

**Drift Cell Disturbance Score:** Medium (2)

Length (miles): 8.96 % Armored: 33%

Geomorphic Type: Embayment, Open Shore

Fluvial Influences (PSNERP #s): 40355, 40357, 40037, 40682, 40362, 40364, 40372, 40374, 40633, 40376, 40379, 40381, 40383, 40384, 40387, 40711(Olalla), 40709, 40393, 40406, 40399

**Terrestrial Veg:** Closed Canopy– 65.71%, Non-forest – 24.59%, Other Natural Veg – 9.70%;

Noxious- Knotweed

Overhanging Veg: 0-25%

Marine Veg: Eel Grass (continuous, patchy), Kelp (patchy), Salt Marsh fringe (continuous,

patchy)

Public Access: 1 Park, 1 Undeveloped beach access, 3 Undeveloped view access

**Current Population Est: 555** 

**Future Build-out Population Est: 950** 

% of Total Parcels in Drift Cell Vacant/Underutilized: 36%

Priority Species/Habitat: Surf Smelt, Sand Lance (Southworth and Olalla), Chinook, Chum,

Coho, Steelhead, Bald Eagle, Geoduck

Historic Marsh (area sq ft)/Channel Loss (length ft): 0 / 3729

**Shoreform Change:** 0

**Critical Areas:** Cat. 1 & 2 CARA, Mod. & High Geologic Hazard, Frequently Flooded Area, Wetland, Stream (F)(NF)(S)

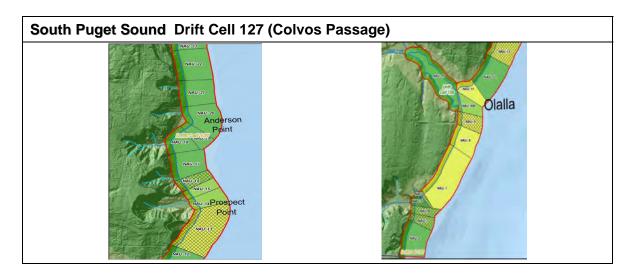
**Land Use:** Rural Residential, Rural Protection, Port of Bremerton, State Clean-up Site (Southworth), Leaking Underground Storage Tank (Olalla), Manchester Water District, WA Water- Southworth, KPUD-Driftwood Cove, Fragaria Landing, WA Water Service Co.; 305(b) (Olalla); Olalla south Unclassified Shellfish Harvest Area, N.Fragaria, Prospect Point, and Driftwood Cove Prohibited Shellfish Harvest Area

**Known Cultural and Historic Resources:** Landform referents to promontories along the shoreline and an activity referent to plant collecting on a promontory; Nelson House (WA and Natl. Registry)









South	South Puget Sound Drift Cell 127 (Colvos Passage)							
NAU #	Dominant Process (DP)	DP Stressors	Controlling Factors (CF)	CF Stressors	Prioritization Recommendations			
45	Wave Deposition		Water Quality		Protect & Conserve & Restore			
44	Sediment Source/Transport	Armoring Pilings Groins	Wave Energy (Open)	Armoring Pilings	Conserve & Restore & Restore Site Processes			
43	Sediment Source/Transport	Armoring Pilings	Wave Energy (Open)	Armoring Pilings	Conserve & Restore & Restore Site Processes			
42	Sediment Source/Transport	Armoring Boat Launches Pilings	Substrate		Protect & Conserve & Restore			
41	Sediment Source/Transport	Armoring Boat Launches Pilings	Substrate		Conserve & Restore & Restore Site Processes			
40	Sediment Source/Transport	Armoring Pilings	Wave Energy (Open)	Armoring Pilings	Protect & Conserve & Restore			
39	Fluvial Deposition				Protect & Conserve & Restore			
38	Fluvial Deposition	Armoring Pilings	Substrate		Conserve & Restore & Restore Site Processes			
37	Sediment Source/Transport	Armoring Pilings Marinas	Wave Energy (Open)	Armoring Pilings Marinas	Restore & Restore Site Processes			

South	South Puget Sound Drift Cell 127 (Colvos Passage)							
NAU #	Dominant Process (DP)	DP Stressors	Controlling Factors (CF)	CF Stressors	Prioritization Recommendations			
36	Sediment Source/Transport	Armoring Pilings	Substrate		Conserve & Restore			
35	Sediment Source/Transport	Armoring Boat Launches Pilings	Wave Energy (Open)	Armoring Pilings	Conserve & Restore & Restore Site Processes			
34	Sediment Source/Transport	Armoring Boat Launches Pilings	Substrate		Conserve & Restore & Restore Site Processes			
33	Wave Deposition	Armoring	Substrate		Protect & Conserve & Restore			
32	Sediment Source/Transport	Armoring Pilings	Substrate		Conserve & Restore & Restore Site Processes			
31	Fluvial Deposition	Armoring	Substrate		Protect & Conserve & Restore			
30	Sediment Source/Transport	Armoring	Light		Protect & Conserve & Restore			
29	Sediment Source/Transport	Armoring Pilings	Substrate		Conserve & Restore			
28	Wave Erosion (Open)	Armoring Pilings	Substrate	Navigation Channel	Restore & Restore Site Processes			
27	Fluvial Deposition	Armoring Pilings	Substrate	Navigation Channel	Restore & Restore Site Processes			
26	Wave Erosion (Open)	Armoring Pilings	Substrate	Navigation Channel	Conserve & Restore			
25	Wave Deposition	Armoring Pilings	Substrate	Navigation Channel	Restore & Restore Site Processes			
24	Sediment Source/Transport	Armoring Pilings	Wave Energy (Open)	Armoring Pilings	Protect & Conserve & Restore			
23	Wave Erosion				Protect & Conserve & Restore			
22	Sediment Source/Transport				Protect & Conserve & Restore			
21	Wave Erosion				Protect & Conserve & Restore			
20	Wave Deposition		Frequency of		Protect & Conserve			

South Puget Sound Drift Cell 127 (Colvos Passage)							
NAU #	Dominant Process (DP)	DP Stressors	Controlling Factors (CF)	CF Stressors	Prioritization Recommendations		
			Disturbance		& Restore		
19	Wave Deposition				Protect & Conserve & Restore		
18	Fluvial Deposition				Protect & Conserve & Restore		
17	Sediment Source/Transport	Armoring Pilings	Wave Energy (Open)	Armoring Pilings	Protect & Conserve & Restore		
16	Sediment Source/Transport	Armoring Boat Launches	Substrate		Conserve & Restore & Restore Site Processes		
15	Sediment Source/Transport		Substrate		Conserve & Restore		
14	Fluvial Deposition	Armoring	Frequency of Disturbance	Overhanging Structures	Conserve & Restore		
13	Sediment Source/Transport	Armoring Boat Launches Pilings Groins	Wave Energy (Open)	Armoring Pilings	Restore & Restore Site Processes		
12	Sediment Source/Transport		Water Quality		Protect & Conserve & Restore		
11	Wave Deposition	Armoring Pilings	Substrate	Navigation Channel	Restore		
10	Tidal Erosion, Wave Deposition	Armoring	Water Quality		Protect & Conserve & Restore		
490	Wave Deposition	Armoring	Substrate	Navigation Channel	Conserve & Restore		
9	Sediment Source/Transport	Pilings	Substrate	Navigation Channel	Restore & Restore Site Processes		
8	Sediment Source/Transport	Armoring Boat Launches	Substrate	Navigation Channel	Restore		
7	Sediment Source/Transport	Armoring Boat Launches	Substrate	Navigation Channel	Restore		
6	Fluvial Deposition	Armoring Boat Launches Pilings	Substrate		Conserve & Restore & Restore Site Processes		

South	South Puget Sound Drift Cell 127 (Colvos Passage)							
NAU #	Dominant Process (DP)	DP Stressors	Controlling Factors (CF)	CF Stressors	Prioritization Recommendations			
5	Fluvial Deposition	Armoring Groins	Substrate		Protect & Conserve & Restore & Restore Site Processes			
4	Fluvial Deposition	Armoring Groins	Substrate		Conserve & Restore & Restore Site Processes			
3	Sediment Source/Transport	Armoring Boat Launches	Substrate		Conserve & Restore & Restore Site Processes			
2	Sediment Source/Transport				Protect & Conserve & Restore			

#### South Puget Sound Drift Cell 128 (Olalla Estuary )

**Drift Cell Disturbance Score:** Low (1)

Length (miles): 1.35 % Armored: <1%

**Geomorphic Type:** Embayment

Fluvial Influences (PSNERP #s): 40709, 40711, 40708

**Terrestrial Veg:** Closed Canopy– 65.95%, Non-forest – 25.37%, Other Natural Veg – 8.68%

Overhanging Veg: 75-100%

Marine Veg: Salt marsh (continuous)

Public Access: 1 boat ramp beach access

**Current Population Est.:** 0 **Future Population Est.:** 0

% of Total Parcels in Drift Cell Vacant/Underutilized: 37%

Priority Species/Habitat: Unknown

Historic Marsh(area sq ft)/Channel Loss (length ft): 0 / 409

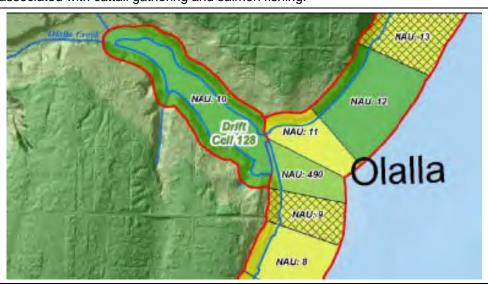
Shoreform Change: None

Critical Areas: Mod. and High Geologic Hazard, Wetlands, Cat. 2 CARA

Land Use: Rural Protection, WA. Water Service Co., Leaking Underground Storage Tank, Port of

Bremerton; conservation easement

**Known Cultural and Historic Resources:** Activity referent to a village at the mouth of Olalla Creek, associated with cattail gathering and salmon fishing.



South	South Puget Sound Drift Cell 128 (Olalla Estuary)							
NAU #	Dominant Process (DP)	DP Stressors	Controlling Factors (CF)	CF Stressors	Prioritization Recommendations			
10	Tidal Erosion/Wave Deposition	Armoring	Water Quality		Protect & Conserve & Restore			

#### South Puget Sound Drift Cell 1 (Burley Lagoon)

**Drift Cell Disturbance Score:** Low (1)

Length (miles): 2.9 % Armored: 0%

Geomorphic Type: Embayment

Fluvial Influences (PSNERP #s): 30012, 30007, 30001(Burley), 30010

Terrestrial Veg: Closed Canopy- 33.16%, Non-forest - 23.82%, Other Natural Veg - 43.82%;

Noxious- Purple Loosestrife, Knotweed

Overhanging Veg: 0-25%

Marine Veg: Salt Marsh fringe (continuous)

Public Access: 1 Undeveloped beach access

**Current Population Est: 70** 

**Future Build-out Population Est: 113** 

% of Total Parcels in Drift Cell Vacant/Underutilized: 35%

Priority Species/Habitat: Chinook, Chum, Coho, Steelhead, Bald Eagle, Lagoon, Hardshell

Clam, Osprey, Mountain Quail

Historic Marsh ( area sq ft) /Channel Loss (length ft): 0 / 7181

Shoreform Change: None

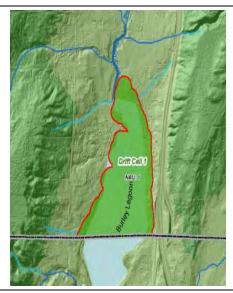
Critical Areas: Cat.2 CARA, Mod. Geologic Hazard, Frequently Flooded Area, Wetland, Stream

(F) (NF)

Land Use: Rural Protection, Port of Bremerton, Leaking Underground Storage Tank, Private

Wells

Known Cultural and Historic Resources: None/Unknown



South Puget Sound Drift Cell 1 (Burley Lagoon)							
NAU #	Dominant Process (DP)	DP Stressors	Controlling Factors (CF)	CF Stressors	Prioritization Recommendations		
1	Fluvial Dep./ Wave Dep.	Pilings	Water Quality	Water Quality	Protect & Conserve & Restore		

#### South Puget Sound Drift Cell 103 (N Blake Island)

**Drift Cell Disturbance Score:** Low (1)

**Length (miles):** 1.08 mi. **% Armored:** 0%

Geomorphic Type: Open Shore

Fluvial Influences (PSNERP #s): 40327, 40328, 40679

**Terrestrial Veg:** Closed Canopy– 91.47%, Non-forest – 0.12%, Other Natural Veg – 8.40%

Overhanging Veg: 50-75%

Marine Veg: Eelgrass fringe (continuous), Kelp (patchy)

Public Access: 1 Park
Current Population Est: 0

**Future Build-out Population Est:** 0

% of Total Parcels in Drift Cell Vacant/Underutilized: 0%

Priority Species/Habitat: Area of Ecological Significance, Bald Eagle, Surf Smelt/Sand Lance

spawn area

Historic Marsh(area sq ft)/Channel Loss (length ft): 0 / 0

Shoreform Change: 0 Critical Areas: Stream (N)

Land Use: Rural Residential; west end Approved Shellfish Harvest Area, east end Conditionally

Approved Shellfish Harvest Area

Known Cultural and Historic Resources: Artifacts



South Puget Sound Drift Cell 103 (N Blake Island)								
NAU #	Dominant Process (DP)	DP Stressors	Controlling Factors (CF)	CF Stressors	Prioritization Recommendations			
177	Wave Deposition	*	Frequency of Disturbance	*	Protect & Conserve & Restore			
176	Sediment Source/Transport	*	Frequency of Disturbance	*	Protect & Conserve & Restore			

# South Puget Sound Drift Cell 103 (N Blake Island) NAU Dominant Process (DP) DP Controlling CF Stressors Factors (CF) Stressors Factors (CF) Stressors Recommendations

#### South Puget Sound Drift Cell 104 (Blake Jetty)

**Drift Cell Disturbance Score**: High (3)

**Length (miles):** 4315 ft. **% Armored:** 41%

Geomorphic Type: Open Shore

Fluvial Influences (PSNERP #s): 40328, 40332, 40336

Terrestrial Veg: Closed Canopy-38.06%, Non-forest - 55.69%, Other Natural Veg - 6.25%

Overhanging Veg: 75 – 100%

Marine Veg: Eelgrass fringe (continuous)

Public Access: 1 Park (w/Marina)
Current Population Est: 0

**Future Build-out Population Est:** 0

% of Total Parcels in Drift Cell Vacant/Underutilized: 0%

Priority Species/Habitat: Area of Ecological Significance, Bald Eagle

Historic Marsh(area sq ft)/Channel Loss (length ft): 0 / 306

**Shoreform Change:** -1564 (Shoreform Absent)

Critical Areas: Stream (N), Wetland

Land Use: Rural Residential; 305(b) Waters of Concern; at marina Prohibited Shellfish Harvest

Area, south end Conditionally Approved

Known Cultural and Historic Resources: Historical Debris



South	South Puget Sound Drift Cell 104 (Blake Jetty)						
NAU Dominant DP Controlling CF Prioritization Recommendat							
175	Wave Deposition		Wave Energy	Armoring	Enhance & Create & Restore Site		

South	South Puget Sound Drift Cell 104 (Blake Jetty)								
NAU #	Dominant Process (DP)	DP Stressors	Controlling Factors (CF)	CF Stressors	Prioritization Recommendations				
		Armoring Pilings Marinas	(Open)	Pilings Marinas Heavily Modified Areas	Processes				
174	Urban Modified	*	Wave Energy (Open)	Armoring Heavily Modified Areas	Enhance & Create				
173	Wave Deposition	Armoring Pilings	Substrate	*	Enhance				

#### South Puget Sound Drift Cell 105 (E.Blake Island)

**Drift Cell Disturbance Score:** Low (1)

**Length (miles):** 0.51 % **Armored:** 0%

Geomorphic Type: Open Shore

Fluvial Influences (PSNERP #s): 40336, 40338

Terrestrial Veg: Closed Canopy - 100%, Non-forest - 0%, Other Natural Veg - 0%

Overhanging Veg: 75-100%

Marine Veg: Eelgrass fringe (continuous), Kelp (patchy)

Public Access: 1 Park
Current Population Est: 0

Future Build-out Population Est: 0

% of Total Parcels in Drift Cell Vacant/Underutilized: 0%

Priority Species/Habitat: Area of Ecological Significance, Bald Eagle

Historic Marsh(area sq ft)/Channel Loss (length ft): 0 / 0

Shoreform Change: 0

Critical Areas: Mod. Geohazard area

Land Use: Rural Residential; Approved Shellfish Harvest Area

Known Cultural and Historic Resources: Unknown



South	South Puget Sound Drift Cell 105 (E.Blake Island)								
NAU #	Dominant Process (DP)	DP Stressors	Controlling Factors (CF)	CF Stressors	Prioritization Recommendations				
172	Sediment Source/Transport	*	Frequency of Disturbance	*	Protect & Conserve & Restore				
171	Sediment Source/Transport	*	Frequency of Disturbance	*	Protect & Conserve & Restore				

#### South Puget Sound Drift Cell 106 (S.Blake Island)

**Drift Cell Disturbance Score:** Low (1)

Length (miles): 0.73 % Armored: 0%

Geomorphic Type: Open Shore

Fluvial Influences (PSNERP #s): 40340, 40326

Terrestrial Veg: Closed Canopy- 100%, Non-forest - 0%, Other Natural Veg - 0%

Overhanging Veg: 75-100%

**Marine Veg:** Eelgrass fringe (patchy), Kelp (continuous, patchy)

**Public Access:** 1 Park **Current Population Est:** 0

Future Build-out Population Est: 0

% of Total Parcels in Drift Cell Vacant/Underutilized: 0%

Priority Species/Habitat: Area of Ecological Significance, Bald Eagle

Historic Marsh(area sq ft)/Channel Loss (length ft): 0 / 0

**Shoreform Change:** 0

Critical Areas: Mod. Geohazard area, Stream (U)

Land Use: Rural Residential; Approved Shellfish Harvest Area

Known Cultural and Historic Resources: Other



South Puget Sound Drift Cell 106 (S.Blake Island)								
NAU #	Dominant Process (DP)	DP Stressors	Controlling Factors (CF)	CF Stressors	Prioritization Recommendations			
170	Sediment Source/Transport	*	Frequency of Disturbance	*	Protect & Conserve & Restore			
169	Sediment Source/Transport	*	Substrate	Navigation Channel	Conserve & Restore			

#### South Puget Sound Drift Cell 126 (W.Blake Island)

**Drift Cell Disturbance Score:** Low (1)

Length (miles): 0.88 % Armored: 0%

Geomorphic Type: Open Shore

Fluvial Influences (PSNERP #s): 40326, 40679

Terrestrial Veg: Closed Canopy-92.12%, Non-forest - 0%, Other Natural Veg - 7.88%

Overhanging Veg: 75-100%

Marine Veg: Eelgrass fringe (continuous), Kelp (patchy)

Public Access: 1 Park
Current Population Est: 0

Future Build-out Population Est: 0

% of Total Parcels in Drift Cell Vacant/Underutilized: 0%

Priority Species/Habitat: Area of Ecological Significance, Bald Eagle, Surf Smelt/Sand Lance

spawn area

Historic Marsh(area sq ft)/Channel Loss (length ft): 0 / 188

**Shoreform Change:** 0

Critical Areas: Mod. Geohazard area

Land Use: Rural Residential; south end Approved Shellfish Harvest Area, north end

Conditionally Approved Shellfish Harvest Area

Known Cultural and Historic Resources: Artifacts



South	South Puget Sound Drift Cell 126 (W.Blake Island)						
NAU Dominant DP Controlling CF Prioritization Recommendation							
168	Sediment Source/Transport	Pilings	Substrate	Navigation Channel	Protect & Conserve & Restore		
167	Wave Deposition	*	Substrate	*	Conserve & Restore		

#### 3.3.2 Freshwater Shoreline

#### 3.3.2.1 Gorst Creek

GORST CREEK PSNERP Watershed # 41500 PHYSICAL ENVIRONMENT						
Water Flow Processes		Water Quality	Riparian Habitat			
Landscape (Watershed)	Site (Shoreline Jurisdiction)	Kitsap County Health District	Vegetation, LWD, Soils, etc.			
Delivery: Importance: Moderate-High Impairment: Moderate-High Synthesis: Restoration 2X Surface Storage: Importance: Moderate-High Impairment: High Synthesis: Restoration 2 Groundwater Recharge: Importance: Moderate-High Impairment: High Synthesis: Restoration 2 Groundwater Discharge: Importance: Moderate Impairment: High Synthesis: Restoration-Least Impact 1 Water Flow Synthesis: Importance: Moderate-High Impairment: High Synthesis: Restoration-Least Impact 1 Water Flow Synthesis: Importance: Moderate-High Impairment: High Synthesis: Restoration 2	- 1991-1996: Instream flows ranged from a mean discharge (cfs) of 17.5-67.0; min: 1.6 cfs; max: 238 cfs (Haring, 2000).  - Mean annual flow over 20 cfs  - Consumptive water appropriation is subject to minimum instream flows established in WAC 173-515-030.	<ul> <li>- 2009: Improving statistical trends for long term and stationary trends short term (3 years) trends for fecal coliform bacteria</li> <li>- No health advisory but failed part two of the Washington State water quality standard. Current water quality is moderate with some periods of elevated bacteria levels.</li> <li>- 305(b): DO(5), FC(4B), pH(1)</li> <li>- 303(d): DO</li> </ul>	<ul> <li>Soils: Peat and gravels</li> <li>Riparian condition is poor from the creek's mouth to river mile 0.8, with encroachment of businesses and backyards (minimum and optional jurisdiction) (Haring, 2000).</li> <li>LWD is poor and consists mainly of deciduous species in lower 2 miles of creek. Little pool diversity in this reach (Haring, 2000).</li> <li>Substrate in the mainstem is rated as fair, however slides in Parish Creek contribute fines downstream (Haring, 2000).</li> <li>The unnamed tributary in the optional jurisdiction contains good substrate and rearing habitat conditions upstream of the SR 3 fish passage barrier (Haring, 2000).</li> </ul>			

GORST CREEK PSNERP Watershed # 41500 PHYSICAL ENVIRONMENT						
Water Flow Processes		Water Quality	Riparian Habitat			
Landscape (Watershed)	Site (Shoreline Jurisdiction)	Kitsap County Health District	Vegetation, LWD, Soils, etc.			
			- Commercial timber is the primary land use in the watershed (managed by the City of Bremerton); other land uses are residential development, commercial industry and highway corridors (SR 2 and SR 16).			

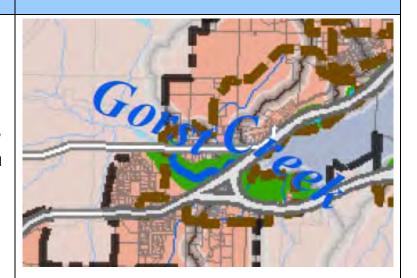
GORST CREEK PSNERP Watershed # 41500 BIOLOGICAL RESOURCES					
Salmonids	Species	Noxious/Invasive Species	Other Designations		
Known Present	Known Present	Known Present	Non-regulatory		
- Chinook (1)	- Shorebird concentrations	- Knotweed	- Category C Refugia		
- Chum	- Waterfowl concentrations				
- Coho	- Osprey (2)				
- Steelhead (1)	- Bald Eagle (1)				
- Cutthroat	- Great Blue Heron (2)				

GORST CREEK PSNERP Watershed # 41500 LAND USE (BUILD ENVIRONMENT)					
Land Use	Watershed Land Cover	Publicly Owned Lands	Critical Areas	Modifications & Utilities	
Comprehensive Plan Designations	PSNERP (Watersheds)		Regulated	Shoreline Jurisdiction Only	
Landscape (watershed): - Limited Area of More Intense Rural Development - Rural Residential - Public Facility - Urban High-intensity Commercial/Mixed Use - Urban Low-density Residential - Urban Industrial  Site (minimum shoreline jurisdiction): - Limited Area of More Intense Rural Development - Urban High-intensity Commercial/Mixed Use - Urban Low-density Residential  Site (optional shoreline jurisdiction): - Limited Area of More Intense Rural Development - Urban High-intensity Commercial/Mixed Use	Area: 6159 Stream Miles: 32 Drains to Drift Cell #: 34 Pasture: 5 Scrub/Shrub: 525 Grassland: 159 Wetland: 176 Deciduous: 258 Evergreen: 3532 Mixed: 661 Total Forested: 4451 72.30% Total Impervious: 817 13.30%	- Jarstad Park, City of Bremerton (adjacent to minimum jurisdiction area)  - Public access at Jarstad Park, picnic area	- Moderate Geologic Hazard (partial in minimum and optional jurisdiction)  - CARA Cat. 1 (minimum jurisdiction)  - CARA Cat. 2 (optional jurisdiction)  - Streams (Type-F)  - Wetlands  - Class 1 and 2 Wildlife Habitat Conservation Area	- Port of Bremerton  - Clifton Water System  - State cleanup site (4 nearby locations)  - Upstream of minimum jurisdiction area, at river mile 0.75 two Chinook rearing ponds and two yearling fall Chinook raceways are operated by the Suquamish Tribe.  - Three fish passage barriers identified in optional jurisdiction area. One is a culvert under SR 3 with a significant drop at outlet; two additional barrier culverts upstream.  - The Gorst Creek Restoration Projectreplaced 700 feet of concrete channel with 1000 feet of builtmeandering channel, in Jarstad Park (upstream/outside of minimum	

#### GORST CREEK PSNERP Watershed # 41500 LAND USE (BUILD ENVIRONMENT) **Watershed Land Cover Publicly Owned Lands Critical Areas** Land Use **Modifications & Utilities** Residential jurisdiction). Vacant/Underutilized Parcels: 14% - State highway 3 is located within minimum Commercial jurisdiction Vacant/Underutilized Parcels: 45% - State highways 3 and 16 is located within optional jurisdiction - Roads that intersect jurisdiction: W. Bellfair Valley Rd.

## GORST CREEK PSNERP Watershed # 41500 RECOMMENDATIONS

- Promote sustainable forestry throughout the watershed
- Restore natural channel configuration and floodplain function in the lower 0.8 miles; seek removal or relocation of approximately six businesses and 10-12 residences that encroach on the natural floodplain
- Restore functional riparian zones from the mouth to the old diversion site at RM 0.8
- Reduce impacts of road crossings, including indentified fish passage barriers, increased stormwater runoff to surface waters, water quality impacts from stormwater runoff and increased fine sediment delivery from road surfaces and associated ditch maintenance
- Implement Low Impact Development strategies, including stormwater water quantity control and water quality treatment for stormwater runoff, particularly those areas just upstream of SR 3
- Assess condition and life expectancy of 600-foot long culvert under fill just upstream of SR 3; prevent collapse of culvert and ensure continued fish passage
- Develop and implement a LWD strategy in the lower 2.3 miles of Gorst Creek to provide LWD presence and habitat diversity
- Identify and correct sources of fecal coliform contamination
- Water Flow Management :
  - Delivery: Re-establish natural cover or use other green
  - Storage: Re-establish natural hydrology by plugging ditches that drain wetlands and restore natural outlet and native vegetation to slow water; re-establish overbank flooding by removing dikes/levees or raising incised channel and removing any floodplain fill
  - Groundwater Recharge: Avoid/minimize impacts to recharge areas through clustering and provide native cover on balance of site to facilitate infiltration. Existing urban development can be retrofitted using green infrastructure measures such as permeable pavement or rain gardens
  - Groundwater Discharge: Reduce pumpage levels in areas that are important recharge areas and restore natural discharge patterns by plugging/removing ditches and fill



### 3.3.2.2 Blackjack Creek

BLACKJACK CREEK PSNERP Watershed # 40370 PHYSICAL ENVIRONMENT					
Water Flow Processes		Water Quality	Riparian Habitat		
Landscape (Watershed)	Site (Shoreline Jurisdiction)	Kitsap County Health District	Vegetation, LWD, Soils, etc.		
Delivery: Importance: Moderate-High/ Moderate-High/ Moderate-High Impairment: High/ High/ Moderate-High Synthesis: Restoration 2/ Restoration 2/ Restoration 2X Surface Storage: Importance: Moderate/ High/ High Impairment: High/ High/ High Synthesis: Restoration-Least Impact 1/ Restoration/ Restoration Groundwater Recharge: Importance: Moderate-High/ High/ Moderate Impairment: High/ Moderate-High/ Low Synthesis: Restoration 2/ Restoration 1/ Protection 3 Groundwater Discharge: Importance: Moderate-High/ Moderate-High/ Moderate-High Impairment: High/ High/ Moderate-High Synthesis: Restoration 2/ Restoration 2/ Restoration 2X Water Flow Synthesis: Importance: Moderate/ High/ High Impairment: High/ High/ High Impairment: High/ High/ High Synthesis: Restoration-Least Impact 1/	- 1993 mean discharge 14.9 cfs; min: 4.5 cfs, 74 cfs  - 1994 mean discharge 13.5 cfs, min: 4.1 cfs, max: 65 cfs (recorded by Kitsap Public Utility District, 2000) (monitored downstream of jurisdiction)  - No further consumptive water appropriation since 1960 (Haring, 2000).	<ul> <li>- 2009: Statistical stationary trends for long term and short term (3 years) trends for fecal coliform bacteria</li> <li>- 305(b): DO(5), FCB(5), pH(2)</li> <li>- 303(d) listed for DO and FCB</li> <li>- No health advisory but failed part two of the Washington State water quality standard. Current water quality is poor with periods of elevated bacteria levels.</li> <li>- Kitsap County Public Works, SSWM program Benthic Macroinvertebrate Biological Monitoring</li> <li>■ 1998-2006 data indicate overall moderate biotic integrity with a range of BIBI scores, 30-40 (monitoring station is downstream of shoreline jurisdiction)</li> </ul>	<ul> <li>Soils: Peat, till and gravels</li> <li>From the creek's mouth to Sedgwick Road the riparian condition is considered fair, with mixed woody vegetation and limited trail access. In this reach the creek is located within a steep ravine (Haring, 2000).</li> <li>From Sedgwick Road upstream agriculture encroaches on the riparian area and vegetation is lacking (Haring, 2000).</li> <li>Upstream of Sedgwick Rd. riparian vegetation is also lacking. At river mile 3.5 LWD placement and fencing has been done by KCD and WDFW.</li> <li>LWD presence is limited in the upper watershed (Haring, 2000).</li> <li>Substrate in lower portion considered to be good; however concerns about watershed erosion, slides, vegetation removal, and sedimentation risks (Haring, 2000).</li> </ul>		

BLACKJACK CREEK PSNERP Watershed # 40370 PHYSICAL ENVIRONMENT						
Water Flow Processes Water Quality Riparian Habitat						
Landscape (Watershed)	Site (Shoreline Jurisdiction)	Kitsap County Health District	Vegetation, LWD, Soils, etc.			
Restoration/ Restoration			Land use in the surrounding area is dominated by agriculture, several farms and residential development.			

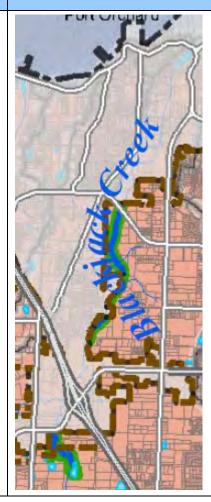
BLACKJACK CREEK PSNERP Watershed # 40370 BIOLOGICAL RESOURCES					
Salmonids	Species	Noxious/Invasive Species	Other Designations		
Known Present	Known Present	Known Present	Non-regulatory		
- Coho - Steelhead (1)	- Mountain Quail - Bald Eagle (1)	- Watershed: Giant Hogweed, Tansy Ragwort, Canada Thistle, Bull Thistle, Knotweed	- Category D Refugia (majority of minimum and optional jurisdiction)		
			- Category B Refugia (small length of mainstem in north and optional jurisdiction area in south)		

#### **BLACKJACK CREEK PSNERP Watershed # 40370** LAND USE (BUILD ENVIRONMENT) **Publicly Owned Lands Critical Areas** Land Use **Watershed Land Cover** Modifications & Utilities **Comprehensive Plan PSNERP** (Watersheds) Regulated **Shoreline Jurisdiction Designations** Only Landscape (watershed): 40370 - None - Streams (Type-F) - Port of Bremerton - Urban Low-density Area: 7781 Residential Stream Miles: 28 - Frequently Flooded - Water Service Areas - Urban High-intensity Areas Drains to Drift Cell #: 34 (minimum jurisdiction): Commercial/Mixed Use - -Clifton Waterworks. Pasture: 169 - Public Facility Annapolis Water - Wetlands (primarily in Scrub/Shrub: 264 - Rural Wooded District optional jurisdiction) Grassland: 399 - Rural Protection (optional jurisdiction): - Rural Residential Wetland: 352 **KPUD Navy Yard** - Moderate Geologic Deciduous: 607 Park; private wells Hazard (in northern reach Site (minimum shoreline Evergreen: 2985 of iurisdiction area jurisdiction): Mixed: 903 - Blackjack Creek is between SE Lund Ave. - Urban Low-density Total Forested: 4495 and SE Sedgwick Rd.) (not ditched through Residential present in optional agricultural areas, namely 57.80% - Rural Protection jurisdiction except for short upstream of Sedgwick Rd. Total Impervious: 2066 Site (optional shoreline reach north of SW Lider The floodplain function is 26.60% jurisdiction): maintained overall (Haring, Rd.) - Rural Protection 2000) - Rural Residential - CARA Category 2, and - Slides, and agriculture Category 1 Residential are contributing to silt Vacant/Underutilized deposition downstream - Class 1 Wildlife Habitat Parcels: 43% Conservation Area - State cleanup site Commercial Vacant/Underutilized - Federal superfund Parcels: 3% cleanup site (southwest of SE Sedgwick Rd./ Geiger Rd. SE intersection) - SE Sedgwick Rd. (major

BLACKJACK CREEK PSNERP Watershed # 40370 LAND USE (BUILD ENVIRONMENT)						
Land Use	Watershed Land Cover	Publicly Owned Lands	Critical Areas	Modifications & Utilities		
Comprehensive Plan Designations	PSNERP (Watersheds)		Regulated	Shoreline Jurisdiction Only		
				road) intersects minimum jurisdiction area		
				- Roads that intersect jurisdiction:		
				<ul> <li>SW Dogwood Rd, SE Lider Rd, Sidney Rd SW</li> </ul>		

# BLACKJACK CREEK PSNERP Watershed # 40370 RECOMMENDATIONS

- Reduce habitat impacts on agricultural lands; develop and implement farm plans that restore stream functions; correct areas that have unrestricted livestock access.
- Reduce impacts of road crossings including increased stormwater runoff to surface waters, water quality impacts from stormwater runoff, and increased fine sediment delivery from road surfaces and associated ditch maintenance.
- Implement low impact development, including stormwater water quantity control and water quality treatment for stormwater runoff; remediate existing stormwater impacts to the channel.
- Restore natural channel configuration and floodplain function through the channelized areas (upstream of Sedgwick Rd).
- Restore functional riparian zones throughout watershed with emphasis on agricultural area upstream of Sedgwick Rd.
- Identify and correct sources of fecal coliform contamination.
- Water Flow Management :
  - Delivery: Re-establish natural cover or use other green infrastructure measures
  - Storage: Re-establish natural hydrology by plugging ditches that drain wetlands and restore natural outlets and native vegetation to slow water; reestablish overbank flooding by removing dikes/levees or raising incised channel. Also, remove any floodplain fill.
  - Groundwater Recharge: Locate higher-intensity development in areas with lower permeability. Otherwise, select land use activities that minimize the use of impervious surfaces. This includes agriculture and clustered lowdensity residential development
  - Groundwater Discharge: Reduce pumpage levels in areas that are important recharge areas; restore natural discharge patterns by plugging/removing ditches and fill



### 3.3.2.3 Square Lake

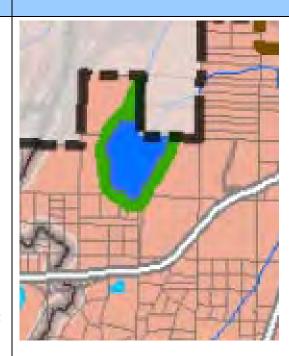
SQUARE LAKE PSNERP Watershed # 40370 PHYSICAL ENVIRONMENT						
Water Flow Processes		Water Quality	Riparian Habitat			
Landscape (Watershed	Site (Shoreline Jurisdiction)	Kitsap County Health District	Vegetation, LWD, Soils, etc.			
Delivery: Importance: Moderate-High Impairment: Moderate-High Synthesis: Restoration 2X	- 60 acres - approx. 0.51 miles shoreline length	- 305(b): Invasive Exotic Species (4C)	Soils: Peat and till     Shoreline jurisdiction is almost entirely within Square Lake State			
Surface Storage: Importance: Moderate-High Impairment: Moderate-High Synthesis: Restoration 2X			Park. Surrounding land use outside of the jurisdiction is rural residential, more intense development like McMormick			
Groundwater Recharge: Importance: Moderate Impairment: Moderate Synthesis: Protection 3-Restoration			Woods to the northeast, and to the west Coulter Creek Heritage Park.			
Groundwater Discharge: Importance: Moderate-High Impairment: Moderate-High Synthesis: Restoration 2X						
Water Flow Synthesis:						
Importance: Moderate-High						
Impairment: Moderate-High						
Synthesis: Restoration 2X						

SQUARE LAKE PSNERP Watershed # 40370 BIOLOGICAL RESOURCES					
Salmonids	Salmonids Species Noxious/Invasive Species Other Designations				
Known Present	nown Present Known Present Known Present Non-regulatory				
- Coho	- Mountain Quail - Bald Eagle (1)	- Watershed: Giant Hogweed, Tansy Ragwort, Canada Thistle, Bull Thistle, Knotweed	- Category B Refugia		

SQUARE LAKE PSNERP Watershed # 40370 LAND USE (BUILD ENVIRONMENT)							
Land Use	Watershed Land Cover	Publicly Owned Lands	Critical Areas	Modifications & Utilities			
Comprehensive Plan Designations	PSNERP (Watersheds)		Regulated	Shoreline Jurisdiction Only			
Landscape (watershed):  - Urban Low-Density Residential  - Urban High-intensity Commercial/Mixed Use -Public Facility  - Rural Wooded  - Rural Protection  - Rural Residential  Site (shoreline jurisdiction):  - Public Facility  Residential Vacant/Underutilized Parcels: 14%	40370 Area: 7781 Stream Miles: 28 Drains to Drift Cell #: 34 Pasture: 169 Scrub/Shrub: 264 Grassland: 399 Wetland: 352 Deciduous: 607 Evergreen: 2985 Mixed: 903 Total Forested: 4495 57.80% Total Impervious: 2066	- Square Lake State Park (237 acres)	- Streams (Type-F) - Wetlands - Moderate geologic hazard (entire) - CARA Category 2 - Lakes (Type-F)	- Port of Bremerton  - Boat ramp in Square Lake State Park at south end of lake  - Roads that intersect jurisdiction:  • Square Lake Rd SW			
Vacant/Underutilized Parcels: 14%	Total Impervious: 2066 26.60%						

# SQUARE LAKE PSNERP Watershed # 40370 RECOMMENDATIONS

- Reduce impacts of road crossings including increased stormwater runoff to surface waters, water quality impacts from stormwater runoff, and increased fine sediment delivery from road surfaces and associated ditch maintenance.
- Implement low impact development, including stormwater water quantity control and water quality treatment for stormwater runoff; remediate existing stormwater impacts to the channel.
- Water Flow Management :
  - Delivery: Re-establish natural cover or use other green infrastructure measures
  - Storage: Re-establish natural hydrology by plugging ditches that drain wetlands and restore natural outlets and native vegetation to slow water; re-establish overbank flooding by removing dikes/levees or raising incised channel. Also, remove any floodplain fill.
  - Groundwater Recharge: Locate higher-intensity development in areas with lower permeability. Otherwise, select land use activities that minimize the use of impervious surfaces. This includes agriculture and clustered lowdensity residential development
  - Groundwater Discharge: Reduce pumpage levels in areas that are important recharge areas; restore natural discharge patterns by plugging/removing ditches and fill



### 3.3.2.4 Curley Creek and Associated Wetland

CURLEY CREEK and ASSOCIATED WETLAND PSNERP Watershed # 40347 PHYSICAL ENVIRONMENT				
Water Flow Processes		Water Quality	Riparian Habitat	
Landscape (Watershed)	Site (Shoreline Jurisdiction)	Kitsap County Health District	Vegetation, LWD, Soils, etc.	
Delivery: Importance: Moderate-High Impairment: Moderate-High Synthesis: Restoration 2X Surface Storage: Importance: Moderate Impairment: Moderate-High Synthesis: Restoration-Least Impact 2 Groundwater Recharge: Importance: Moderate-High Impairment: Moderate Synthesis: Protection 2-Restoration Groundwater Discharge: Importance: Moderate-High Impairment: Moderate-High Synthesis: Restoration 2X Water Flow Synthesis: Importance: Moderate-High Impairment: Moderate-High Impairment: Moderate-High Synthesis: Restoration 2X	- Exhibits low summer flows with potential of drying up or limiting fish passage (Haring, 2000)  - Closed to further consumptive water appropriation during June 15-October 15 (WAC 173-515-040)	- 2009: Statistical stationary trends for long term and short term (3 years) trends for fecal coliform bacteria  - 305(b): DO(5), FCB(5), Temp.(5), pH(1)  - 303(d)a;DO, FCB, Temperature  - No health advisory but failed part two of the Washington State water quality standard. Current water quality is moderate. In 2007 a pollution investigation and correction project was completed to address sources of fecal bacteria.  - Periods of low dissolved oxygen and elevated temperature in Curley Creek are believed to be due to the creek's origin in Long Lake, which naturally lowers dissolved oxygen and increases temperatures.	- Slopes: Till, High Slopes, Advanced Outwash and Peat  - Headwaters are in wetlands north of Long Lake, which are also shared with Ollala Creek. Long Lake acts as a hydrological buffer during peak flows, moderating effects on habitat downstream (Haring, 2000).  - From the river's mouth upstream to Sedgwick Rd. the riparian buffers are composed of mixed forest and are of generally good condition. From Sedgwick Rd. upstream to Long Lake the riparian condition is heavily affected by agriculture, with high abundance of invasive blackberry, lack of riparian buffers (Haring, 2000).  - LWD condition is good with key large pieces downstream of Sedgwick Rd. There has been	
		- KCPW, SSWM program Benthic Macroinvertebrate Biological	recruitment of LWD in this reach and north of Sedgwick Rd. to Long Lake. However, in this latter	

Water Flow Processes		Water Quality	Riparian Habitat
Landscape (Watershed)	Site (Shoreline Jurisdiction)	Kitsap County Health District	Vegetation, LWD, Soils, etc.
		<ul> <li>Monitoring</li> <li>2000-06 data indicate overall moderate-high biotic integrity with a range of BIBI scores, 27-44 (monitoring station is near the creek's mouth)</li> <li>There was only 1 occurrence of a high score (2003)</li> </ul>	reach LWD abundance and condition is poor (Haring, 2000).  - Substrates are mainly cobble from river mouth upstream to rive mile (RM) 1.0. From RM 1.0-1.9 are generally stable and this reach has majority of spawning gravels Upstream of Sedgwick Rd. substrate is generally natural sand/ silt (Haring, 2000).  - Surrounding land use is rural residential and agriculture.

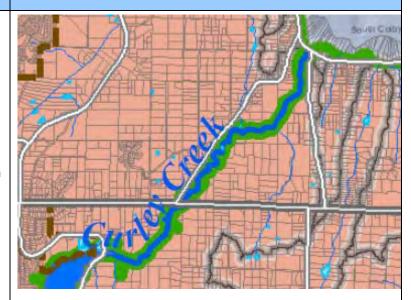
CURLEY CREEK and ASSOCIATED WETLAND PSNERP Watershed # 40347 BIOLOGICAL RESOURCES			
Salmonids Species Noxious/Invasive Species Other Designations			
Known Present	Known Present	Known	Non-regulatory
- Chinook (1) - Chum - Coho - Steelhead (1)	- Mountain Quail - Osprey (2) - Bald Eagle (1)	- Knotweed - Watershed: Knotweed, Purple Loosestrife, Knapweed, Tansy Ragwort	- Category C Refugia

CURLEY CREEK and ASSOCIATED WETLAND PSNERP Watershed # 40347 LAND USE (BUILD ENVIRONMENT)				
ned Land Cover	Publicly Owned Lands	Critical Areas	Modifications & Utilities	
P (Watersheds)		Regulated	Shoreline Jurisdiction Only	
Miles: 32 Drift Cell #: 29 196 hrub: 260 nd: 274 1: 209 us: 1469 en: 2153 1754 brested: 5376 62.30% pervious: 2056 23.80%	- None	- Moderate Geologic Hazard (partial: from creek's mouth upstream approximately 1.5 miles)  - Wetlands (small pockets near creek's mouth, southeast of Locker Rd. SE, south of SE Sedgwick Rd., east of Long Lake Rd. SE)  - Frequently Flooded Area  - Streams (Type-F)  - CARA Category 2	- Manchester Water District 11; private wells  - Port of Manchester  - Fish passage barrier approximately 1 mile north of river's mouth (weir with flow notch)  - SE Sedgwick Rd. (major road) intersects jurisdiction  - Roads that intersect jurisdiction:  Banner Rd SE, SE Southworth Dr, Locker Rd SE, SE Sedgwick Rd	
u ei 17	s: 1469 n: 2153 754 ested: 5376 62.30% ervious: 2056	s: 1469 n: 2153 754 ested: 5376 62.30% ervious: 2056	SE)  SE)  SE)  SE)  - Frequently Flooded Area  - Streams (Type-F)  - CARA Category 2	

## CURLEY CREEK and ASSOCIATED WETLAND PSNERP Watershed # 40347

#### **RECOMMENDATIONS**

- Reduce habitat impacts on agricultural lands, including development and implementation of farm plans that restore stream functions
- Reduce impacts of road crossings, including indentified fish passage barriers, increased stormwater runoff to surface waters, water quality impacts from stormwater runoff and increased fine sediment delivery from road surfaces and associated ditch maintenance
- Maintain water chemistry and aquatic vegetation in Long Lake in a manner that protects salmonid habitat conditions in the lake and downstream
- Develop and implement a short-term LWD strategy to provide LWD presence and habitat diversity until full riparian function is restored, particularly upstream of Sedgwick Rd.
- Restore functional riparian zones throughout watershed, particularly in disturbed areas upstream of Sedgwick Rd; restore historic wetlands and off-channel habitat
- Evaluate fish passage status of weir with flow notch just upstream of mouth of Unnamed 15.0187; implement corrective actions as warranted
- Protect integrity of natural estuary
- Water Flow Management :
  - Delivery: Re-establish natural cover or use other green infrastructure measures
  - Storage: Re-establish natural hydrology by plugging ditches that drain wetlands and restore natural outlets and native vegetation to slow water; re-establish overbank flooding by removing dikes/levees or raising incised channel. Also, remove any floodplain fill.
  - Groundwater Recharge: Locate higher-intensity development in areas with lower permeability. Otherwise, select land use activities that minimize the use of impervious surfaces. This includes agriculture and clustered low-density residential development
  - Groundwater Discharge: Reduce pumpage levels in areas that are important recharge areas; restore natural discharge patterns by plugging/removing ditches and fill



### 3.3.2.5 Long Lake and Associated Wetland

Water Flow Processes		Water Quality	Riparian Habitat
Landscape (Watershed)	Site (Shoreline Jurisdiction)	Kitsap County Health District	Vegetation, LWD, Soils, etc.
Delivery: Importance: MH/ MH Impairment: MH/ MH Synthesis: R2X/ R2X	-339 acres - 12-feet maximum depth - 5.1 miles shoreline length	2009: Met the E.Coli standard, FCB (3)	- Soils: Till, Peat, Lacustrine, Advanced Outwash  - Much of these wetlands acts as
Surface Storage: Importance: M/ M Impairment: MH/ MH Synthesis: RLI2/ RLI2		- Two public health advisories were issued due to Potently Toxic Blue-Green Algae	headwaters for Ollala and Curle Creek. During peak flows the wetland tenuates the flow downstream and affects habitat
Groundwater Recharge: Importance: MH/ M Impairment: L/ MH Synthesis: P2/ RLI2		- Classified as 'eutrophic' (poor water clarity, with high plant and animal production)	impacts (Haring, 2000).  - Surrounding land use is rural
Groundwater Discharge: Importance: MH/ M Impairment: MH/ MH Synthesis: R2X/ RLI2		- 305(b): Invasive Exotic Species(4C), FC(2)	residential and agriculture. Residential development surrounds lake.
Water Flow Synthesis: Importance: MH/ M Impairment: MH/ MH Synthesis: R2X/ RLI2		- Excessive aquatic plants and algae present (DOE Lake Monitoring Program, 1997)	- Long Lake acts as a hydrologic buffer during peak flows, moderating effects on habitat downstream (Haring, 2000).

#### LONG LAKE and ASSOCIATED WETLAND PSNERP Watershed # 40347, 40711 **BIOLOGICAL RESOURCES** Salmonids **Species Noxious/Invasive Species Other Designations Present** Present Non-regulatory - Coho - Mountain Quail - Watershed: Knotweed, Purple - Category C Refugia (Ollala) Loosestrife, Knapweed, Tansy -Chum -Waterfowl Concentrations Ragwort, Giant Hogweed - Steelhead (1) - Osprey (2) - Large populations of introduced - Cutthroat - Bald Eagle (1) game fish exist in lake and may pose a predation problem for juvenile salmonids

#### **PSNERP Watershed # 40347, 40711** LONG LAKE and ASSOCIATED WETLAND LAND USE (BUILD ENVIRONMENT) **Land Use Watershed Land Cover Publicly Owned Lands** Critical Areas Modifications & Utilities **Comprehensive Plan** Regulated Shoreline Jurisdiction PSNERP (Watersheds) **Designations** Only Landscape (watershed): - Long Lake Regional 40347 40711 - WA Water Service Co.: County Park (24.8 acres) WA Water-Long Lake View - Rural Protection - Moderate Geologic Est 1-5; Long Lake - Rural Residential Hazard (partial: west and 8632 4770 Area: Annapolis Water District; east shore), High Geologic - Public Facility - WDFW Public Access Stream Miles: 32 22 private wells - Urban Low-density Hazard (partial: short (concrete boat launch for Drains to sections of southwest Residential motorized boats) - Urban High-intensity Drift Cell #: 29 128 shore) - Port of Bremerton Commercial/Mixed Use Pasture: 196 121 - Public Fishing Access on - Mineral Resource - Wetlands (wetland Scrub/Shrub: 260 208 west shore at Long Lake Long Lake Boat Launch, pockets at north end, west concrete boat launch 274 315 Park Grassland: Site (shoreline jurisdiction): of Long Lake Rd. SE) Wetland: 209 192 Deciduous: 1469 675 - Aerial review shows - Rural Protection - Frequently Flooded Area numerous docks (approx. Evergreen: 2153 1455 - Rural Residential 77) along shoreline 1754 1136 Mixed: - Public Facility - Streams (Type-F) Total -Lake - Airstrip at SE Fragaria Forested: 5376 3265 Residential Rd. and SE Olalla Valley - CARA Cat. 2, Cat. 1 Vacant/Underutilized 62% 69% Rd. is adjacent but outside Parcels: 21% of jurisdiction Total - Class 1 and 2 Wildlife Impervious: 2056 659 Habitat Conservation Area - Agricultural activities 24% impact riparian buffer and 14% floodplain. Roads that intersect iurisdiction: SE Knutsen Ln. SE Mullenix Rd, Long Lake Rd., Domar Dr.

# LONG LAKE and ASSOCIATED WETLAND PSNERP Watershed # 40347, 40711 RECOMMENDATIONS

- Water Flow Management:
  - Delivery: Re-establish natural cover or use other green infrastructure measures
  - Storage: Re-establish natural hydrology by plugging ditches that drain wetlands and restore natural outlets and native vegetation to slow water; re-establish overbank flooding by removing dikes/levees or raising incised channel. Also, remove any floodplain fill.
  - Groundwater Recharge: Locate higher-intensity development in areas with lower permeability. Otherwise, select land use activities that minimize the use of impervious surfaces. This includes agriculture and clustered low-density residential development
  - Groundwater Discharge: Reduce pumpage levels in areas that are important recharge areas; restore natural discharge patterns by plugging/removing ditches and fill
- Maintain water chemistry and aquatic vegetation in Long Lake in a manner that protects salmonid habitat conditions in the lake and downstream
- Restore functional riparian zones throughout watershed



#### 3.3.2.6 Mace Lake

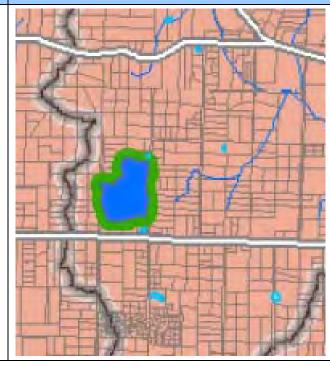
MACE LAKE PSNERP Watershed # 40711 PHYSICAL ENVIRONMENT				
Water Flow Processes		Water Quality	Riparian Habitat	
Landscape (Watershed)	Site (Shoreline Jurisdiction)	Kitsap County Health District	Vegetation, LWD, Soils, etc.	
Delivery: Importance: Moderate-High Impairment: Moderate-High Synthesis: Restoration 2X	-	None     Aerial review shows high densities of aquatic plant growth	- Soils: Peat  - Residential development surrounds the lake.	
Surface Storage: Importance: Moderate Impairment: Moderate-High Synthesis: Restoration-Least Impact 2		defisities of aquatic plant growth	surrounds the lake.	
Groundwater Recharge: Importance: Moderate-High				
Impairment: Low				
Synthesis: Protection 2				
Groundwater Discharge: Importance: Moderate-High				
Impairment: Moderate-High Synthesis: Restoration 2X				
Water Flow Synthesis:				
Importance: Moderate-High Impairment: Moderate-High Synthesis: Restoration 2X				

MACE LAKE PSNERP Watershed # 40711 BIOLOGICAL RESOURCES					
Salmonids	Salmonids Species Noxious/Invasive Species Other Designations				
Present	Present		Non-regulatory		
- Unknown	- Wood Duck	- Watershed: Knotweed, Giant Hogweed	- None		

MACE LAKE PSNERP Watershed # 40711 LAND USE (BUILD ENVIRONMENT)					
Land Use	Watershed Land Cover	Publicly Owned Lands	Critical Areas	Modifications & Utilities	
Comprehensive Plan Designations	PSNERP (Watersheds)		Regulated	Shoreline Jurisdiction Only	
Landscape (watershed): - Rural Protection - Rural Residential - Public Facility - Mineral Resource Site (shoreline jurisdiction): - Rural Protection  Residential Vacant/Underutilized Parcels: 21%	40711 Area: 4770 Stream Miles: 22 Drains to Drift Cell #: 128 Pasture: 121 Scrub/Shrub: 208 Grassland: 315 Wetland: 192 Deciduous: 675 Evergreen: 1455 Mixed: 1136 Total Forested: 3266 68.50% Total Impervious: 659 13.80%	- None	- Wetlands (entire)  - Lakes (Type-N)  - CARA Category 2	<ul> <li>- WA Water Service Co.; private wells</li> <li>- Port of Bremerton</li> <li>- Aerial review shows no shoreline docks</li> <li>- Roads that intersect jurisdiction:</li> <li>- Fagerud Rd SE</li> </ul>	

# MACE LAKE PSNERP Watershed # 40711 RECOMMENDATIONS

- Water Flow Management :
  - Delivery: Re-establish natural cover or use other green infrastructure measures
  - Storage: Re-establish natural hydrology by plugging ditches that drain wetlands and restore natural outlets and native vegetation to slow water; re-establish overbank flooding by removing dikes/levees or raising incised channel. Also, remove any floodplain fill.
  - Groundwater Recharge: Locate higher-intensity development in areas with lower permeability. Otherwise, select land use activities that minimize the use of impervious surfaces. This includes agriculture and clustered low-density residential development
  - Groundwater Discharge: Reduce pumpage levels in areas that are important recharge areas; restore natural discharge patterns by plugging/removing ditches and fill



## 3.3.2.7 Burley Creek

BURLEY CREEK PSNERP Watersh PHYSICAL ENVIRONMENT	Cd # 50001		
Water Flow Processes		Water Quality	Riparian Habitat
Landscape (Watershed)	Site (Shoreline Jurisdiction)	Kitsap County Health District	Vegetation, LWD, Soils, etc.
Delivery: Importance: Moderate-High/ Moderate-High Impairment: Moderate-High/ High Synthesis: Restoration 2X/ Restoration 2 Surface Storage: Importance: Moderate-High/ Moderate-High Impairment: Moderate-High/ High Synthesis: Restoration 2X/ Restoration 2 Groundwater Recharge: Importance: Moderate-High/ High Impairment: Moderate/ Moderate-High Synthesis: Protection 2-Restoration / Restoration 1 Groundwater Discharge: Importance: High/ Moderate-High Impairment: High/ High Synthesis: Restoration/ Restoration 2 Water Flow Synthesis: Importance: Moderate-High/ Moderate-High Impairment: Moderate-High/ High Synthesis: Restoration 2X/ Restoration 2	- Closed to further consumptive water appropriation (WAC 173-515-040)  - 1991-1999: Instream flows ranged from 17.5-42.7 cfs for mean discharge, min: 8.2 cfs, max: 308 cfs. Of particular note is increase in flows beginning in 1996, a potential result of increased stormwater runoff.  - Mean annual flow greater than 20 cfs at lowest reach	- 2009: Statistical stationary trends for long term and short term (3 years) trends for fecal coliform bacteria  - 305(b): Estuary- DO(5), FCB(4B), pH (2) Bear Creek-DO(5), FCB(4B), pH(1) To SW Swofford Ln- FCB(2) To end of jurisdiction- FCB(4B)  - 303(d): DO  - KCPW, SSWM program Benthic Macroinvertebrate Biological Monitoring  • 2000-04 data indicate overall moderate biotic integrity with a range of BIBI scores, 31-40 (monitoring station is in the optional shoreline jurisdiction)  - The Burley Watershed /Prevention Restoration Project was completed in 2001 to deal with pollution problems arising from failing septic systems and poor livestock management	<ul> <li>Soils: Till and peat (within minimum jurisdiction area)</li> <li>Soils: Lacustrine, peat and gravels (within optional jurisdiction area)</li> <li>Riparian condition is poor from river's mouth to river mile 0.75 (minimum jurisdiction area) with high-density rural development (Haring, 2000).</li> <li>Riparian condition is fair with a dominating component of deciduous trees from river mile 0.75-2; riparian condition is poor upstream of river mile 2, heavily impacted by agriculture (optional jurisdiction area) (Haring, 2000)</li> <li>Substrate is poor from river's mouth to Oak St. (within minimum and optional jurisdiction). Upstream of Oak St. gravel quality is generally good (optional jurisdiction) (Haring, 2000).</li> </ul>

# BURLEY CREEK PSNERP Watershed # 30001 BIOLOGICAL RESOURCES

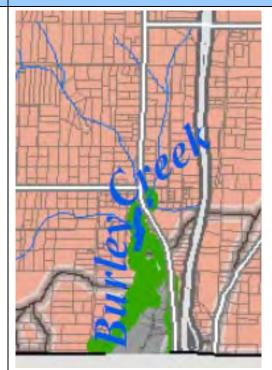
Salmonids	Species	Noxious/Invasive Species	Other Designations
Known Present	Known Present	Known Present	Non-regulatory
- Chinook (1) (minimum jurisdiction area and southern reach of optional jurisdiction area, upstream to SE Burley Olalla Rd.)	- Osprey (2)	- Knotweed  - Watershed: Tansy Ragwort, Knotweed, Butterfly Bush, Canada	- Category D Refugia
- Chum (minimum jurisdiction area and southern reach of optional jurisdiction area, upstream to SE Burley Olalla Rd.)		Thistle	
- Coho (minimum and optional jurisdiction areas)			
- Steelhead (1) (minimum and optional jurisdiction areas)			

BURLEY CREEK PSNE LAND USE (BUILD ENVIR				
Land Use	Watershed Land Cover	Publicly Owned Lands	Critical Areas	Modifications & Utilities
Comprehensive Plan Designations	PSNERP (Watersheds)		Regulated	Shoreline Jurisdiction Only
Landscape (watershed): - Rural Protection - Rural Residential - Public Facility -Mineral Resource  Site (minimum shoreline jurisdiction): - Rural Residential  Site (optional shoreline jurisdiction): - Rural Protection -Rural Residential  Residential Vacant/Underutilized Parcels: 28%	Area: 6642 Stream Miles: 22 Drains to Drift Cell #: 1 Pasture: 302 Scrub/Shrub: 267 Grassland: 256 Wetland: 200 Deciduous: 1016 Evergreen: 2014 Mixed: 1028 Total Forested: 4058 61.10% Total Impervious: 1541 23.20%	- Burley Park, Kitsap County (adjacent to but outside of minimum jurisdiction area)	- Moderate Geologic Hazard (in optional jurisdiction area, partial: primarily in reach that crosses SE Burley Olalla Rd.)  - CARA Category 1 and 2 (minimum jurisdiction area)  - CARA Category 2 (optional jurisdiction area)  - Streams (Type-F)  - Wetlands (in optional jurisdiction area)  - Frequently Flooded Area  - Class 1 and 2 Wildlife Habitat Conservation Area	- Port of Bremerton  - WA Water Service Co.; private wells  - Significant amount of channelization (Haring. 2000)  - Complete fish passage barrier at Bethel-Burley Rd. crossing (identified by KCPW, prioritized as #3/35) (minimum jurisdiction)  - Two partial fish passage barriers at Burley-Olalla Rd. and Bethel-Burley SE Rd. crossings (identified by KCPW, prioritized as #32 and #33 /35) (optional jurisdiction)  - Impacts to water quality due to agricultural and livestock use of the riparian buffers, and lack of best management practices

BURLEY CREEK PSNERP Watershed # 30001 LAND USE (BUILD ENVIRONMENT)					
Land Use	Watershed Land Cover	Publicly Owned Lands	Critical Areas	Modifications & Utilities	
Comprehensive Plan Designations	PSNERP (Watersheds)		Regulated	Shoreline Jurisdiction Only	
				- Roads that intersect minimum jurisdiction: Bethel Burley Rd Se, Se Spruce Rd, Se Fenton Rd  - Roads that intersect optional jurisdiction: Bethel Burley Rd SE, SE Oak Rd, Se Burley Olalla Rd, SE Holman Rd	

## BURLEY CREEK PSNERP Watershed # 30001 RECOMMENDATIONS

- Implement LID, including stormwater water quantity control and water quality treatment for stormwater runoff
- Reduce habitat impacts on agricultural lands, including development and implementation of farm plans that restore stream functions
- Reduce impacts of road crossings, including indentified fish passage barriers, increased stormwater runoff to surface waters, water quality impacts from stormwater runoff and increased fine sediment delivery from road surfaces and associated ditch maintenance
- Prioritize and correct identified fish passage barrier throughout watershed
- Restore natural channel configuration in channelized portions
- Implement a comprehensive program to prevent unrestricted livestock access to Burley Creek and tributaries
- Develop and implement a LWD strategy in the lower two miles of Burley Creek to provide LWD presence and habitat diversity
- Restore riparian presence and function on Burley Creek from mouth to river mile (RM) 0.75 and upstream of RM 2.0; encourage conifer regeneration in deciduous stands from RM 0.75-2.0 that historically had a coniferous component
- Ensure that County Roads Department maintain roadside ditches in a manner that does not result in fine sedimentation into creeks
- Identify and correct sources of fecal coliform contamination of freshwater
- Water Flow Management :
  - Delivery: Re-establish natural cover or use other green infrastructure measures
  - Storage: Re-establish natural hydrology by plugging ditches that drain wetlands and
    restore natural outlets and native vegetation to slow water; re-establish overbank
    flooding by removing dikes/levees or raising incised channel. Also, remove any
    floodplain fill.
  - Groundwater Recharge: Locate higher-intensity development in areas with lower permeability. Otherwise, select land use activities that minimize the use of impervious surfaces. This includes agriculture and clustered low-density residential development
  - Groundwater Discharge: Reduce pumpage levels in areas that are important recharge areas; restore natural discharge patterns by plugging/removing ditches and fill



### 3.3.2.8 Horseshoe Lake

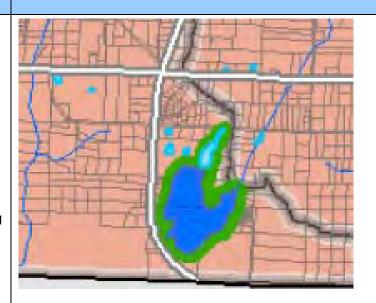
Water Flow Processes		Water Quality	Riparian Habitat
Landscape (Watershed)	Site (Shoreline Jurisdiction)	Kitsap County Health District	Vegetation, LWD, Soils, etc.
<b>Delivery:</b> Importance: Moderate-High Impairment: High Synthesis: Restoration 2	- 40 acres - mean depth 12 ft max depth 20 ft.	Meso-eutrophic classification (water that is periodically cloudy with algae growth, and has moderate plant and animal	- Soils: South shore is mainly till north shore comprised of mainly gravels and peat
Surface Storage: Importance: Moderate Impairment: High	<ul><li>- volume 480 acre-ft</li><li>-1.3 miles shoreline (DOE website)</li></ul>	production)  - 2009: met E.coli standard; no	- General lack of riparian vegetation due to development and cleared land for public facilities
Synthesis: Restoration- Least Impact 1		swimmers itch; 33 cases of waterborne in late July illness (Norovirus).	
Groundwater Recharge: Importance: High			
Impairment: Moderate-High			
Synthesis: Restoration 1			
Groundwater Discharge: Importance: Moderate-High			
Impairment: High Synthesis: Restoration 2			
Water Flow Synthesis:			
Importance: Moderate-High			
Impairment: High Synthesis: Restoration 2			

#### HORSESHOE LAKE PSNERP Watershed # 30008 BIOLOGICAL RESOURCES Salmonids **Species Noxious/Invasive Species Other Designations Known Present Known Present Known Present** Non-regulatory - Unknown - Osprey (2) - Nuttall's waterweed, yellow flag - None iris, lake quillwort, spreading - Mountain Quail rush, water-purslane, stonewort, fragrant waterlily, reed canarygrass, slender pondweed, big floating bladderwort (DOE website) - Watershed: Tansy/Ragwort, Bull Thistle, Butterfly Bush (KCNWP)

#### **HORSESHOE LAKE PSNERP Watershed # 30008** LAND USE (BUILD ENVIRONMENT) **Publicly Owned Lands Critical Areas** Land Use **Watershed Land Cover** Modifications & Utilities **Comprehensive Plan PSNERP** (Watersheds) Regulated **Shoreline Jurisdiction Designations** Only - Multiple SFRs and floats Landscape (watershed): - Cat.2 CARA (entire) 30008 - Horseshoe Lake County Park (39 acres at SW along shoreline and within - Rural Residential Area: 6741 shore, swimming, picnic, wetland areas - Rural Industrial - Frequently Flooded Area Stream Miles: 20 trails, playground, ballfield; - Mineral Resource Drains to closed 10/1-3/31 annually) - Public Facility - Pier/floats at "Miracle - Moderate Geologic Drift Cell #: MINTER Ranch" Hazard (north west and Pasture: 23 - Horseshoe Lake WDFW Site (shoreline jurisdiction): north east shores) Scrub/Shrub: 390 Public Access (concrete - Channel connecting lake - Rural Residential boat launch, motorized Grassland: 371 to wetland off of NE shore. boat use, open end of April - Wetland Wetland: 253 north tip crosses SW thru October) Residential Spruce Rd. Deciduous: 239 Vacant/Underutilized - Class 2 Wildlife Habitat Parcels: 25% Evergreen: 3287 Conservation Area - Horseshoe Ave SW and Mixed: 869 SW Lake St. (and roads Total Forested: 4395 w/in Park) within - Lake 65.00% jurisdiction area Total Impervious: 1226 18.00% - Port of Bremerton - Private wells

## HORSESHOE LAKE PSNERP Watershed # 30008 RECOMMENDATIONS

- Insure proper manure storage and animal access from horse camp
- Boater education to keep from spreading aquatic invasive species to other waterbodies
- Water Flow Management :
  - Delivery: Re-establish natural cover or use other green
  - Storage: Re-establish natural hydrology by plugging ditches that drain wetlands and restore natural outlet and native vegetation to slow water; re-establish overbank flooding by removing dikes/levees or raising incised channel and removing any floodplain fill
  - Groundwater Recharge: Avoid/minimize impacts to recharge areas through clustering and provide native cover on balance of site to facilitate infiltration. Existing urban development can be retrofitted using green infrastructure measures such as permeable pavement or rain gardens
  - Groundwater Discharge: Reduce pumpage levels in areas that are important recharge areas and restore natural discharge patterns by plugging/removing ditches and fill



### 3.3.2.9 Wicks Lake and Associated Wetland

WICKS LAKE and ASSOCIATED WETLAND PSNERP Watershed #30008 PHYSICAL ENVIRONMENT					
Water Flow Processes		Water Quality	Riparian Habitat		
Landscape (Watershed)	Site (Shoreline Jurisdiction)	Kitsap County Health District	Vegetation, LWD, Soils, etc.		
Delivery: Importance: Moderate-High Impairment: Moderate-High Synthesis: Restoration 2X	- approx. 9 acres	- 2009: met E.coli standards; no other reported problems; no nutrient data available	- Riparian vegetation intact (visual of map); small cleared access at Park parking lot, some dirt roads/trials (?) within jurisdiction		
Surface Storage: Importance: Low Impairment: Moderate-High Synthesis: Least Impact 2			- Soils: Peat, Till, some gravels		
Groundwater Recharge: Importance: Moderate					
Impairment: Low Synthesis: Protection 3					
Groundwater Discharge: Importance: Moderate-High Impairment: Moderate-High					
Synthesis: Restoration 2X					
Water Flow Synthesis: Importance: Moderate Impairment: Moderate-High Synthesis: Restoration-Least Impact 2					

WICKS LAKE and ASSOCIATE BIOLOGICAL RESOURCES	WICKS LAKE and ASSOCIATED WETLAND PSNERP Watershed #30008 BIOLOGICAL RESOURCES					
Salmonids	Salmonids Species Noxious/Invasive Species Other Designations					
Known Present	Known Present Known Present Known Present Non-regulatory					
- Unknown	- Osprey (2) - Mountain Quail	- Watershed: Bull and Canada Thistle, Tansy, Butterfly Bush	- None			

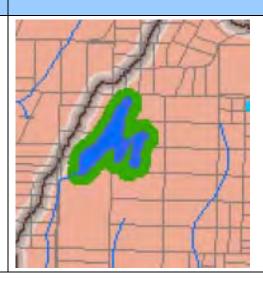
WICKS LAKE and ASSOCIATED WETLAND PSNERP Watershed #30008					
LAND USE (BUILD ENVIRO	Watershed Land Cover	Publicly Owned Lands	Critical Areas	Modifications & Utilities	
Comprehensive Plan Designations	PSNERP (Watersheds)		Regulated	Shoreline Jurisdiction Only	
Landscape (watershed): - Rural Residential - Rural Industrial - Mineral Resource - Public Facility	30008 Area: 6741 Stream Miles: 20 Drains to Drift Cell #: MINTER	- Wicks Lake County Park (100 acres, walking trails, water access)	- Cat. 2 CARA (entire)  - Wetland  - Class 2 Wildlife Habitat	- some trails, gravel parking lot - Port of Bremerton	
Site (shoreline jurisdiction): - Public Facility  Residential Vacant/Underutilized Parcels: 0%	Pasture: 23 Scrub/Shrub: 390 Grassland: 371 Wetland: 253 Deciduous: 239 Evergreen: 3287 Mixed: 869 Total Forested: 4395 65.00% Total Impervious: 1226		- Class 2 Wildlife Habitat Conservation Area  - Lake	- City of Port Orchard- McCormick Woods water	
	18.00%				

## WICKS LAKE and ASSOCIATED WETLAND PSNERP Watershed #30008

### **JURISDICTION MAP**

### **RECOMMENDATIONS**

- Water Flow Management :
  - Delivery: Re-establish natural cover or use other green infrastructure measures
  - Storage: Least Impact to Processes
  - Groundwater Recharge: Locate higher-intensity development in areas with lower permeability. Otherwise, select land use activities that minimize the use of impervious surfaces. This includes agriculture and clustered low-density residential development.
  - Groundwater Discharge: Reduce pumpage levels in areas that area important recharge areas. Restore natural discharge patterns by plugging/removing ditches or fill.



## 3.3.2.10 Big Lake (McCormick Woods)

PHYSICAL ENVIRONMENT Water Flow Processes		Water Quality	Riparian Habitat
Landscape (Watershed)	Site (Shoreline Jurisdiction)	Kitsap County Health District	Vegetation, LWD, Soils, etc.
Delivery: Importance: Moderate-High Impairment: Moderate	- Lake over 20 acres and associated wetlands	- None	- Soils:Harstine Gravelly Loam (Wetland Delineation Report, Dueker)
Synthesis: Protection 2-Restoration			
Surface Storage: Importance: Moderate			- Small island in southeast bend (lake elevation at 440', island up
Impairment: Moderate			to 450')
Synthesis: Protection 3-Restoration			
Groundwater Recharge: Importance: Moderate			
Impairment: Low			
Synthesis: Protection 3			
Groundwater Discharge: Importance: Moderate			
Impairment: Moderate			
Synthesis: Protection 3-Restoration			
Water Flow Synthesis:			
Importance: Moderate Impairment: Moderate Synthesis: Protection 3-Restoration			

BIG LAKE (McCormick Woods) PSNERP Watershed # 30009 BIOLOGICAL RESOURCES					
Salmonids	Species	Noxious/Invasive Species	Other Designations		
Known Present	Known Present	Known Present	Non-regulatory		
- None/Unknown	- Osprey (2) - Western Toad (2) - Pacific Pond Turtle (1) - Mountain Quail	- Watershed: Tansy, Butterfly Bush	- Area of Ecological Significance		

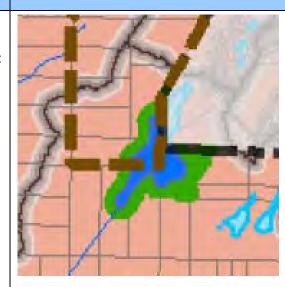
BIG LAKE (McCormick Woods) PSNERP Watershed # 30009 LAND USE (BUILD ENVIRONMENT)					
Land Use	Watershed Land Cover	Publicly Owned Lands	Critical Areas	Modifications & Utilities	
Comprehensive Plan Designations	PSNERP (Watersheds)		Regulated	Shoreline Jurisdiction Only	
Landscape (watershed): - Rural Wooded - Rural Residential - Public Facility - Incorporated City	30009 Area: 7856 Stream Miles: 33 Drains to Drift Cell #: ROCKY	- Coulter Creek Heritage Park (1195 acres, undeveloped; southern half of lake, plus land to the west)	- Cat.2 CARA - Wetland - Class 1 and 2 Wildlife	- Adjacent to existing McCormick Woods development (esp. McCormick West)	
Site (shoreline jurisdiction): - Urban Low-Density Residential - Public Facility - Incorporated City  Residential Vacant/Underutilized Parcels: 25%	Pasture: 4 Scrub/Shrub: 604 Grassland: 235 Wetland: 390 Deciduous: 52 Evergreen: 5632 Mixed: 447 Total Forested: 6131		Habitat Conservation Area - Lake	- City of Port Orchard- McCormick Woods water	
raiceis. 2070	78.00% Total Impervious: 393 5.00%				

## BIG LAKE (McCormick Woods) PSNERP Watershed # 30009

### **JURISDICTION MAP**

### **RECOMMENDATIONS**

- Water Flow Management :
  - Delivery: For new development, protect forest cover through clustering of structures, roads, utilities and limit clearing to approximately 35% of a site
  - Storage: Protect and maintain existing condition by preventing development in floodplains or depressional wetlands and limit sediment transport into depressional wetlands by maintaining adequate buffers
  - Groundwater Recharge: Locate higher-intensity development in areas with lower permeability.
     Otherwise, select land use activities that minimize the use of impervious surfaces. This includes agriculture and clustered low-density residential development.
  - Groundwater Discharge: Protect and maintain discharge areas by preventing development that will permanently alter natural discharge patterns (impervious structures and surfaces). Other uses such as agriculture should avoid use of ditches in discharge zones.



## 3.3.2.11 Oakridge Lake

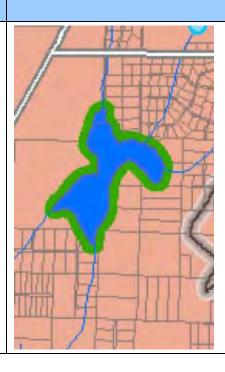
Water Flow Processes		Water Quality	Riparian Habitat
Landscape (Watershed)	Site (Shoreline Jurisdiction)	Kitsap County Health District	Vegetation, LWD, Soils, etc.
Delivery: Importance: Moderate-High/Moderate-High Impairment: Moderate/Moderate Synthesis: Protection 2-Restoration / Protection 2-Restoration Surface Storage: Importance: Moderate/Low Impairment: Moderate/Moderate Synthesis: Protection 3-Restoration / Conservation 2 Groundwater Recharge: Importance: Moderate/Moderate Impairment: Low/Low Synthesis: Protection 3/Protection 3 Groundwater Discharge: Importance: Moderate/Low Impairment: Moderate/Low Impairment: Moderate/Moderate Synthesis: Protection 3-Restoration /Conservation 2 Water Flow Synthesis: Importance: Moderate/Moderate Impairment: Moderate/Moderate Impairment: Moderate/Moderate Synthesis: Protection 3-Restoration	- Lake over 20 acres and associated wetlands	- None	- Recently logged, only a buffer of riparian vegetation around the wetland/lake - Soils: Peat, Till

OAKRIDGE LAKE PSNERP Watershed # 30009 BIOLOGICAL RESOURCES					
Salmonids	Salmonids Species Noxious/Invasive Species Other Designations				
Known Present	Known Present Non-regulatory				
- Coho	- Osprey (2) - Western Toad (2) - Pacific Pond Turtle (1) - Mountain Quail	- Watershed: Tansy, Butterfly Bush	- None		

OAKRIDGE LAKE PSNERP Watershed # 30009 LAND USE (BUILD ENVIRONMENT)					
Land Use	Watershed Land Cover	Publicly Owned Lands	Critical Areas	Modifications & Utilities	
Comprehensive Plan Designations	PSNERP (Watersheds)		Regulated	Shoreline Jurisdiction Only	
Landscape (watershed): - Rural Wooded - Rural Residential - Public Facility - Incorporated City  Site (shoreline jurisdiction): - Rural Wooded - Rural Residential	30009 Area: 7856 Stream Miles: 33 Drains to Drift Cell #: ROCKY Pasture: 4 Scrub/Shrub: 604 Grassland: 235 Wetland: 390	- None	- Cat.2 CARA (north shore)  - Moderate Geologic Hazard (partial west shore)  - Wetland  - Class 1 and 2 Wildlife Habitat Conservation Area	- End of Bear Track Lon, some SFRs  - Logged, small buffer intact (100-170') (aerial images)  - Port of Bremerton  - Private Wells	
Residential Vacant/Underutilized Parcels: 21%	Deciduous: 52 Evergreen: 5632 Mixed: 447 Total Forested: 6131 78.00% Total Impervious: 393 5.00%		Habitat Conservation Area	- Private vveiis	

# OAKRIDGE LAKE PSNERP Watershed # 30009 RECOMMENDATIONS

- Water Flow Management:
  - Delivery: For new development, protect forest cover through clustering of structures, roads, utilities and limit clearing to approximately 35% of a site
  - Storage: Protect and maintain existing condition by preventing development in floodplains or depressional wetlands and limit sediment transport into depressional wetlands by maintaining adequate buffers
  - Groundwater Recharge: Locate higher-intensity development in areas with lower permeability. Otherwise, select land use activities that minimize the use of impervious surfaces. This includes agriculture and clustered low-density residential development.
  - Groundwater Discharge: Protect and maintain discharge areas by preventing development that will permanently alter natural discharge patterns (impervious structures and surfaces). Other uses such as agriculture should avoid use of ditches in discharge zones.



### 3.3.2.12 Lake Flora

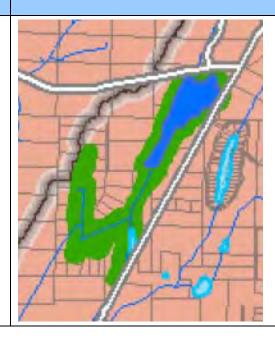
LAKE FLORA PSNERP Watershed #30009 PHYSICAL ENVIRONMENT					
Water Flow Processes		Water Quality	Riparian Habitat		
Landscape (Watershed)	Site (Shoreline Jurisdiction)	Kitsap County Health District	Vegetation, LWD, Soils, etc.		
Delivery: Importance: Moderate-High Impairment: Moderate Synthesis: Protection 2-Restoration	- Lake (?) over 20 acres	- None	- Soils: Peat; Till  - Some surrounding areas logged with approx. 130' buffer; one or		
Surface Storage: Importance: Moderate Impairment: Moderate			two tree width buffers from some SFRs and cleared land		
Synthesis: Protection 3-Restoration			- North wetland holds standing		
Groundwater Recharge: Importance: Moderate			water; land between north and south sections is dryer (till)		
Impairment: Low			, , ,		
Synthesis: Protection 3					
Groundwater Discharge: Importance: Moderate					
Impairment: Moderate					
Synthesis: Protection 3-Restoration					
Water Flow Synthesis:					
Importance: Moderate					
Impairment: Moderate					
Sythesis:Protection 3-Restoration					

LAKE FLORA PSNERP Watershed #30009 BIOLOGICAL RESOURCES					
Salmonids	Salmonids Species Noxious/Invasive Species Other Designations				
Known Present	Known Present	Known Present	Non-regulatory		
- Coho	<ul><li>Osprey (2)</li><li>Western Toad (2)</li><li>Pacific Pond Turtle (1)</li><li>Mountain Quail</li></ul>	- Watershed: Tansy, Butterfly Bush	- None		

LAKE FLORA PSNERP Watershed #30009 LAND USE (BUILD ENVIRONMENT)					
Land Use	Watershed Land Cover	Publicly Owned Lands	Critical Areas	Modifications & Utilities	
Comprehensive Plan Designations	PSNERP (Watersheds)		Regulated	Shoreline Jurisdiction Only	
Landscape (watershed): - Rural Wooded - Rural Residential - Public Facility	30009 Area: 7856 Stream Miles: 33 Drains to	- None	- Cat.2 CARA (entire)  - Moderate Geologic Hazard (partial)	- Port of Bremerton - Private Wells	
<ul><li>Incorporated City</li><li>Site (shoreline jurisdiction):</li><li>Rural Wooded</li></ul>	Drift Cell #: ROCKY Pasture: 4 Scrub/Shrub: 604 Grassland: 235		- Wetlands  - Class 1 and 2 Wildlife Habitat Conservation Area	- One SFR within jurisdiction	
Residential Vacant/Underutilized Parcels: 22%	Wetland: 390 Deciduous: 52 Evergreen: 5632 Mixed: 447		- Stream (F)		
	Total Forested: 6131 78.00% Total Impervious: 393 5.00%				

# LAKE FLORA PSNERP Watershed #30009 RECOMMENDATIONS

- Water Flow Management :
  - Delivery: For new development, protect forest cover through clustering of structures, roads, utilities and limit clearing to approximately 35% of a site
  - Storage: Protect and maintain existing condition by preventing development in floodplains or depressional wetlands and limit sediment transport into depressional wetlands by maintaining adequate buffers
  - Groundwater Recharge: Locate higher-intensity development in areas with lower permeability. Otherwise, select land use activities that minimize the use of impervious surfaces. This includes agriculture and clustered low-density residential development.
  - Groundwater Discharge: Protect and maintain discharge areas by preventing development that will permanently alter natural discharge patterns (impervious structures and surfaces). Other uses such as agriculture should avoid use of ditches in discharge zones.



## **3.3.2.13 Carney Lake**

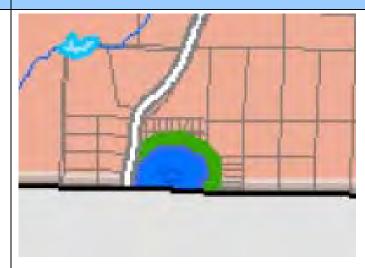
Water Flow Processes		Water Quality	Riparian Habitat
Landscape (Watershed)	Site (Shoreline Jurisdiction)	Kitsap County Health District	Vegetation, LWD, Soils, etc.
Delivery: Importance: Moderate-High Impairment: Moderate	- 39 acre lake	- 2009: met E.coli water quality standard; no illness complaints	- Little to no riparian vegetation; developed w/SFRs (aerials)
Synthesis: Protection 2-Restoration		- Classification: meso-oligotrophic	- West shore residence has some
Surface Storage: Importance: Low		(characterized by very clear water and low plant and animal	downed trees hanging into lake
Impairment: Moderate		production)	- Soil: Till
Synthesis: Conservation 2			
Groundwater Recharge: Importance: Moderate		- 305(b): Total Phosphorous (1)	
Impairment: Low			
Synthesis: Protection 3			
Groundwater Discharge: Importance: Low			
Impairment: Moderate			
Synthesis: Conservation 2			
Water Flow Synthesis:			
Importance: Moderate			
Impairment: Moderate			
Synthesis: Protection 3-Restoration			

CARNEY LAKE PSNERP Watershed #30009 BIOLOGICAL RESOURCES					
Salmonids	Salmonids Species Noxious/Invasive Species Other Designations				
Known Present	Known Present	Known Present	Non-regulatory		
- Unknown	<ul><li>Osprey (2)</li><li>Western Toad (2)</li><li>Pacific Pond Turtle (1)</li><li>Mountain Quail</li></ul>	- Watershed: Tansy, Butterfly Bush	- None		

CARNEY LAKE PSNERP Watershed #30009 LAND USE (BUILD ENVIRONMENT)					
Watershed Land Cover	Publicly Owned Lands	Critical Areas	Modifications & Utilities		
PSNERP (Watersheds)		Regulated	Shoreline Jurisdiction Only		
Area: 7856 Stream Miles: 33 Drains to Drift Cell #: ROCKY Pasture: 4 Scrub/Shrub: 604 Grassland: 235 Wetland: 390 Deciduous: 52 Evergreen: 5632 Mixed: 447 Total Forested: 6131 78.00% Total Impervious: 393	- None (however, a WDFW public fishing access is just over the County line in Pierce County)	<ul> <li>- Moderate Geologic Hazard Area</li> <li>- Frequently Flooded Area</li> <li>- Critical Drainage Area</li> <li>- Class 1 and 2 Wildlife Habitat Conservation Area</li> <li>- Lake</li> </ul>	- SFRs - Multiple floats - Carney Lake Rd and 166th are within jurisdiction - Port of Bremerton - Private Wells		
	Vatershed Land Cover PSNERP (Watersheds)  30009 Area: 7856 Stream Miles: 33 Drains to Drift Cell #: ROCKY Pasture: 4 Scrub/Shrub: 604 Grassland: 235 Vetland: 390 Deciduous: 52 Evergreen: 5632 Mixed: 447 Total Forested: 6131 T8.00%	Vatershed Land Cover Publicly Owned Lands  PSNERP (Watersheds)  - None (however, a WDFW public fishing access is just over the County line in Pierce County)  - Pasture: 4 - Scrub/Shrub: 604 - Grassland: 235 - Vetland: 390 - Deciduous: 52 - Evergreen: 5632 - Mixed: 447 - Total Forested: 6131 - 78.00% - Total Impervious: 393	Vatershed Land Cover Publicly Owned Lands PSNERP (Watersheds)  Possible Pos		

# CARNEY LAKE PSNERP Watershed #30009 RECOMMENDATIONS

- Water Flow Management :
  - Delivery: For new development, protect forest cover through clustering of structures, roads, utilities and limit clearing to approximately 35% of a site
  - Storage: Protect and maintain existing condition by preventing development in floodplains or depressional wetlands and limit sediment transport into depressional wetlands by maintaining adequate buffers
  - Groundwater Recharge: Locate higher-intensity development in areas with lower permeability. Otherwise, select land use activities that minimize the use of impervious surfaces. This includes agriculture and clustered low-density residential development.
  - Groundwater Discharge: Protect and maintain discharge areas by preventing development that will permanently alter natural discharge patterns (impervious structures and surfaces). Other uses such as agriculture should avoid use of ditches in discharge zones.



## 3.3.2.14 Wye Lake

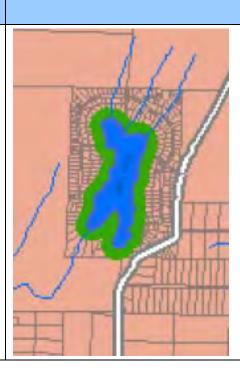
WYE LAKE PSNERP Watershed #30009 PHYSICAL ENVIRONMENT					
Water Flow Processes		Water Quality	Riparian Habitat		
Landscape (Watershed)	Site (Shoreline Jurisdiction)	Kitsap County Health District	Vegetation, LWD, Soils, etc.		
Delivery: Importance: Moderate-High Impairment: Low Synthesis: Protection 2	- 39 acres - max depth 15' -mean depth 10'	- 2009: met water quality standards for e.Coli; no health complaints	- Riparian Vegetation: lacking due to residential development and land clearing. Some parcels have a few trees/overhanging		
Surface Storage: Importance: Low Impairment: Low Synthesis: Conservation 1	<ul><li>- 370 acre feet volume</li><li>- 1.7 miles shoreline (DOE, 1993)</li><li>- Fed by six intermittent inlets and</li></ul>	- Classification: Meso-oligotrophic (characterized by mostly clear water, with moderate plant and animal production)	vegetation (aerials) - Soils: Till		
Groundwater Recharge: Importance: Moderate Impairment: Low Synthesis: Protection 3	drains via an unnamed outlet to Fern Lake, Rocky Creek (DOE, 2007)	- 305(b): Invasive Exotic Species (4C)			
Groundwater Discharge: Importance: Low Impairment: Moderate Synthesis: Conservation 2					
Water Flow Synthesis: Importance: Low Impairment: Low Synthesis: Conservation 1					

#### WYE LAKE PSNERP Watershed #30009 **BIOLOGICAL RESOURCES Noxious/Invasive Species Other Designations** Salmonids **Species Known Present Known Present Known Present** Non-regulatory - Unknown - Osprey (2) - Watershed: Tansy, Butterfly - None Bush - Western Toad (2) - High algae in summer - Pacific Pond Turtle (1) - Stocked with trout/large mouth - Mountain Quail bass

Land Use	Watershed Land Cover	Publicly Owned Lands	Critical Areas	Modifications & Utilities
Comprehensive Plan Designations	PSNERP (Watersheds)		Regulated	Shoreline Jurisdiction Only
Landscape (watershed): - Rural Wooded - Rural Residential - Public Facility - Incorporated City  Site (shoreline jurisdiction): - Rural Residential  Residential Vacant/Underutilized Parcels: 22%	30009 Area: 7856 Stream Miles: 33 Drains to Drift Cell #: ROCKY Pasture: 4 Scrub/Shrub: 604 Grassland: 235 Wetland: 390 Deciduous: 52 Evergreen: 5632 Mixed: 447 Total Forested: 6131 78.00% Total Impervious: 393 5.00%	- WDFW Public Access (concrete boat launch, non-motorized use only, open end of April thru end of October only)	- Cat.2 CARA (entire)  - Moderate Geologic Hazard Area (South and NW shores)  - Frequently Flooded Area  - Class 1 and 2 Wildlife Habitat Conservation Area  - Lake	- SFRs with docks, floats and armoring (aerials)  - Wye Lake Blvd within jurisdiction area  - In 1972, there were 96 nearshore homes, mostly seasonal. In 1993, there were 110 homes and most are year-round residences (DOE, 1993)  - 143 parcels around lake shore as of 2009 (KC parcel)  - Private Wells  - Port of Bremerton  - WDFW boat launch

# WYE LAKE PSNERP Watershed #30009 RECOMMENDATIONS

- Water Flow Management :
  - Delivery: For new development, protect forest cover through clustering of structures, roads, utilities and limit clearing to approximately 35% of a site
  - Storage: Protect and maintain existing condition by preventing development in floodplains or depressional wetlands and limit sediment transport into depressional wetlands by maintaining adequate buffers
  - Groundwater Recharge: Locate higher-intensity development in areas with lower permeability. Otherwise, select land use activities that minimize the use of impervious surfaces. This includes agriculture and clustered low-density residential development.
  - Groundwater Discharge: Protect and maintain discharge areas by preventing development that will permanently alter natural discharge patterns (impervious structures and surfaces). Other uses such as agriculture should avoid use of ditches in discharge zones.



### 3.3.2.15 Fern Lake

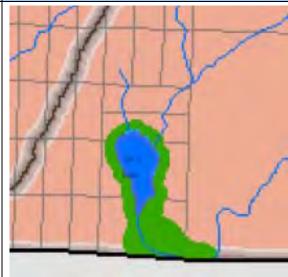
FERN LAKE PSNERP Watershed #30009 PHYSICAL ENVIRONMENT			
Water Flow Processes		Water Quality	Riparian Habitat
Landscape (Watershed)	Site (Shoreline Jurisdiction)	Kitsap County Health District	Vegetation, LWD, Soils, etc.
Delivery: Importance: Moderate-High Impairment: Low Synthesis: Protection 2	<ul><li>- Lake and associated wetlands over 20 acres</li><li>- approx. 25' deep</li></ul>	- None	- Riparian vegetation intact (aerials) - Soils: Till
Surface Storage: Importance: Low Impairment: Low Synthesis: Conservation 1			- 30115. 1111
Groundwater Recharge: Importance: Moderate			
Impairment: Low Synthesis: Protection 3			
Groundwater Discharge: Importance: Low Impairment: Moderate			
Synthesis: Conservation 2			
Water Flow Synthesis: Importance: Low Impairment: Low Synthesis: Conservation 1			

FERN LAKE PSNERP Watershed #30009 BIOLOGICAL RESOURCES			
Salmonids	Species	Noxious/Invasive Species	Other Designations
Known Present	Known Present	Known Present	Non-regulatory
- Coho - Steelhead (up to lake) (1) - Cutthroat	- Osprey (2) - Western Toad (2) - Pacific Pond Turtle (1) - Mountain Quail	- Watershed: Tansy, Butterfly Bush	- Area of Ecological Significance

FERN LAKE PSNERP Watershed #30009 LAND USE (BUILD ENVIRONMENT)					
Land Use	Watershed Land Cover	Publicly Owned Lands	Critical Areas	Modifications & Utilities	
Comprehensive Plan Designations	PSNERP (Watersheds)		Regulated	Shoreline Jurisdiction Only	
Landscape (watershed): - Rural Wooded - Rural Residential - Public Facility - Incorporated City	30009 Area: 7856 Stream Miles: 33 Drains to Drift Cell #: ROCKY	- WDFW Public Access (Walk-in only access, open end of April thru end of October only; also known as Koeneman Lake)	- Moderate Geologic Hazard - Wetland	- Port of Bremerton - trail from Carney Lake (only access)	
Site (shoreline jurisdiction): - Public Facility	Pasture: 4 Scrub/Shrub: 604 Grassland: 235		- Class 1 and 2 Wildlife Habitat Conservation Area		
Residential Vacant/Underutilized Parcels: 0%	Wetland: 390 Deciduous: 52 Evergreen: 5632 Mixed: 447 Total Forested: 6131 78.00% Total Impervious: 393 5.00%		- Lake		

## FERN LAKE PSNERP Watershed #30009 RECOMMENDATIONS

- Water Flow Management :
  - Delivery: For new development, protect forest cover through clustering of structures, roads, utilities and limit clearing to approximately 35% of a site
  - Storage: Protect and maintain existing condition by preventing development in floodplains or depressional wetlands and limit sediment transport into depressional wetlands by maintaining adequate buffers
  - Groundwater Recharge: Locate higher-intensity development in areas with lower permeability. Otherwise, select land use activities that minimize the use of impervious surfaces. This includes agriculture and clustered low-density residential development.
  - Groundwater Discharge: Protect and maintain discharge areas by preventing development that will permanently alter natural discharge patterns (impervious structures and surfaces). Other uses such as agriculture should avoid use of ditches in discharge zones.



### 3.3.2.16 Coulter Creek

COULTER CREEK PSNERP Watershed #30002 PHYSICAL ENVIRONMENT				
Water Flow Processes		Water Quality	Riparian Habitat	
Landscape (Watershed	Site (Shoreline Jurisdiction)	Kitsap County Health District	Vegetation, LWD, Soils, etc.	
Delivery: Importance: Moderate-High / Moderate-High Impairment: Low/Low Synthesis: Protection 2 / Protection 2 Surface Storage: Importance: Low / Low Impairment: Low / Low Synthesis: Conservation 1 /Conservation 1 Groundwater Recharge: Importance: Moderate-High / Moderate Impairment: Low / Low Synthesis: Protection 2 / Protection 3 Groundwater Discharge: Importance: Moderate / Moderate Impairment: Low / Low Synthesis: Protection 3 / Protection 3 Water Flow Synthesis: Importance: Moderate / Low Impairment: Low / Low Synthesis: Protection 3 / Conservation 1	- Due to low summer flows, no consumptive appropriation from July 15-November 15t (Haring, 2000) - Stream over 20 cfs mean annual flow (?),	- 2009: long and short-term trends are stationary (sample site is much further upstream at Lake Flora Rd)  - 305(b) listed: DO (5), pH (5), temperature (2)	- Good riparian vegetation, area is tree farm/forestry; timber activities have had some impact on forest maturity, forest patterns and in stream LWD recruitment (May 2003).  - Soil: north is Till, south is Advanced Outwash  - Substrate gravels in good condition (Haring, 2000)	


#### **COULTER CREEK PSNERP Watershed #30002** BIOLOGICAL RESOURCES Salmonids **Species Noxious/Invasive Species Other Designations Known Present Known Present Known Present** Non-regulatory - Area of Ecological Significance - Chinook (1) - Reticulate Sculpin (2) - Unknown - Coho - Chum - Class "C" Refugia (due to hatchery at mouth, otherwise, - Cutthroat Class "Á") - Steelhead (1) - Waters requiring supplemental spawning and incubation protections for salmon species

Land Use	Watershed Land Cover	Publicly Owned Lands	Critical Areas	Modifications & Utilities
Comprehensive Plan Designations	PSNERP (Watersheds)		Regulated	Shoreline Jurisdiction Only
Landscape (watershed):	30002	- None	- Cat.2 CARA (entire)	- Private Wells
- Rural Wooded - Public Facility - Incorporated City - Urban Industrial  Site (shoreline jurisdiction): - Rural Wooded  Residential Vacant/Underutilized Parcels: 0%	Area: 7135 Stream Miles: 34 Drains to Drift Cell #: COULTER Pasture: 0 Scrub/Shrub: 707 Grassland: 203 Wetland: 276 Deciduous: 65 Evergreen: 5379 Mixed: 436 Total Forested: 5580 82.00% Total Impervious: 40		- Moderate Geologic Hazard (scattered)  - Class 1 and 2 Wildlife Habitat Conservation Area  - Stream (F)	- Port of Bremerton

## COULTER CREEK PSNERP Watershed #30002 RECOMMENDATIONS

- Incorporate LID into any future development
- Retain standing and dead woody material in riparian zones for near-term recruitment of LWD
- Identify and correct low DO problem
- Water Flow Management :
  - Delivery: For new development, protect forest cover through clustering of structures, roads, utilities and limit clearing to approximately 35% of a site
  - Storage: Protect and maintain existing condition by preventing development in floodplains or depressional wetlands and limit sediment transport into depressional wetlands by maintaining adequate buffers
  - Groundwater Recharge: Locate higher-intensity development in areas with lower permeability. Otherwise, select land use activities that minimize the use of impervious surfaces. This includes agriculture and clustered low-density residential development.
  - Groundwater Discharge: Protect and maintain discharge areas by preventing development that will permanently alter natural discharge patterns (impervious structures and surfaces). Other uses such as agriculture should avoid use of ditches in discharge zones.

### **JURISDICTION MAP**



### 3.4 North Hood Canal

The North Hood Canal Characterization Area consists of just over 40 miles of marine shoreline from Foulweather Bluff to the boundary of Little Anderson Creek Watershed (approx. Anderson Hill Rd.), and includes all watersheds that empty into Hood Canal between those points. Within this Characterization Area are the communities of Olympic View, Vinland, Lofall, Port Gamble and Driftwood Keys. The area does not include any cities, but does include Naval Base Kitsap-Bangor. Federal lands are not considered Kitsap County Shoreline Jurisdiction and therefore are not included in this report.

For the marine jurisdiction (200' upland, 1000' intertidal), there are **20 Drift Cells** which are comprised of 121 Nearshore Assessment Units (NAUs). There are 22 known and/or potential public access points within this Characterization Area, which include parks, ports, road-ends, right-of-ways and utility corridors.

For the freshwater jurisdictions, the South Puget Sound Characterization area has **two Freshwater Shoreline Jurisdictions**:

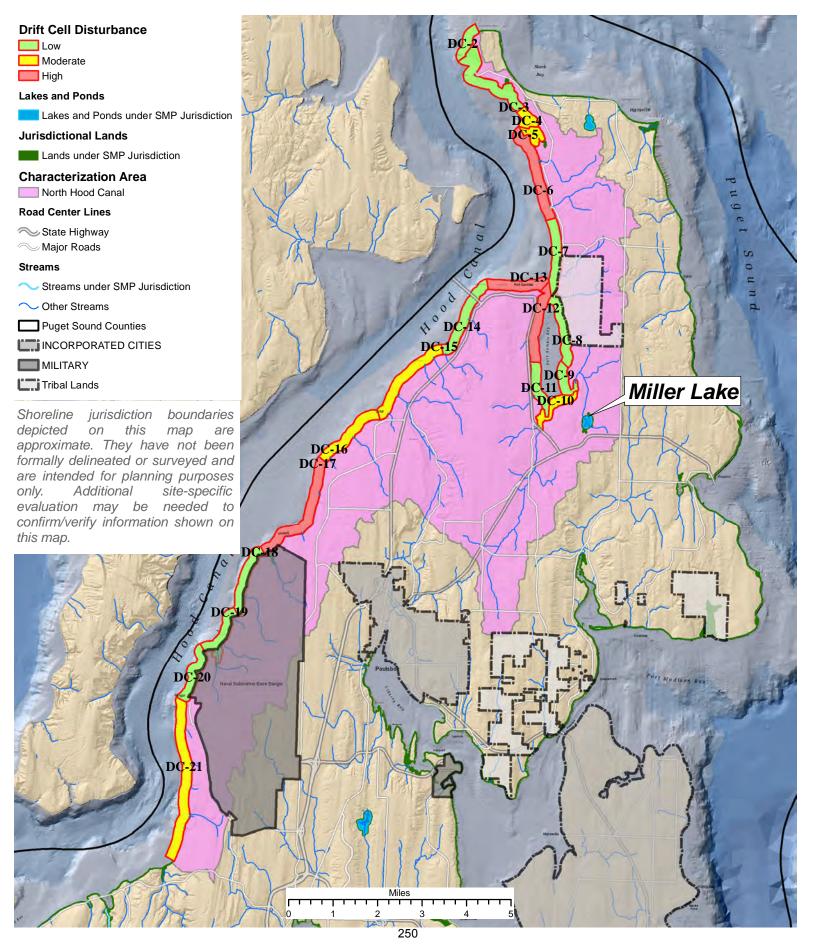
- Foulweather Bluff Preserve
- Miller Lake

The maps below show the drift cells along the marine shoreline and watershed drainage units in the North Hood Canal Characterization area, respectively. The color-coding of the drift cells represents the degree of disturbance, ranging from highly disturbed in red to less-disturbed in green. The map depicting the drainage units also shows the minimum required shoreline jurisdiction in green.



# Shoreline Master Program - North Hood Canal Marine and Freshwater Shoreline Jurisdiction



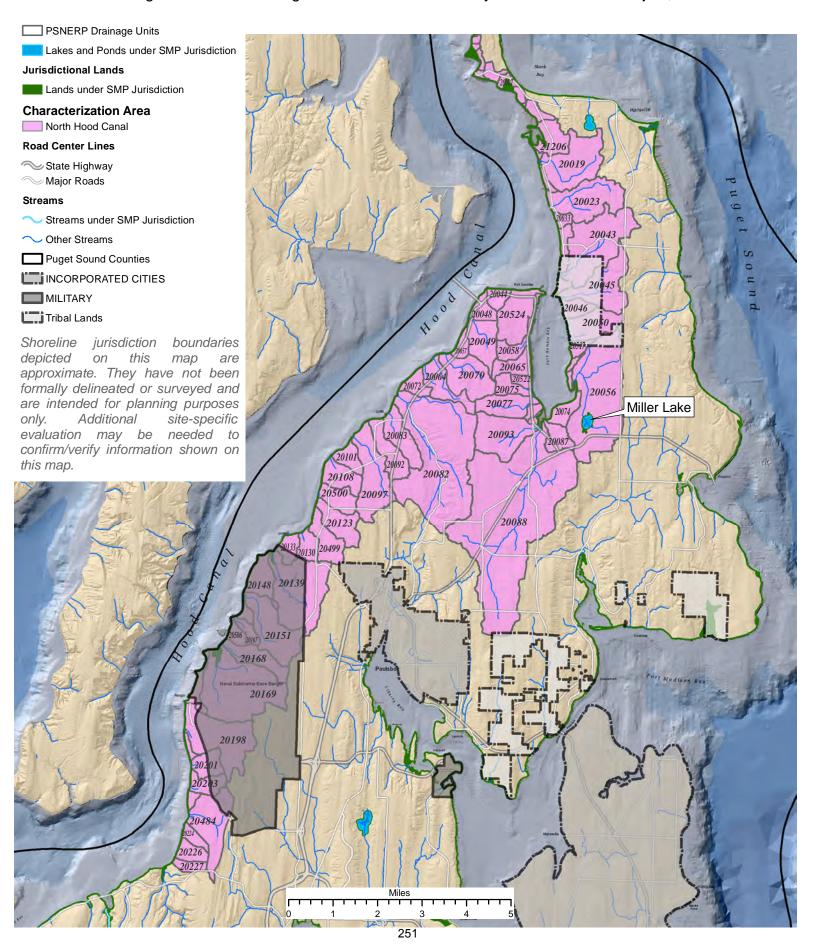




## Shoreline Master Program - North Hood Canal Drainage Units



Drainage Units from the Puget Sound Nearshore Ecosystem Restoration Project, 2009



#### 3.4.1 Marine Shoreline

North Hood Canal Drift Cell DC-2 (Foulweather Bluff)

**Drift Cell Disturbance Score:** Low (1)

Length (miles): 0.58 % Armored: 0%

Geomorphic Type: Open

Fluvial Influences (PSNERP #s): 20002, 21204, 21256

**Terrestrial Veg:** Closed Canopy – 52.62%, Non-forest – 7.76%, Other Natural Veg – 39.62%

Marine Veg: Eelgrass (patchy)
Overhanging Veg: 50-75%

Public Access: None Current Population Est: 23

Future Build-out Population Est: 30

% of Total Parcels Vacant/Underutilized: 23% Priority Species/Habitat: Cliffs/Bluffs, Bald Eagle

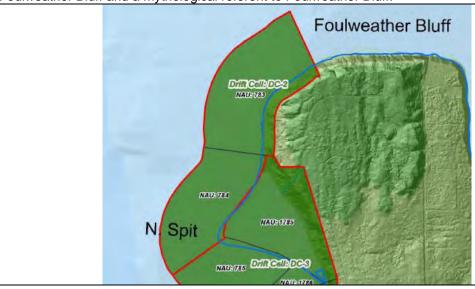
**Shoreform Change:** 0

Critical Areas: Cat. 2 CARA, Mod/High Geohazard

Land Use: Rural Residential

Known Cultural and Historic Resources: Landform referent to a promontory south of

Foulweather Bluff and a mythological referent to Foulweather Bluff.



North I	North Hood Canal Drift Cell DC-2 (Foulweather Bluff)									
NAU#	Dominant Process (DP)	DP Stressors	Controlling Factors (CF)	CF Stressors	Prioritization Recommendations					
783	Sediment Transport, Wave Erosion (Open)		Water Quality		Protect, Conserve, Restore					
784	Wave Deposition		Frequency of Disturbance		Protect, Conserve, Restore					

North Hood Canal Drift Cell DC-3 (Twin Spits)

**Drift Cell Disturbance Score:** Low (1)

Length (miles): 3.7 % Armored: 6

Geomorphic Type: Open, Embayment

Fluvial Influences (PSNERP #s): 21204, 21256, 20005, 20006, 20007, 20008, 20011

Terrestrial Veg: Closed Canopy – 45.41%, Non-forest – 23.51%, Other Natural Veg – 31.08%,

Poison hemlock, Policeman's Impatiens

**Marine Veg:** Eelgrass (continuous, patchy), Eelgrass Beds, Kelp (patchy)

Overhanging Veg: 25-50%

Public Access: 1 Undeveloped beach access; 1 Undeveloped ROW access; 1 Preserve

**Current Population Est: 140** 

Future Build-out Population Est: 170

% of Total Parcels Vacant/Underutilized: 18%

Priority Species/Habitat: Wetlands, Estuarine, Waterfowl Concentrations, Pacific Herring spawn

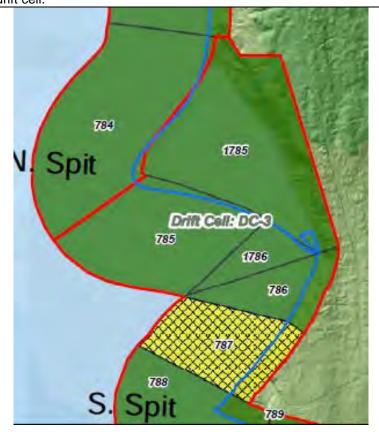
areas, Surf Smelt/Sand Lance spawn areas, Bald Eagle, Osprey

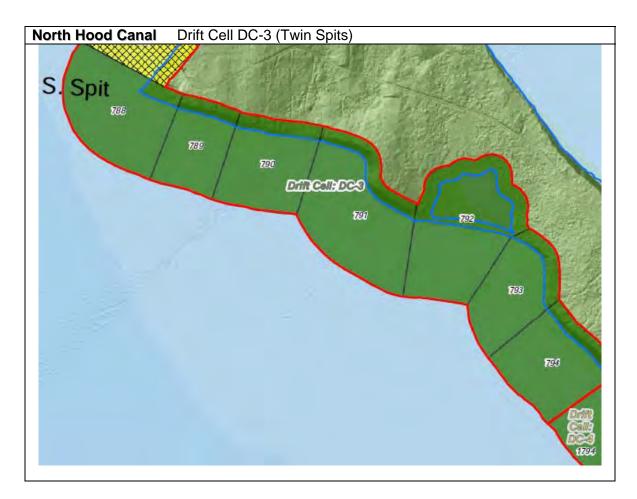
**Shoreform Change:** 0

Critical Areas: Cat. 2 CARA, Freq. Flooded Area, Streams (N), Wetlands, Mod/High Geohazard

Land Use: Rural Residential

**Known Cultural and Historic Resources:** Artifacts; Landform referents to an isthmus and two promontories south of Foulweather Bluff, habitat complexes south of Foulweather Bluff, and a reference to Foulweather Bluff as a mythological place. An archaeological shell midden site is recorded in the drift cell.





North I	North Hood Canal Drift Cell DC-3 (Twin Spits)							
NAU#	Dominant Process (DP)	DP Stressors	Controlling Factors (CF)	CF Stressors	Prioritization Recommendations			
785	Wave Deposition				Protect, Conserve, Restore			
1785	Wave Deposition, Tidal Erosion		Water Quality		Protect, Conserve, Restore			
1786	Wave Deposition				Protect, Conserve, Restore			
786	Wave Erosion, Sediment Transport		Frequency of Disturbance		Protect, Conserve, Restore			
787	Wave Deposition	Armoring, Pilings	Light	Floats and docks w/ floats, Overhanging Structures	Restore, Enhance and Restore Site Processes			
788	Wave Deposition	Armoring, Pilings	Wave Energy (Open)	Armoring, Pilings	Protect, Conserve, Restore			
789	Wave Erosion, Sediment Transport		Water Quality		Protect, Conserve, Restore			
790	Wave Erosion, Wave Deposition,	Armoring, Boat Launch	Substrate, Wave Energy	Armoring	Protect, Conserve, Restore			

	Sediment Transport		(Open)		
791	Wave Erosion, Sediment Transport		Frequency of Disturbance		Protect, Conserve, Restore
792	Wave Deposition				Protect, Conserve, Restore
793	Wave Erosion, Sediment Transport	Pilings	Frequency of Disturbance	Pilings	Protect, Conserve, Restore
794	Wave Erosion, Sediment Transport	Pilings	Frequency of Disturbance	Pilings	Protect, Conserve, Restore

North Hood Canal Drift Cell DC-4 (North Driftwood Keys)

**Drift Cell Disturbance Score:** Medium (2)

Length (miles): 0.89 % Armored: 41

Geomorphic Type: Embayment, Open

Fluvial Influences (PSNERP #s): 20011, 21205, 21206

Terrestrial Veg: Closed Canopy-23.97%, Non-forest - 76.03%, Other Natural Veg - 0%,

Policeman's Impatiens

Marine Veg: Eelgrass (continuous)
Overhanging Veg: 0-25%

Public Access: 1 Undeveloped beach access ROW

**Current Population Est: 105** 

Future Build-out Population Est: 115 % of Total Parcels Vacant/Underutilized: 2%

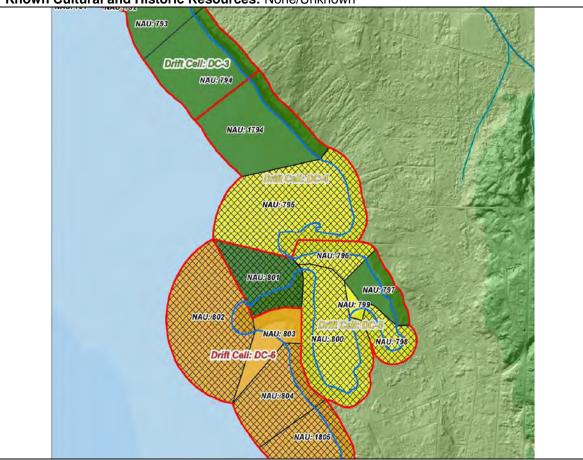
Priority Species/Habitat: Estuarine Zone, Waterfowl Concentrations, Pacific Herring Spawning,

Surf Smelt/Sand Lance Spawning, Bald Eagle **Shoreform Change:** -1665 (Barrier Estuary)

Critical Areas: Cat. 2 CARA, Freq. Flooded Area, Critical Drainage Area

Land Use: Rural Residential

Known Cultural and Historic Resources: None/Unknown



North Hood Canal Drift Cell DC- 4 (North Driftwood Keys)								
NAU#	Dominant	DP	Controlling	CF	Prioritization			
IIAO #	Process (DP)	Stressors	Factors (CF)	Stressors	Recommendations			
1794	Sediment	Armoring,	Substrate,	Armoring,	Protect, Conserve,			

North H	North Hood Canal Drift Cell DC- 4 (North Driftwood Keys)								
NAU#	Dominant Process (DP)	DP Stressors	Controlling Factors (CF)	CF Stressors	Prioritization Recommendations				
	Transport, Wave Erosion (Open)	Boat Launches, Pilings	Wave Energy (Open)	Pilings	Restore				
795	Tidal Erosion & Wave Deposition	Armoring, Floats, Pilings, Groins	Substrate		Conserve, Restore, Enhance & Restore Site Processes				

North Hood Canal Drift Cell DC-5 (Driftwood Keys)

**Drift Cell Disturbance Score:** Medium (2)

Length (miles): 1.58

% Armored: 74

Geomorphic Type: Embayment

Fluvial Influences (PSNERP #s): 21206, 21207

Terrestrial Veg: Closed Canopy-0.59%, Non-forest - 95.79%, Other Natural Veg - 3.62%,

Policeman's Impatiens, Tansy

Marine Veg: Salt Marsh Fringe (continuous, patchy)

Overhanging Veg: 0-25%

**Public Access:** 1 beach access (privately developed, but ROW)

**Current Population Est: 230** 

**Future Build-out Population Est: 350** 

% of Total Parcels Vacant/Underutilized: 32%

Priority Species/Habitat: Area of Ecological Significance, Wetlands, Surf Smelt/Sand Lance

Spawning, Bald Eagle

**Shoreform Change:** -8321 (Barrier Estuary)

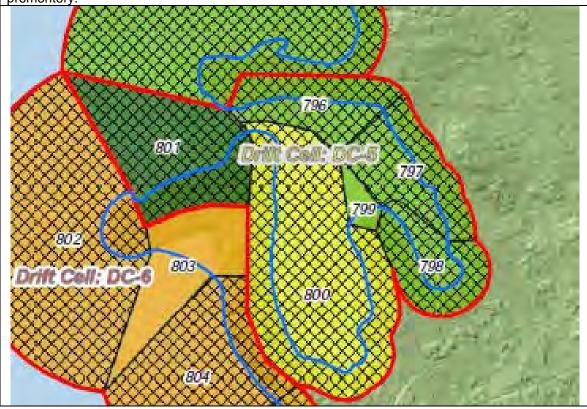
Critical Areas: Cat. 2 CARA, Freq. Flooded Area, Critical Drainage Area, Wetlands, Mod.

Geohazard

Land Use: Rural Residential; Prohibited Shellfish Harvest Area

Known Cultural and Historic Resources: Landform referent to a sheltered lagoon behind a

promontory.



North Hood Canal Drift Cell DC-5 (Driftwood Keys)								
NAU#	Dominant	DP	Controlling	CF	Prioritization			
	Process (DP)	Stressors	Factors (CF)	Stressors	Recommendations			
796	Tidal Erosion, Wave Deposition	Armoring, Floats, Pilings	Light	Floats and docks w/floats,	Conserve, Restore, Enhance & Restore Site Processes			

North I	North Hood Canal Drift Cell DC-5 (Driftwood Keys)								
NAU#	Dominant Process (DP)	DP Stressors	Controlling Factors (CF)	CF Stressors	Prioritization Recommendations				
				Overhanging Structures					
797	Tidal Erosion, Wave Deposition	Armoring, Floats, Pilings	Light	Floats and docks w/floats	Conserve, Restore, Enhance and Restore Site Processes				
798	Tidal Erosion, Wave Deposition	Armoring, Floats, Pilings	Light	Floats and docks w/floats,	Conserve, Restore, Enhance & Restore Site Processes				
799	Tidal Erosion, Wave Deposition	Armoring	Light	Overhanging Structures	Conserve, Restore, Enhance				
800	Tidal Erosion, Wave Deposition	Armoring, Floats, Pilings, Marinas	Light	Floats and docks w/floats, Marinas, Overhanging Structures	Restore, Enhance & Restore Site Processes				
801	Tidal Erosion, Wave Deposition	Armoring, Pilings	Wave Energy (Embayment)		Protect, Conserve, Restore & Restore Site Processes				

North Hood Canal Drift Cell DC-6 (Hood Canal Drive)

**Drift Cell Disturbance Score:** High (3)

Length (miles): 2.21 % Armored: 30

Geomorphic Type: Embayment, Open

Fluvial Influences (PSNERP #s): 21206, 21207, 20019, 20020, 20023, 20033

Terrestrial Veg: Closed Canopy- 55.37%, Non-forest - 37.76%, Other Natural Veg - 6.87%

Marine Veg: Eelgrass (continuous, patchy), but in decline ~13%/yr. (DNR, 2006)

Overhanging Veg: 25-50%

Public Access: 2 Undeveloped beach/view access

**Current Population Est: 215** 

**Future Build-out Population Est: 270** 

% of Total Parcels Vacant/Underutilized: 19%

**Priority Species/Habitat:** Area of Ecological Significance, Waterfowl Concentrations, Pacific Herring Spawning & adult holding areas, Surf Smelt/Sand Lance Spawning, Bald Eagle, Osprey,

Great Blue Heron

**Shoreform Change:** -815 (Barrier Estuary)

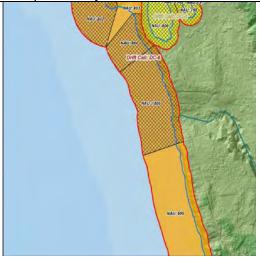
Critical Areas: Cat. 1 & 2 CARA, Frequently Flooded Area, Critical Drainage Area, Streams (F),

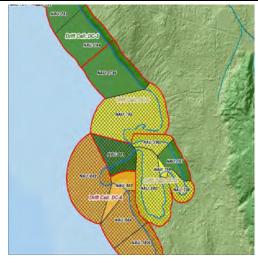
Mod. Geohazard

Land Use: Rural Residential, Public facility

Known Cultural and Historic Resources: Landform referents to a bluff and sheltered lagoon

behind a promontory.







North I	North Hood Canal Drift Cell DC-6 (Hood Canal Drive)								
NAU#	Dominant Process (DP)	DP Stressors	Controlling Factors (CF)	CF Stressors	Prioritization Recommendations				
802	Wave Deposition	Armoring	Wave Energy (Open)	Armoring	Enhance & Restore Site Processes				
803	Wave Deposition	Armoring	Water Quality		Enhance				
804	Sediment Transport, Wave Erosion (Open)	Armoring, Boat Launch	Wave Energy (Open)		Enhance & Restore Site Processes				
1805	Tidal Erosion, Fluvial & Wave Deposition	Armoring, Floats, Groins	Frequency of Disturbance	Overhanging Structures	Enhance & Restore Site Processes				
805	Sediment Transport, Wave Erosion (Open), Fluvial Deposition	Armoring, Floats/Docks	Frequency of Disturbance	Overhanging Structures	Enhance				

North Hood Canal Drift Cell DC-7 (Little Boston)

**Drift Cell Disturbance Score:** Low (1)

Length (miles): 1.83 % Armored: 4

Geomorphic Type: Embayment, Open

Fluvial Influences (PSNERP #s): 20033, 20040, 20042, 20043, 20045

**Terrestrial Veg:** Closed Canopy– 46.04%, Non-forest – 33.23%, Other Natural Veg – 20.73% **Marine Veg:** Eelgrass (continuous), but in decline ~13% /yr. (DNR, 2006), Kelp (patchy)

Overhanging Veg: 25-50%

Public Access: None Current Population Est: 93

Future Build-out Population Est: 108

% of Total Parcels Vacant/Underutilized: 13%

Priority Species/Habitat: Area of Ecological Significance, Pacific Herring Spawning & adult

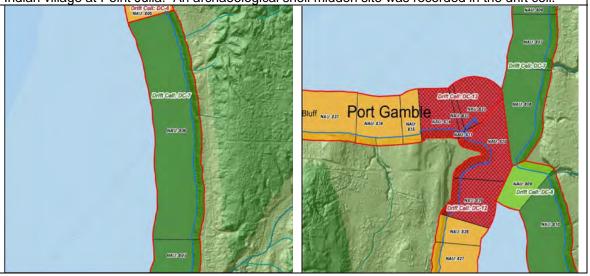
holding areas, Surf Smelt/Sand Lance Spawning, Bald Eagle

**Shoreform Change:** 0

Critical Areas: Cat. 1 & 2 CARA, Freq. Flooded Area, Streams (N) (U), Mod. Geohazard

Land Use: Rural residential; Tribe; 305(b) Waters of Concern

**Known Cultural and Historic Resources:** Place name for the historic period historic period Indian village at Point Julia. An archaeological shell midden site was recorded in the drift cell.



North I	North Hood Canal Drift Cell DC-7 (Little Boston)								
NAU#	Dominant	DP	Controlling	CF	Prioritization				
	Process (DP)	Stressors	Factors (CF)	Stressors	Recommendations				
806	Sediment Transport, Wave Erosion (Open)	Armoring, Boat Launch, Floats/Docks	Light	Floats & Docks w/floats, overhanging structures	Protect, Conserve, Restore				
807	Sediment Transport, Wave Erosion (Open), Fluvial & Wave Deposition		Water Quality		Protect, Conserve, Restore				
808	Wave Deposition		Water Quality	Water Quality	Protect, Conserve, Restore				

North Hood Canal Drift Cell DC-8 (East Port Gamble Bay)

**Drift Cell Disturbance:** Low (1)

Length (miles): 1.90 % Armored: 12

Geomorphic Type: Open

Fluvial Influences (PSNERP #s): 20042, 20045, 20046, 20050, 20517, 20518

Terrestrial Veg: Closed Canopy - 55.78%, Non-forest - 33.55%, Other Natural Veg - 10.67%

Marine Veg: Eelgrass (continuous, patchy)

Overhanging Veg: 50-75%

Public Access: None Current Population Est: 60

**Future Build-out Population Est: 73** 

% of Total Parcels Vacant/Underutilized: 18%

Priority Species/Habitat: Area of Ecological Significance, Estuarine Zone/Slough, Pacific

Herring Spawning, Surf Smelt/Sand Lance Spawning, Bald Eagle, Osprey

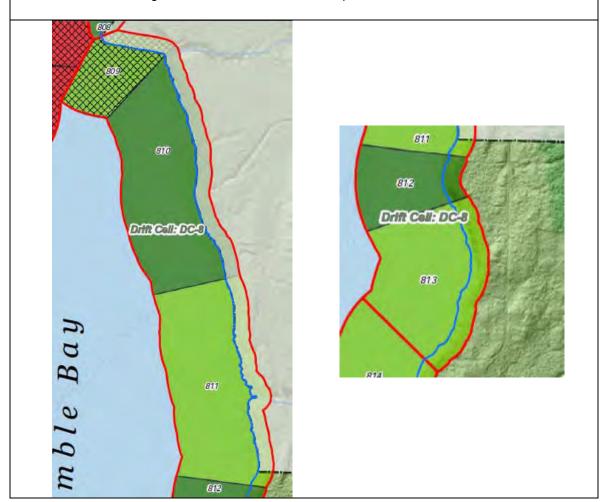
**Shoreform Change:** 0

Critical Areas: Cat. 2 CARA, Frequently Flooded Area, Streams (F) (N), Wetlands, Mod/High

Geohazard

Land Use: Rural residential; Tribe; 305(b) Waters of Concern

**Known Cultural and Historic Resources:** Artifacts; The drift cell has an archaeological village site and two archaeological seasonal shell midden campsites recorded on the shoreline.



North H	North Hood Canal Drift Cell DC-8 (East Port Gamble Bay)							
NAU#	Dominant Process (DP)	DP Stressors	Controlling Factors (CF)	CF Stressors	Prioritization Recommendations			
809	Wave Deposition	Armoring, Pilings	Water Quality	Water Quality	Conserve, Restore and Restore Site Processes			
810	Sediment Transport, Wave Erosion (Open), Fluvial Deposition	Armoring, Pilings, Floats/Docks	Water Quality	Net Pens	Protect, Conserve, Restore			
811	Sediment Transport, Wave Erosion (Open), Fluvial Deposition	Armoring, Pilings, Floats/Docks	Water Quality	Net Pens	Conserve, Restore			
812	Sediment Transport, Wave Erosion (Open)		Substrate		Protect, Conserve, Restore			
813	Sediment Transport, Wave Erosion (Open)	Armoring, Pilings, Floats/Docks	Light	Overhanging Structures	Conserve, Restore			

North Hood Canal Drift Cell DC-9 (Martha-John)

**Drift Cell Disturbance Score:** Low (1)

Length (miles): 1.21 % Armored: 21

Geomorphic Type: Embayment, Open

Fluvial Influences (PSNERP #s): 20518, 20519, 20056

Terrestrial Veg: Closed Canopy - 58.99%, Non-forest - 39.70%, Other Natural Veg - 1.31%

**Marine Veg:** Eelgrass (continuous, patchy), Salt Marsh Fringe (patchy)

Overhanging Veg: 25-50% Current Population Est: 88

Future Build-out Population Est: 118

% of Total Parcels Vacant/Underutilized: 24%

Public Access: 3 Undeveloped ROW beach/view access

Priority Species/Habitat: Area of Ecological Significance, Estuarine Zone/Slough, Pacific

Herring Spawning, Surf Smelt/Sand Lance Spawning

Shoreform Change: 0

Critical Areas: Cat. 2 CARA, Frequently Flooded Area, Streams (F), Mod/High Geohazard

Land Use: Rural Residential, Rural Wooded; 305(b) Waters of Concern

Known Cultural and Historic Resources: Unknown



North Hood Canal Drift Cell DC-9 (Martha-John)									
NAU#	Dominant Process (DP)	DP Stressors	Controlling Factors (CF)	CF Stressors	Prioritization Recommendations				
814	Sediment Transport, Wave Erosion (Open)	Armoring	Light	Floats & docks w/floats, Overhanging Structures	Conserve, Restore				

North H	North Hood Canal Drift Cell DC-9 (Martha-John)								
NAU#	Dominant	DP	Controlling	CF	Prioritization				
NAU #	Process (DP)	Stressors	Factors (CF)	Stressors	Recommendations				
815	Wave Deposition	Armoring, Pilings	Light	Floats & docks w/floats, Overhanging Structures	Conserve, Restore & Restore Site Processes				
816	Sediment Transport, Wave Erosion (Open), Wave Deposition	Armoring, Boat Launches, Pilings, Groins	Light	Floats & docks w/floats, Overhanging Structures	Conserve, Restore & Restore Site Processes				
817	Tidal Erosion & Fluvial Deposition	Armoring, Floats, Pilings	Water Quality		Conserve and Restore				

North Hood Canal Drift Cell DC-10 (Gamble Wood)

**Drift Cell Disturbance Score:** Medium (2)

Length (miles): 2.17 % Armored: 28

Geomorphic Type: Embayment, Open

Fluvial Influences (PSNERP #s): 20056, 20074, 20087, 20088, 20093, 20479

**Terrestrial Veg:** Closed Canopy – 53.50%, Non-forest – 45.42%, Other Natural Veg – 1.08%

Marine Veg: Eelgrass (patchy), Salt Marsh Fringe (patchy)

Overhanging Veg: 25-50%

Public Access: 1 Undeveloped ROW beach access

**Current Population Est: 138** 

**Future Build-out Population Est: 178** 

% of Total Parcels Vacant/Underutilized: 22%

Priority Species/Habitat: Area of Ecological Significance, Estuarine Zone, Lagoon, Pacific

Herring Spawning, Surf Smelt/Sand Lance Spawning, Great Blue Heron

Shoreform Change: 0

Critical Areas: Cat. 1 & 2 CARA, Critical Drainage Area, Frequently Flooded Area, Streams (F)

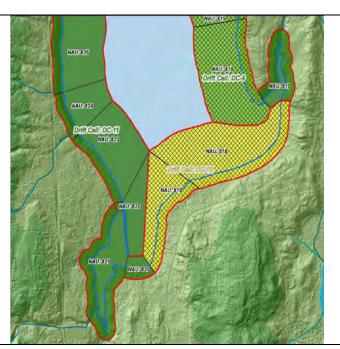
(N), Mod. Geohazard

Land Use: Rural Protection, Rural Residential, Rural Wooded; 305(b) Waters of Concern;

Unclassified Shellfish Harvest Area

Known Cultural and Historic Resources: North end of a trail from Old Man House at

Suquamish.



North I	North Hood Canal Drift Cell DC-10 (Gamble Wood)									
NAU#	Dominant Process (DP)	DP Stressors	Controlling Factors (CF)	CF Stressors	Prioritization Recommendations					
818	Sediment Transport, Wave Erosion (Open), Wave Deposition	Armoring, Boat Launches, Culverts, Pilings, Floats/Docks	Light	Floats and Docks w/Floats, Overhanging Structures	Restore, Enhance & Restore Site Processes					

North H	North Hood Canal Drift Cell DC-10 (Gamble Wood)								
NAU#	Dominant Process (DP)	DP Stressors	Controlling Factors (CF)	CF Stressors	Prioritization Recommendations				
819	Tidal Erosion, Fluvial & Wave Deposition	Armoring, Floats, Pilings, Groins	Light	Floats and Docks w/Floats, Overhanging Structures	Restore, Enhance & Restore Site Processes				
820	Tidal Erosion, Fluvial & Wave Deposition		Water Quality		Protect, Conserve, Restore				
821	Tidal Erosion, Fluvial & Wave Deposition	Floats, Pilings	Water Quality	Water Quality	Protect, Conserve, Restore				

North Hood Canal Drift Cell DC-11 (West Port Gamble Bay)

**Drift Cell Disturbance Score**: Low (1)

Length (miles): 1.58 % Armored: 10

Geomorphic Type: Open

Fluvial Influences (PSNERP #s): 20065, 20522, 20075, 20076, 20078, 20479

**Terrestrial Veg:** Closed Canopy – 66.71%, Non-forest – 29.61%, Other Natural Veg – 3.68%

Marine Veg: Eelgrass (patchy)
Overhanging Veg: 50-75%
Public Access: None
Current Population Est: 58

**Future Build-out Population Est: 70** 

% of Total Parcels Vacant/Underutilized: 19%

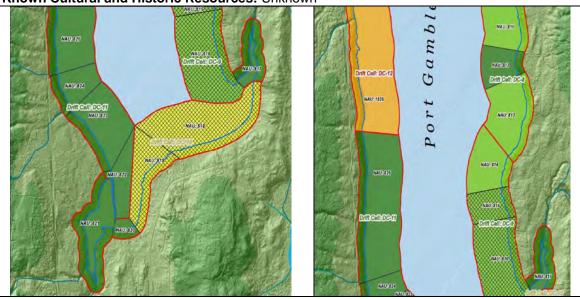
Priority Species/Habitat: Area of Ecological Significance, Estuarine Zone, Pacific Herring

Spawning, Surf Smelt/Sand Lance Spawning, Bald Eagle, Great Blue Heron

**Shoreform Change:** 0

**Critical Areas:** Cat. 2 CARA, Freq. Flooded Area, Streams (F), Wetlands, Mod. Geohazard **Land Use:** Rural Protection, Rural Wooded; Approved Closed Status Shellfish Harvest Area

Known Cultural and Historic Resources: Unknown



North I	North Hood Canal Drift Cell DC-11 (West Port Gamble Bay)							
NAU#	Dominant	DP	Controlling	CF	Prioritization			
NAU #	Process (DP)	Stressors	Factors (CF)	Stressors	Recommendations			
822	Wave Deposition		Water Quality		Protect, Conserve, Restore			
823	Wave Deposition, Fluvial Deposition	Armoring	Substrate		Protect, Conserve, Restore			
824	Sediment Transport, Wave Erosion (Open), Fluvial Deposition		Water Quality		Protect, Conserve, Restore			
825	Sediment Transport, Wave Erosion (Open)				Protect, Conserve, Restore			

North Hood Canal Drift Cell DC-12 (North Port Gamble Bay)

**Drift Cell Disturbance Score:** High (3)

Length (miles): 1.99 % Armored: 30

Geomorphic Type: Embayment, Open

Fluvial Influences (PSNERP #s): 20524, 20520, 20521, 20058, 20065

Terrestrial Veg: Closed Canopy- 62.56%, Non-forest – 36.29%, Other Natural Veg – 1.16%

**Marine Veg:** Eelgrass (continuous, patchy), Kelp (patchy)

Overhanging Veg: 25-50% Public Access: None Current Population Est: 0

**Future Build-out Population Est:** 0

% of Total Parcels Vacant/Underutilized: 0%

Priority Species/Habitat: Area of Ecological Significance, Estuarine Zone, Pacific Herring

Spawning, Surf Smelt/Sand Lance Spawning, Bald Eagle, Osprey

Shoreform Change: -1488 (Bluff-backed Beach)

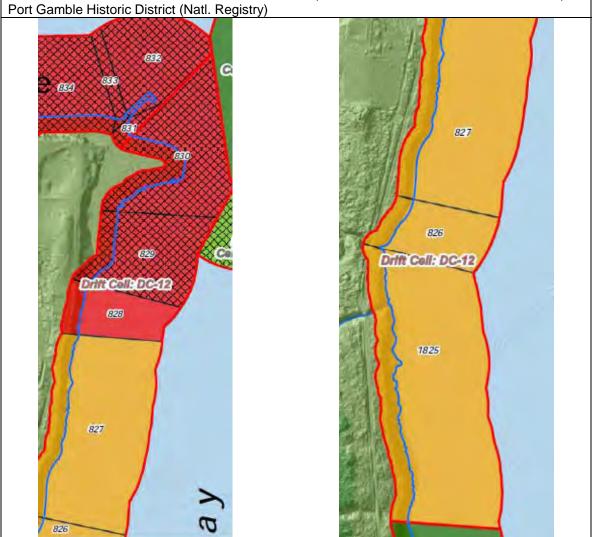
Critical Areas: Cat. 1 & 2 CARA, Freq. Flooded area, Streams (F), Wetlands, Mod. Geohazard

area

Land Use: LAMIRD, Rural Wooded, State Cleanup site; 305(b) Waters of Concern; Approved

Closed Status Shellfish Harvest Area

Known Cultural and Historic Resources: Artifacts; Place name for the town of Port Gamble;



North I	North Hood Canal Drift Cell DC-12 (North Port Gamble Bay)							
NAU#	Dominant Process (DP)	DP Stressors	Controlling Factors (CF)	CF Stressors	Prioritization Recommendations			
1825	Sediment Transport, Wave Erosion (Open)	Pilings	Frequency of Disturbance	Pilings, Overhanging Structures	Enhance			
826	Sediment Transport, Wave Erosion (Open)	Pilings	Water Quality		Enhance			
827	Sediment Transport, Wave Erosion (Open)	Pilings	Frequency of Disturbance		Enhance			
828	Sediment Transport, Wave Erosion (Open)	Pilings	Water Quality	Water Quality	Enhance and Create			
829	Tidal Erosion, Fluvial & Wave Deposition, Sediment Transport, Wave Erosion (Estuary)	Armoring	Wave Energy (Embayment)	Heavily Modified Area	Enhance, Create & Restore Site Processes			
830	Tidal Erosion, Fluvial & Wave Deposition, Sediment Transport, Wave Erosion (Estuary)	Armoring, Floats, Marinas	Water Quality	Marinas, Heavily Modified Area, Water Quality	Enhance, Create & Restore Site Processes			

North Hood Canal Drift Cell DC-13 (Teekalut Bluff)

**Drift Cell Disturbance Score**: High (3)

Length (miles): 1.73 % Armored: 60

Geomorphic Type: Open, Rocky

Fluvial Influences (PSNERP #s): 20524, 20044

**Terrestrial Veg:** Closed Canopy– 33.23%, Non-forest – 66.77%, Other Natural Veg – 0%

**Marine Veg:** Eelgrass (continuous, patchy), Kelp (continuous, patchy)

Overhanging Veg: 25-50%

Public Access: 1 Cemetery(Port Gamble Cemetery); 1 Park

**Current Population Est: 83** 

**Future Build-out Population Est: 95** 

% of Total Parcels Vacant/Underutilized: 13%

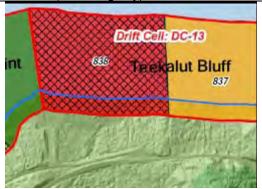
Priority Species/Habitat: Area of Ecological Significance, Pacific Herring Spawning & adult

holding areas, Surf Smelt/Sand Lance Spawning, Bald Eagle

**Shoreform Change:** -980 (Bluff-backed Beach)

Critical Areas: Cat. 1 & 2 CARA, Freq. Flooded Area, Streams (U), Mod. Geohazard Land Use: LAMIRD, Public Facility, Rural Residential; Prohibited Shellfish Harvest Area Known Cultural and Historic Resources: Landform referent and place name for Teekalet

Bluffs; Port Gamble Historic District (Natl. Registry)





North I	North Hood Canal Drift Cell DC-13 (Teekalut Bluff)									
NAU#	Dominant Process (DP)	DP Stressors	Controlling Factors (CF)	CF Stressors	Prioritization Recommendations					
831	Tidal Erosion, Fluvial & Wave Deposition, Sediment Transport, Wave Erosion (Estuary)	Armoring	Wave Energy (Rocky)	Heavily Modified Areas	Enhance, Create & Restore Site Processes					

North I	North Hood Canal Drift Cell DC-13 (Teekalut Bluff)						
NAU#	Dominant	DP	Controlling	CF	Prioritization		
	Process (DP)	Stressors	Factors (CF)	Stressors	Recommendations		
832	Tidal Erosion, Fluvial & Wave Deposition, Sediment Transport, Wave Erosion (Estuary)	Armoring	Wave Energy (Rocky)	Heavily Modified Areas	Enhance, Create & Restore Site Processes		
833	Tidal Erosion, Fluvial & Wave Deposition, Sediment Transport, Wave Erosion (Estuary)	Armoring	Wave Energy (Rocky)	Heavily Modified Areas	Enhance, Create & Restore Site Processes		
834	Tidal Erosion, Fluvial & Wave Deposition, Sediment Transport, Wave Erosion (Estuary)	Armoring	Wave Energy (Rocky)	Heavily Modified Areas	Enhance, Create & Restore Site Processes		
835	Sediment Transport, Wave Erosion (Open)	Armoring	Wave Energy (Rocky)		Enhance		
836	Sediment Transport. Wave Erosion (Open), Fluvial Deposition	Armoring, Pilings	Wave Energy (Rocky), Frequency of Disturbance	Pilings	Enhance and Restore Site Processes		
837	Sediment Transport, Wave Erosion (Open)	Armoring, Groins	Frequency of Disturbance	Overhanging Structures	Enhance		
838	Sediment Transport, Wave Erosion (Open)	Armoring, Boat Launches, Culverts	Substrate		Enhance, Create & Restore Site Processes		

North Hood Canal Drift Cell DC-14 (Salisbury Point)

**Drift Cell Disturbance Score:** Low (1)

Length (miles): 1.95 % Armored: 45

Geomorphic Type: Open

Fluvial Influences (PSNERP #s): 20044, 20048, 20049, 20057, 20070

Terrestrial Veg: Closed Canopy- 48.59%, Non-forest - 51.41%, Other Natural Veg - 0%, Tansy,

Knotweed

Marine Veg: Eelgrass (continuous, patchy)

Overhanging Veg: 25-50%

Public Access: 1 Park, 2 Beach, 2 View

**Current Population Est: 193** 

**Future Build-out Population Est: 213** 

% of Total Parcels Vacant/Underutilized: 10%

Priority Species/Habitat: Estuarine Zone, Pacific Herring Spawning & adult holding areas, Surf

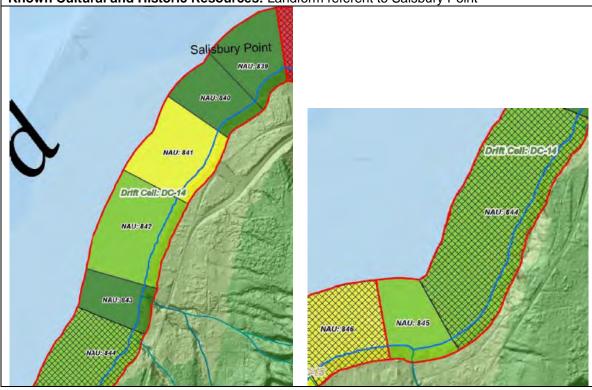
Smelt/Sand Lance Spawning, Bald Eagle

Shoreform Change: 0

Critical Areas: Cat. 2 CARA, Freq. Flooded Area, Streams (F) (N), Mod/High Geohazard

Land Use: Public Facility, Rural Residential

Known Cultural and Historic Resources: Landform referent to Salsbury Point



North H	North Hood Canal Drift Cell DC-14 (Salisbury Point)								
NAU#	Dominant	DP	Controlling	CF	Prioritization				
	Process (DP)	Stressors	Factors (CF)	Stressors	Recommendations				
839	Wave Deposition	Armoring	Frequency of Disturbance		Protect, Conserve, Restore				
840	Sediment Transport, Wave Erosion (Open)	Armoring, Pilings, Floats/Docks	Frequency of Disturbance	Pilings	Conserve, Restore and Restore Site Processes				

North H	North Hood Canal Drift Cell DC-14 (Salisbury Point)							
NAU#	Dominant Process (DP)	DP Stressors	Controlling Factors (CF)	CF Stressors	Prioritization Recommendations			
841	Sediment Transport, Wave Erosion (Open)	Armoring, Marinas	Light	Marinas, Overhanging Structures	Restore, Enhance			
842	Sediment Transport, Wave Erosion (Open)	Armoring, Floats/Docks	Substrate		Conserve, Restore			
843	Sediment Transport, Wave Erosion (Open)	Armoring	Wave Energy (Open)	Armoring	Protect, Conserve, Restore			
844	Sediment Transport, Wave Erosion (Open)	Armoring, Boat Launches, Groins, Floats/Docks	Substrate		Conserve, Restore & Restore Site Processes			
845	Sediment Transport, Wave Erosion (Open)	Armoring, Boat Launches	Frequency of Disturbance	Overhanging Structures	Conserve, Restore			

North Hood Canal Drift Cell DC-15 (Sunset Beach)

**Drift Cell Disturbance Score**: Medium (2)

Length (miles): 2.24 % Armored: 56

Geomorphic Type: Embayment, Open

Fluvial Influences (PSNERP #s): 20070, 20064, 20072, 20082, 20083, 20092

Terrestrial Veg: Closed Canopy – 27.72%, Non-forest – 70.12%, Other Natural Veg – 2.16%,

Knotweed

Marine Veg: Eelgrass (continuous), Kelp (patchy)

Overhanging Veg: 0-25%

Public Access: 1 Park, 1 Undeveloped beach access; 3 Undeveloped view (beach?) access

**Current Population Est: 285** 

**Future Build-out Population Est: 323** 

% of Total Parcels Vacant/Underutilized: 12%

Priority Species/Habitat: Pacific Herring Spawning, Surf Smelt/Sand Lance Spawning

Shoreform Change: 0

Critical Areas: Cat. 1 & 2 CARA, Freq. Flooded Area, Streams (F) (N), Mod. Geohazard

Land Use: Public Facility, Rural Residential; 305(b) Waters of Concern

Known Cultural and Historic Resources: Unknown







North I	North Hood Canal Drift Cell DC-15 (Sunset Beach)							
NAU#	Dominant	DP	Controlling	CF	Prioritization			
INAU #	Process (DP)	Stressors	Factors (CF)	Stressors	Recommendations			
846	Wave Deposition	Armoring	Substrate		Conserve, Restore, Enhance & Restore Site Processes			
847	Sediment Transport, Wave Erosion (Open), Wave Deposition	Armoring, Boat Launch, Groins	Substrate		Conserve, Restore, Enhance			
848	Sediment Transport, Wave Erosion (Open)	Armoring, Boat Launches, Pilings, Groins	Water Quality	Water Quality	Conserve, Restore, Enhance			
849	Fluvial Deposition	Armoring	Water Quality	Water Quality	Conserve, Restore, Enhance			
850	Sediment Transport, Wave Erosion (Open)	Armoring	Substrate	Navigation Channel	Restore, Enhance			
851	Sediment Transport, Wave Erosion (Open), Fluvial Deposition	Armoring, Boat Launches, Pilings, Marinas, Groins	Substrate	Navigation Channel	Restore, Enhance & Restore Site Processes			
852	Sediment Transport, Wave Erosion (Open)	Armoring, Pilings, Marinas, Floats/Docks	Substrate	Navigation Channel	Restore, Enhance & Restore Site Processes			

North Hood Canal Drift Cell DC-16 (Lofall)

**Drift Cell Disturbance Score:** Medium (2)

Length (miles): 1.72 % Armored: 29

Geomorphic Type: Open

Fluvial Influences (PSNERP #s): 20092, 20097, 20101, 20108

**Terrestrial Veg:** Closed Canopy – 51.20%, Non-forest – 48.73%, Other Natural Veg – 0.06%

Marine Veg: Eelgrass (continuous), Kelp (patchy)

Overhanging Veg: 25-50%

Public Access: None Current Population Est: 158

**Future Build-out Population Est: 183** 

% of Total Parcels Vacant/Underutilized: 14%

Priority Species/Habitat: Estuarine Zone, Surf Smelt/Sand Lance Spawning, Bald Eagle

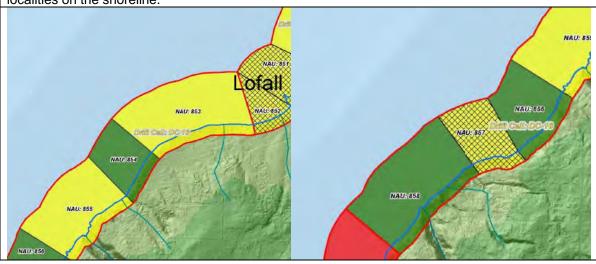
Shoreform Change: 0

Critical Areas: Cat. 1 & 2 CARA, Critical Drainage Area, Freq. Flooded Area, Streams (F) (N),

Mod/High Geohazard Land Use: Rural Residential

**Known Cultural and Historic Resources:** Landform referent to shoreline and place names for

localities on the shoreline.



North I	North Hood Canal Drift Cell DC-16 (Lofall)								
NAU#	Dominant Process (DP)	DP Stressors	Controlling Factors (CF)	CF Stressors	Prioritization Recommendations				
853	Wave Deposition	Armoring, Pilings	Water Quality	Water Quality	Conserve, Restore, Enhance and Restore Site Processes				
854	Sediment Transport, Wave Erosion (Open)	Armoring, Boat Launch	Wave Energy (Open)	Armoring	Protect, Conserve, Restore				
855	Sediment Transport, Wave Erosion (Open), Fluvial Deposition	Armoring, Pilings, Groins	Frequency of Disturbance	Pilings, Overhanging Structures	Conserve, Restore, Enhance				
856	Sediment Transport, Wave	Armoring, Boat Launch	Substrate		Protect, Conserve, Restore				

North Hood Canal Drift Cell DC-16 (Lofall)								
NAU#	Dominant Process (DP)	DP Stressors	Controlling Factors (CF)	CF Stressors	Prioritization Recommendations			
	Erosion (Open)							
857	Sediment Transport, Wave Erosion (Open)	Armoring, Boat Launch, Pilings	Substrate		Conserve, Restore, Enhance & Restore Site Processes			
858	Sediment Transport, Wave Erosion (Open)	Armoring	Frequency of Disturbance	Overhanging Structures	Protect, Conserve, Restore			

North Hood Canal Drift Cell DC-17 (Vinland)

**Drift Cell Disturbance Score:** High (3)

Length (miles): 2.85 % Armored: 17

Geomorphic Type: Embayment, Open

**Fluvial Influences (PSNERP #s):** 20108, 20500, 20123, 20499, 20130, 20133, 20139, 20148 **Terrestrial Veg:** Closed Canopy – 62.47%, Non-forest – 32.59%, Other Natural Veg – 4.95%,

**Bull & Canada Thistles** 

Marine Veg: Eelgrass (continuous)
Overhanging Veg: 50-75%

Public Access: None Current Population Est: 218

Future Build-out Population Est: 248

% of Total Parcels Vacant/Underutilized: 10%

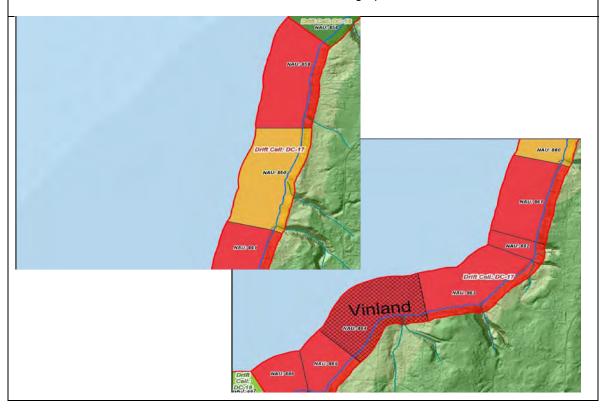
Priority Species/Habitat: Area of Ecological Significance, Surf Smelt/Sand Lance Spawning,

Bald Eagle, Osprey Shoreform Change: 0

Critical Areas: Cat. 2 CARA, Streams (F) (N), Mod/High Geohazard

Land Use: Military, Rural Residential; 303(d) Vinland

Known Cultural and Historic Resources: Artifacts; Geographic referent to shoreline.



North Hood Canal Drift Cell DC-17 (Vinland)								
NAU#	Dominant Process (DP)	DP Stressors	Controlling Factors (CF)	CF Stressors	Prioritization Recommendations			
859	Sediment Transport, Wave Erosion (Open)	Armoring, Pilings	Light	Overhanging Structures	Enhance, Create			
860	Sediment	Armoring,	Light	Overhanging	Enhance			

North Hood Canal Drift Cell DC-17 (Vinland)									
NAU#	Dominant	DP	Controlling	CF	Prioritization				
	Process (DP)	Stressors	Factors (CF)	Stressors	Recommendations				
	Transport, Wave Erosion (Open)	Groins		Structures					
861	Sediment Transport, Wave Erosion (Open)	Armoring, Pilings	Water Quality	Water Quality	Enhance, Create				
862	Sediment Transport, Wave Erosion (Open)	Armoring, Pilings	Water Quality	Water Quality	Enhance, Create				
863	Sediment Transport, Wave Erosion (Open)	Armoring, Floats/Docks	Water Quality	Water Quality	Enhance, Create & Restore Site Processes				
864	Sediment Transport, Wave Erosion (Open), Fluvial Deposition	Armoring, Boat Launches, Groins	Water Quality	Water Quality, Heavily Modified Areas	Enhance, Create				
865	Sediment Transport, Wave Erosion (Open), Tidal Erosion, Fluvial Deposition, Wave Deposition		Slope	Heavily Modified Areas	Enhance, Create				
866	Wave Deposition	Marinas	Slope	Marinas, Heavily Modified Areas	Enhance, Create				

North Hood Canal Drift Cell DC-18 (North Bangor)

**Drift Cell Disturbance Score:** Low (1)

Length (miles): 1.64 % Armored: 0

Geomorphic Type: Open

Fluvial Influences (PSNERP #s): 20148, 20151, 20160

Terrestrial Veg: Closed Canopy – 59.43%, Non-forest – 22.01%, Other Natural Veg – 18.56%

Marine Veg: Eelgrass (continuous, patchy), Kelp (patchy)

Overhanging Veg: 50-75%

Public Access: None Current Population Est: 0

Future Build-out Population Est: 0

% of Total Parcels Vacant/Underutilized: 0%

Priority Species/Habitat: Area of Ecological Significance, Estuarine Zone, Surf Smelt/Sand

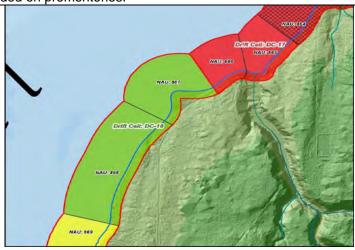
Lance Spawning, Bald Eagle, Great Blue Heron

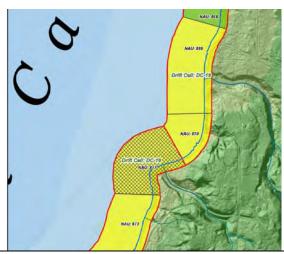
**Shoreform Change:** 0 **Critical Areas:** Cat. 1 CARA

Land Use: Military

Known Cultural and Historic Resources: Artifacts; The drift cell has two archaeological shell

midden sites recorded on promontories.





North Hood Canal Drift Cell DC-18 (North Bangor)								
NAU#	Dominant Process (DP)	DP Stressors	Controlling Factors (CF)	CF Stressors	Prioritization Recommendations			
867	Wave Deposition		Slope	Heavily Modified Areas	Conserve, Restore			
868	Sediment Transport, Wave Erosion (Open)		Slope	Heavily Modified Areas	Conserve, Restore			
869	Sediment Transport, Wave Erosion (Open)	Marinas	Slope	Marinas, Heavily Modified Areas	Restore, Enhance			
870	Sediment Transport, Wave Erosion (Open)		Water Quality	Heavily Modified Areas, Water Quality	Restore, Enhance			

North Hood Canal Drift Cell DC-19 (Central Bangor)

**Drift Cell Disturbance Score:** Low (1)

Length (miles): 3.59

% Armored: 9

Geomorphic Type: Open

Fluvial Influences (PSNERP #s): 20160, 20167, 20506, 20168, 20169, 20170

**Terrestrial Veg:** Closed Canopy – 65.44%, Non-forest – 30.86%, Other Natural Veg – 3.70%

Marine Veg: Eelgrass (continuous, patchy), Kelp (patchy)

Overhanging Veg: 25-50%

Public Access: None Current Population Est: 0

Future Build-out Population Est: 0

% of Total Parcels Vacant/Underutilized: 0%

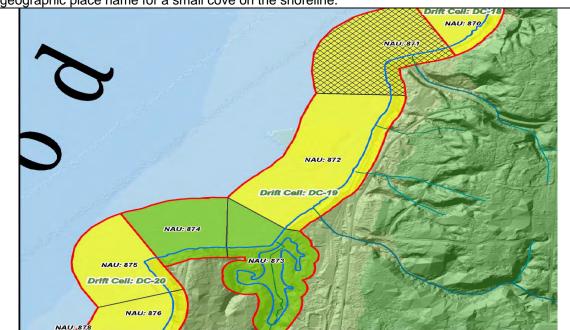
Priority Species/Habitat: Area of Ecological Significance, Surf Smelt/Sand Lance Spawning,

Osprey

Shoreform Change: 0 Critical Areas: Cat. 1 CARA Land Use: Military; 303(D)

Known Cultural and Historic Resources: Place name for Devil's Hole mythological place and a

geographic place name for a small cove on the shoreline.



North I	North Hood Canal Drift Cell DC-19 (Central Bangor)						
NAU#	Dominant	DP	Controlling	CF	Prioritization		
NAU #	Process (DP)	Stressors	Factors (CF)	Stressors	Recommendations		
871	Wave Deposition	Armoring, Marinas	Water Quality	Marinas, Heavily Modified Areas, Water Quality	Restore, Enhance & Restore Site Processes		
872	Sediment Transport, Wave Erosion (Open)	Armoring, Marinas	Water Quality	Marinas, Heavily Modified Areas, Water Quality	Restore, Enhance		

284

North I	North Hood Canal Drift Cell DC-19 (Central Bangor)						
NAU#	Dominant	DP	Controlling	CF	Prioritization		
IIAU #	Process (DP)	Stressors	Factors (CF)	Stressors	Recommendations		
873	Wave Deposition		Slope	Heavily Modified Areas	Conserve, Restore		
874	Sediment Transport, Wave Erosion (Open)		Slope	Heavily Modified Areas	Conserve, Restore		

North Hood Canal Drift Cell DC-20 (South Bangor)

**Drift Cell Disturbance Score:** Low (1)

Length (miles): 1.46 % Armored: 7

Geomorphic Type: Open

Fluvial Influences (PSNERP #s): 20170

Terrestrial Veg: Closed Canopy – 49.38%, Non-forest – 41.31%, Other Natural Veg – 9.31%

Marine Veg: Eelgrass (patchy), Kelp (patchy)

Overhanging Veg: 25-50%

Public Access: None Current Population Est: 18

Future Build-out Population Est: 20

% of Total Parcels Vacant/Underutilized: 11%

Priority Species/Habitat: Area of Ecological Significance, Estuarine Zone, Surf Smelt/Sand

Lance Spawning, Bald Eagle, Great Blue Heron, Mountain Quail

**Shoreform Change:** -1011 (Barrier Beach)

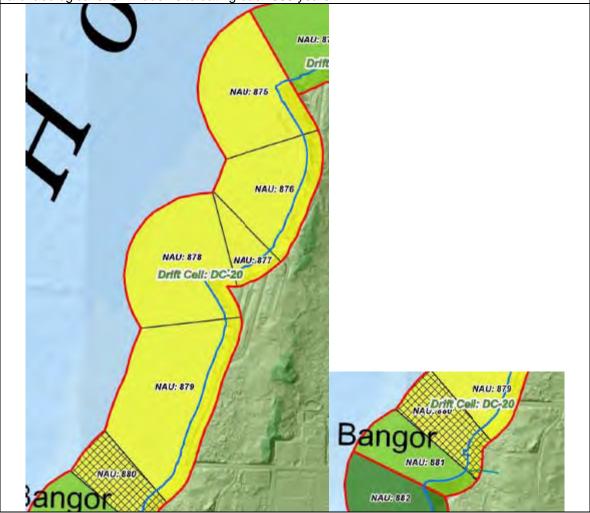
Critical Areas: Frequently Flooded Area, Streams (N)

Land Use: Military, Rural Residential; 303(d)

Known Cultural and Historic Resources: Artifacts; Geographic landform referent to King's Spit

and place name for a mythological place at Devil's Hole. The drift cell has a recorded

archaeological shell midden site dating back 900 years.



North H	North Hood Canal Drift Cell DC-20 (South Bangor)						
NAU#	Dominant	DP	Controlling	CF	Prioritization		
NAU #	Process (DP)	Stressors	Factors (CF)	Stressors	Recommendations		
875	Wave Deposition	Armoring, Marinas	Slope	Marinas, Heavily Modified Areas	Restore, Enhance		
876	Wave Erosion (Open), Sediment Transport	Armoring, Marinas	Slope	Marinas, Heavily Modified Areas	Restore, Enhance		
877	Wave Erosion (Open), Sediment Transport	Marinas	Water Quality	Marinas, Heavily Modified Areas, Water Quality	Restore, Enhance		
878	Wave Deposition	Marinas	Water Quality	Marinas, Heavily Modified Areas, Water Quality	Restore, Enhance and Restore Site Processes		
879	Wave Erosion (Open), Sediment Transport		Water Quality	Heavily Modified Areas, Water Quality	Restore, Enhance		
880	Wave Erosion (Open), Sediment Transport	Armoring, Boat Launches, Culverts, Pilings, Marinas	Light	Floats and docks w/floats, Marinas, Heavily Modified Areas	Restore, Enhance & Restore Site Processes		
881	Wave Deposition	Pilings, Marinas	Water Quality	Marinas, Water Quality	Conserve, Restore and Restore Site Processes		

North Hood Canal Drift Cell DC-21 (Olympic View Drive)

**Drift Cell Disturbance Score:** Medium (2)

Length (miles): 3.2 % Armored: 26

Geomorphic Type: Embayment, Open

Fluvial Influences (PSNERP #s): 20170, 20198, 20538, 20201, 20203, 20217, 20484, 20224,

20226, 20227

Terrestrial Veg: Closed Canopy - 61.14%, Non-forest - 34.15%, Other Natural Veg - 4.70%,

Tansy

Marine Veg: Eelgrass (patchy), Kelp (continuous, patchy)

Overhanging Veg: 50-75%

Public Access: None Current Population Est: 278

Future Build-out Population Est: 328 % of Total Parcels Vacant/Underutilized: 3%

Priority Species/Habitat: Surf Smelt/Sand Lance Spawning, Bald Eagle, Great Blue Heron

**Shoreform Change:** 0

Critical Areas: Cat. 1 & 2 CARA, Frequently Flooded Area, Streams (F) (N), Mod/High

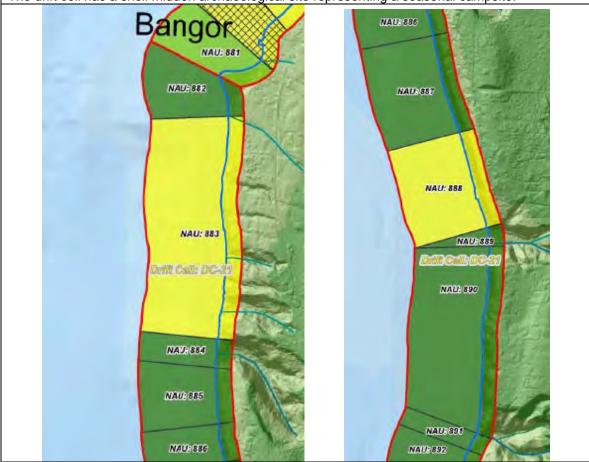
Geohazard

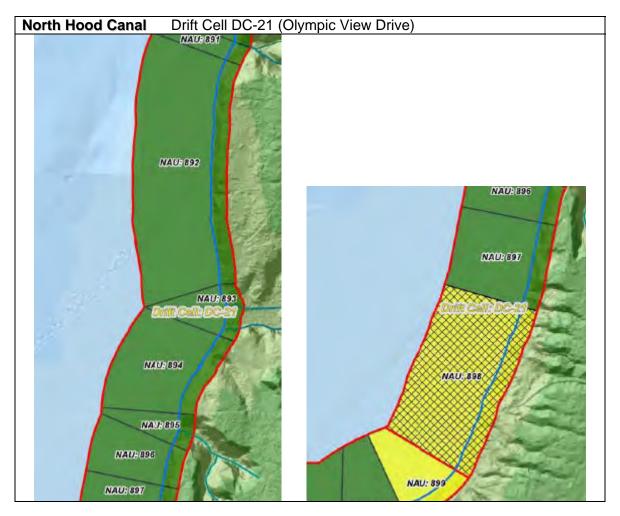
Land Use: Rural Protection, Rural Residential, Federal (Superfund) Cleanup site, Unclassified

Shellfish Harvest Area

**Known Cultural and Historic Resources:** Artifacts; Geographic landform referent to King's Spit.

The drift cell has a shell midden archaeological site representing a seasonal campsite.





North I	North Hood Canal Drift Cell DC-21 (Olympic View Drive)					
NAU#	Dominant Process (DP)	DP Stressors	Controlling Factors (CF)	CF Stressors	Prioritization Recommendations	
882	Wave Deposition	Armoring	Water Quality	Water Quality	Protect, Conserve, Restore	
883	Sediment Transport, Wave Erosion (Open)	Armoring, Boat Launches, Floats/Docks	Water Quality	Water Quality	Conserve, Restore, Enhance	
884	Wave Deposition	Armoring	Frequency of Disturbance		Protect, Conserve, Restore	
885	Sediment Transport, Wave Erosion (Open)	Armoring, Boat Launch	Substrate		Protect, Conserve, Restore	
886	Sediment Transport, Wave Erosion (Open)	Armoring	Frequency of Disturbance		Protect, Conserve, Restore	
887	Sediment Transport, Wave Erosion (Open)	Armoring, Pilings	Substrate		Protect, Conserve, Restore	
888	Sediment Transport, Wave	Armoring	Substrate		Conserve, Restore, Enhance	

North Hood Canal Drift Cell DC-21 (Olympic View Drive)						
NAU#	Dominant Process (DP)	DP Stressors	Controlling Factors (CF)	CF Stressors	Prioritization Recommendations	
	Erosion (Open)		, ,			
889	Fluvial Deposition		Light	Overhanging Structures	Protect, Conserve, Restore	
890	Sediment Transport, Wave Erosion (Open)	Armoring	Wave Energy (Open)	Armoring	Protect, Conserve, Restore	
891	Sediment Transport, Wave Erosion (Open), Fluvial Deposition	Armoring	Frequency of Disturbance		Protect, Conserve, Restore	
892	Sediment Transport, Wave Erosion (Open)	Armoring, Boat Launches, Pilings, Groins, Floats/Docks	Substrate		Conserve, Restore, Enhance and Restore Site Processes	
893	Fluvial Deposition	Armoring	Water Quality		Protect, Conserve, Restore	
894	Sediment Transport, Wave Erosion (Open)	Floats/Docks	Light	Piers, floats & docks w/floats	Protect, Conserve, Restore	
895	Sediment Transport, Wave Erosion (Open)		Substrate		Protect, Conserve, Restore	
896	Sediment Transport, Wave Erosion (Open)		Water Quality		Protect, Conserve, Restore	
897	Sediment Transport, Wave Erosion (Open)	Armoring, Boat Launches	Substrate		Protect, Conserve, Restore	
898	Sediment Transport, Wave Erosion (Open)	Armoring, Boat Launches, Groins Floats/Docks,	Substrate		Conserve, Restore, Enhance & Restore Site Processes	

# 3.4.2 Freshwater Shoreline

# 3.4.2.1 Foulweather Bluff Preserve

Water Flow Processes		Water Quality	Riparian Habitat
Landscape (Watershed	Site (Shoreline Jurisdiction)	Kitsap County Health District	Vegetation, LWD, Soils, etc.
Delivery: Importance: Low Impairment: Low Synthesis: Conservation 1	- None	- None	- Abundant LWD along the marine barrier beach and along the back of the brackish lagoon and marsh (aerials)
Surface Storage: Importance: High Impairment: Low Synthesis: Protection 1			- Tall alders near Twin Spits Rd, followed by second growth western red cedar and hemlock,
Groundwater Recharge: Importance: Low Impairment: Low Synthesis: Conservation 1			some doug fir and madrona  - The brackish marsh supports
Groundwater Discharge: Importance: Moderate-High Impairment: Low			over 50 plant species, both fresh and marine (TNC website)
Synthesis: Protection 2			- Soils: Peat
Water Flow Synthesis: Importance: Moderate			
Impairment: Low			
Synthesis: Protection 3			

FOULWEATHER BLUFF PRESERVE PSNERP Watershed # 20007, 20008 BIOLOGICAL RESOURCES						
Salmonids	Salmonids Species Noxious/Invasive Species Other Designations					
Known Present Known Present Known Present Non-regulatory						
- Unknown	- Bald Eagle (1)	- None (however, poison hemlock and policeman's impatiens are in adjacent watersheds)	- None			

FOULWEATHER BLUFF PRESERVE PSNERP Watershed # 20007, 20008 LAND USE (BUILD ENVIRONMENT)					
Land Use	Watershed Land Cover	Publicly Owned Lands	Critical Areas	Modifications & Utilities	
Comprehensive Plan Designations	PSNERP (Watersheds)		Regulated	Shoreline Jurisdiction Only	
Landscape (watershed): - Rural Residential  Site (shoreline jurisdiction): - Rural Residential	2007       2008         Area:       81       57         Stream Miles:       0       0         Drains to Drift Cell #: DC-3       0         Pasture:       0       0         Scrub/Shrub:       0       0         Grassland:       1       1         Wetland:       21       4         Deciduous:       10       12         Evergreen:       33       16         Mixed:       9       19         Total Forested:       52       47         64%       82%         Total Impervious:       2       2         2%       4%	- Foulweather Bluff Preserve (The Nature Conservancy- parking along Twin Spits Rd, public access during daylight hours, stewards on-site to answer questions, 1 mile of trail)	- Cat.2 CARA (partial) - Wetland	- KPUD-North Peninsula	

# FOULWEATHER BLUFF PRESERVE PSNERP Watershed # 20007, 20008

#### **RECOMMENDATIONS**

## - Water Flow Management :

- Delivery: For new development, protect forest cover through clustering of structures, roads, utilities and limit clearing to approximately 35% of a site
- Storage: Protect and maintain existing condition by preventing development in floodplains or depressional wetlands and limit sediment transport into depressional wetlands by maintaining adequate buffers
- Groundwater Recharge: Locate higher-intensity development in areas with lower permeability. Otherwise, select land use activities that minimize the use of impervious surfaces. This includes agriculture and clustered low-density residential development.
- Groundwater Discharge: Protect and maintain discharge areas by preventing development that will permanently alter natural discharge patterns (impervious structures and surfaces). Other uses such as agriculture should avoid use of ditches in discharge zones.

#### **JURISDICTION MAP**



# 3.4.2.2 Miller Lake

MILLER LAKE PSNERP Watershed # 20056 PHYSICAL ENVIRONMENT					
Water Flow Processes		Water Quality	Riparian Habitat		
Landscape (Watershed	Site (Shoreline Jurisdiction)	Kitsap County Health District	Vegetation, LWD, Soils, etc.		
Delivery: Importance: Low Impairment: Moderate Synthesis: Conservation 2	- Lake helps maintain stable stream flows - Lake over 20 acres	- 2009: Martha John Creek has a steady long and short-term trend with moderate water quality	- Floodplain connectivity rated good (<10% connectivity or habitat loss) (Kuttel, 2003)		
Surface Storage: Importance: High Impairment: Moderate Synthesis: Protection 1- Restoration		- 305(b): FCB(4b), Temp(1)	- Miller Lake has a wide, relatively intact coniferous riparian buffer		
Groundwater Recharge: Importance: Low			- Soils: Peat (NE); Till (SW)		
Impairment: Moderate Synthesis: Conservation2					
Groundwater Discharge: Importance: High Impairment: Moderate					
Synthesis: Protection 1-Restoration					
Water Flow Synthesis:					
Importance: Moderate					
Impairment: Moderate					
Synthesis: Protection 3-Restoration					

MILLER LAKE PSNERP Watershed # 20056 BIOLOGICAL RESOURCES					
Salmonids	Salmonids Species Noxious/Invasive Species Other Designations				
Known Present	Known Present	Known Present	Non-regulatory		
- Unknown	- Osprey (2)	- Unknown	- None		

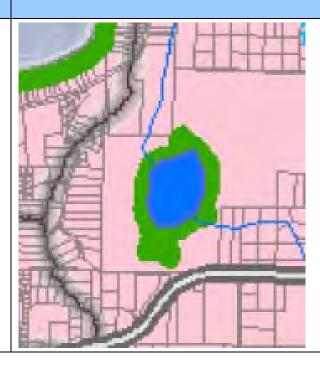
MILLER LA	KE PSNERP Watershed # 20056	5
LAND USE	(BUILD ENVIRONMENT)	

Land Use	Watershed Land Cover	Publicly Owned Lands	Critical Areas	Modifications & Utilities
Comprehensive Plan Designations	PSNERP (Watersheds)		Regulated	Shoreline Jurisdiction Only
Landscape (watershed): - Rural Wooded - Rural Residential - Public Facility - LAMIRD  Site (shoreline jurisdiction): - Rural Wooded  Residential Vacant/Underutilized Parcels: 0%	Area: 1730 Stream Miles: 6 Drains to Drift Cell #: DC-9 Pasture: 49 Scrub/Shrub: 72 Grassland: 131 Wetland: 78 Deciduous: 235 Evergreen: 531 Mixed: 508 Total Forested: 1274 74.00% Total Impervious: 103 6.00%	- None	- Cat.2 CARA (partial)  - Moderate Geologic Hazard (west shore)  - Wetland  - Class 2 Wildlife Habitat Conservation Area  - Lake	- Crossing at 288th St. causes backwatering and debris blockage (removal causes torrent, possibly flushing out juvenile salmonids Port of Kingston - KPUD North Peninsula

# MILLER LAKE PSNERP Watershed # 20056 RECOMMENDATIONS

#### **JURISDICTION MAP**

- Water Flow Management:
  - Delivery: For new development, protect forest cover through clustering of structures, roads, utilities and limit clearing to approximately 35% of a site
  - Storage: Protect and maintain existing condition by preventing development in floodplains or depressional wetlands and limit sediment transport into depressional wetlands by maintaining adequate buffers
  - Groundwater Recharge: Locate higher-intensity development in areas with lower permeability. Otherwise, select land use activities that minimize the use of impervious surfaces. This includes agriculture and clustered low-density residential development.
  - Groundwater Discharge: Protect and maintain discharge areas by preventing development that will permanently alter natural discharge patterns (impervious structures and surfaces). Other uses such as agriculture should avoid use of ditches in discharge zones.



# 3.5 Central Hood Canal

The Central Hood Canal Characterization Area consist of nearly 27 miles of marine shoreline from the Little Anderson Creek Watershed (approximately located at Anderson Hill Road) to the Kitsap-Mason County line, and includes all watersheds that empty into Hood Canal between those points. Within this Characterization Area are the towns of Lone Rock, Seabeck, Camp Union and Holly. The area does not include any cities.

For the marine jurisdiction (200' upland, 1000' intertidal), there are **15 Drift Cells** which are comprised of 96 Nearshore Assessment Units (NAUs). There are 12 known and/or potential public access points within this Characterization Area which includes parks, ports, road-ends, right-of-ways and utility corridors.

For the freshwater jurisdictions, the South Puget Sound Characterization area has **2 Freshwater Shoreline Jurisdictions**:

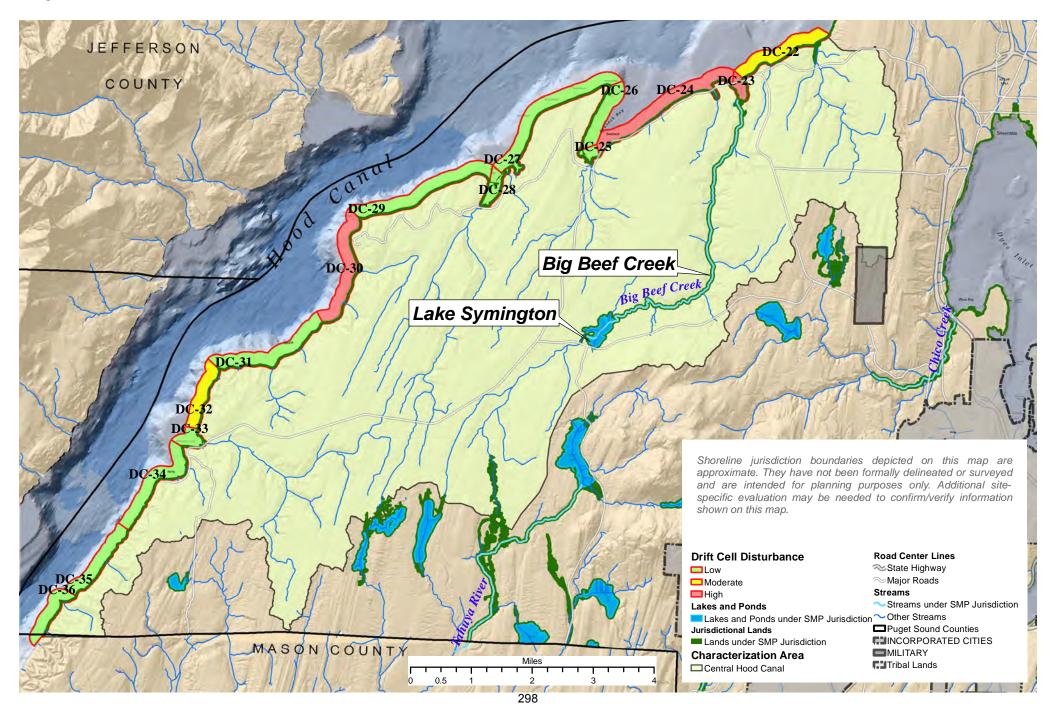
- Lower Big Beef Creek
- Lake Symington

The maps below show the drift cells along the marine shoreline and watershed drainage units in the Central Hood Canal Characterization area, respectively. The color-coding of the drift cells represents the degree of disturbance, ranging from highly disturbed in red to less-disturbed in green. The map depicting the drainage units also shows the minimum required shoreline jurisdiction in green.



# Shoreline Master Program - Central Hood Canal Marine and Freshwater Jurisdiction



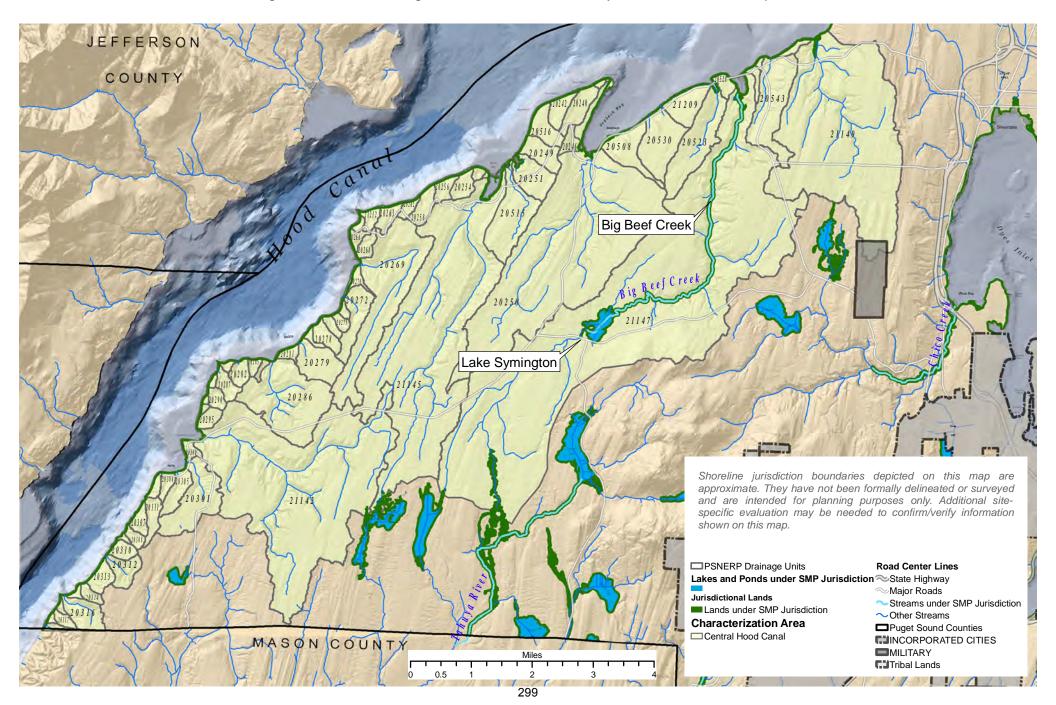




# Shoreline Master Program - Central Hood Canal Drainage Units



Drainage Units from the Puget Sound Nearshore Ecosystem Restoration Project, 2009



#### 3.5.1 Marine Shoreline

# Central Hood Canal Drift Cell DC-22 (Little Anderson)

**Drift Cell Disturbance Score:** Medium (2)

Length (miles): 1.53 % Armored: 37

Geomorphic Type: Embayment, Open

Fluvial Influences (PSNERP #s): 20227, 20229, 21149, 20543, 20552, 21210, 21147

Terrestrial Veg: Closed Canopy-51.62%, Non-forest - 42.81%, Other Natural Veg - 5.58%,

Knotweed

Marine Veg: Eelgrass (continuous), Kelp (patchy)

Overhanging Veg: 0-25% Public Access: 1 Park (view) Current Population Est: 128

**Future Build-out Population Est: 168** 

% of Total Parcels Vacant/Underutilized: 21%

Priority Species/Habitat: Wetlands, Surf Smelt/Sand Lance Spawning, Bald Eagle

**Shoreform Change:** 0

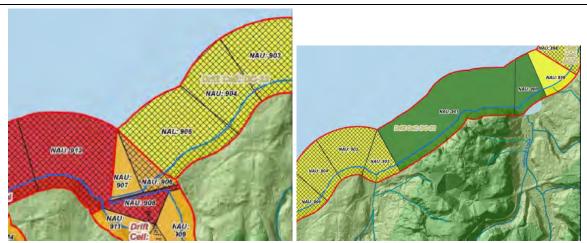
Critical Areas: Cat. 2 CARA, Frequently Flooded Area, Streams (F) (N), Wetlands, Mod/High

Geohazard

Land Use: Rural Protection, Federal (Superfund) Cleanup Site

Known Cultural and Historic Resources: Place name referent to Big Beef Harbor and referent

to a village site at a trail to Dyes Inlet.



Centra	Central Hood Canal Drift Cell DC-22 (Little Anderson)							
NAU #	Dominant Process (DP)	DP Stressors	Controlling Factors (CF)	CF Stressors	Prioritization Recommendations			
899	Wave Deposition	Armoring	Substrate		Conserve, Restore, Enhance			
900	Wave Deposition, Tidal Erosion, Fluvial Deposition	Armoring	Frequency of Disturbance		Protect, Conserve, Restore			
901	Sediment Transport, Wave Erosion (Open)	Armoring	Frequency of Disturbance		Protect, Conserve, Restore			
902	Fluvial Deposition	Armoring, Groins	Light	Floats and docks w/floats	Conserve, Restore, Enhance & Restore Site Processes			
903	Sediment Transport, Wave Erosion (Open)	Armoring	Substrate		Conserve, Restore, Enhance & Restore Site Processes			
904	Sediment Transport, Wave Deposition, Wave Erosion (Open)	Armoring, Boat Launches, Pilings	Substrate		Conserve, Restore, Enhance & Restore Site Processes			
905	Wave Deposition	Armoring	Substrate		Conserve, Restore, Enhance & Restore Site Processes			

# Central Hood Canal Drift Cell DC-23 (Big Beef Harbor)

**Drift Cell Disturbance Score:** High (3)

Length (miles): 1.08

% Armored: 37

Geomorphic Type: Embayment, Open

Fluvial Influences (PSNERP #s): 21210, 21147

**Terrestrial Veg:** Closed Canopy – 59.74%, Non-forest – 27.49%, Other Natural Veg – 12.77%

Marine Veg: Eelgrass (continuous, patchy), Kelp (patchy)

Overhanging Veg: 25-50%
Public Access: 1 ROW view
Current Population Est: 43

**Future Build-out Population Est: 55** 

% of Total Parcels Vacant/Underutilized: 22% Priority Species/Habitat: Wetlands, Bald Eagle Shoreform Change: -1055 (Barrier Beach)

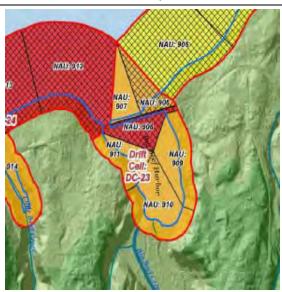
Critical Areas: Cat. 1 CARA, Frequently Flooded Area, Streams (S) (F) (N), Wetlands, Mod.

Geohazard

Land Use: Rural Protection, Public Facility, Leaking Underground Storage Tank

**Known Cultural and Historic Resources:** Geographic place name referent to Big Beef Harbor

and large rock on the shoreline associated with a myth.



Centra	Central Hood Canal Drift Cell DC-23 (Big Beef Harbor)								
NAU #	Dominant Process (DP)	DP Stressors	Controlling Factors (CF)	CF Stressors	Prioritization Recommendations				
906	Wave Deposition	Armoring	Wave Energy (Open)	Armoring	Enhance & Restore Site Processes				
907	Sediment Transport,	Armoring	Wave Energy	Armoring	Enhance				

Centra	Central Hood Canal Drift Cell DC-23 (Big Beef Harbor)								
NAU #	Dominant Process (DP)	DP Stressors	Controlling Factors (CF)	CF Stressors	Prioritization Recommendations				
	Wave Erosion (Open)		(Open)						
908	Wave Deposition, Tidal Erosion, Fluvial Deposition	Armoring, Floats	Light	Floats and docks w/floats, Overhanging Structures	Enhance, Create & Restore Site Processes				
909	Wave Deposition, Tidal Erosion, Fluvial Deposition	Armoring	Light	Overhanging Structures	Enhance				
910	Wave Deposition, Tidal Erosion, Fluvial Deposition		Water Quality	Water Quality	Enhance				
911	Wave Deposition, Tidal Erosion, Fluvial Deposition		Water Quality		Enhance				

# Central Hood Canal Drift Cell DC-24 (Seabeck)

**Drift Cell Disturbance Score:** High (3)

Length (miles): 3.14 % Armored: 66

Geomorphic Type: Embayment, Open

Fluvial Influences (PSNERP #s): 20250, 20508, 20530, 21209, 20528, 20523, 21210 Terrestrial Veg: Closed Canopy– 33.68%, Non-forest – 63.77%, Other Natural Veg – 2.55%,

English Ivy

Marine Veg: Eelgrass (continuous)

Overhanging Veg: 0-25%

Public Access: 1 Marina (Port of Bremerton/Seabeck)

**Current Population Est: 300** 

**Future Build-out Population Est: 363** 

% of Total Parcels Vacant/Underutilized: 18%

Priority Species/Habitat: Area of Ecological Significance, Estuarine, Pacific Herring Spawning,

Surf Smelt/Sand Lance Spawning, Bald Eagle, Purple Martin

Shoreform Change: -109 (Barrier Beach)

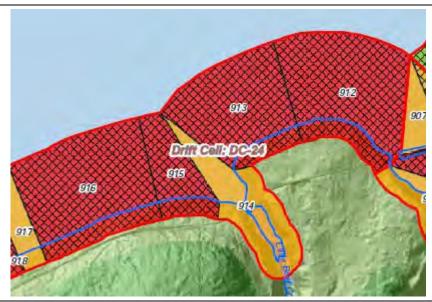
Critical Areas: Cat. 1 CARA, Frequently Flooded area, Streams (F) (N), Wetlands, Mod/High

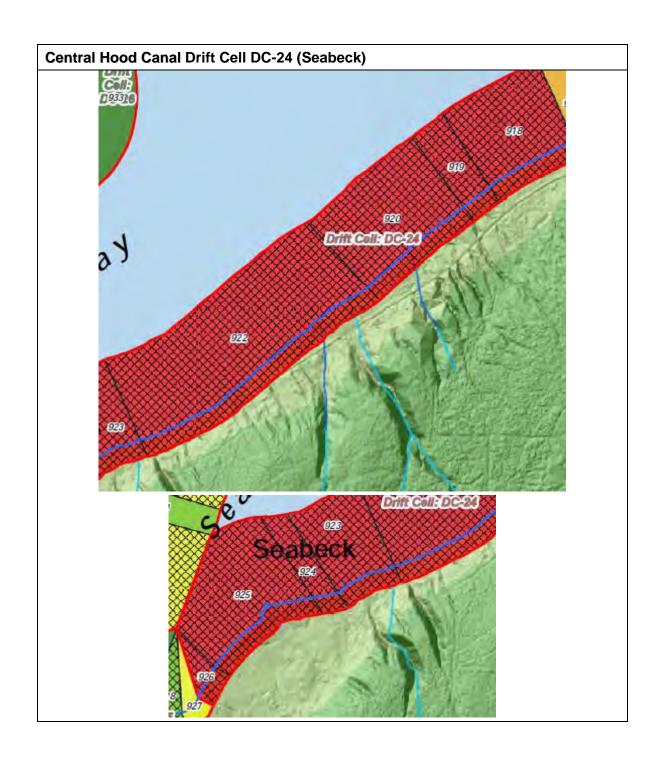
Geohazard

**Land Use:** Rural Wooded, Rural Residential, Rural Protection, Public Facility, Leaking Underground Storage Tank; 305(b) Waters of Concern; Prohibited Shellfish Harvest (western

end)

**Known Cultural and Historic Resources:** Landform referent to shoreline attributes and camping localities on the shoreline.





NAU	Dominant	DP	Controlling	CF	Prioritization
#	Process (DP)	Stressors	Factors (CF)	Stressors	Recommendations
912	Sediment Transport, Wave Erosion (Open)	Armoring, Boat Launches, Culverts, Floats/Docks, Pilings, Groins	Light	Floats and docks w/ floats, Overhanging Structures	Enhance, Create & Restore Site Processes
913	Wave Deposition	Armoring, Groins	Substrate		Enhance, Create & Restore Site Processes
914	Tidal Erosion, Wave Deposition, Fluvial Deposition	Armoring	Substrate		Enhance
915	Sediment Transport, Wave Erosion (Open)	Armoring, Boat Launches, Pilings	Wave Energy (Open)	Armoring, Pilings	Enhance, Create & Restore Site Processes
916	Sediment Transport, Wave Erosion (Open)	Armoring, Boat Launches, Pilings Floats/Docks	Light	Floats and docks w/ floats, Overhanging Structures	Enhance, Create & Restore Site Processes
917	Sediment Transport, Wave Erosion (Open)	Armoring	Light	Overhanging Structures	Enhance, Create & Restore Site Processes
918	Sediment Transport, Wave Erosion (Open)	Armoring, Boat Launches	Substrate		Enhance, Create & Restore Site Processes
919	Sediment Transport, Wave Erosion (Open)	Armoring, Groins	Substrate		Enhance, Create & Restore Site Processes
920	Sediment Transport, Wave Erosion (Open)	Armoring, Boat Launches, Pilings Floats/Docks	Substrate		Enhance, Create & Restore Site Processes
922	Sediment Transport, Wave Erosion (Open), Fluvial	Armoring, Boat Launches, Groins,	Substrate		Enhance, Create & Restore Site Processes

Centra	Central Hood Canal Drift Cell DC-24 (Seabeck)							
NAU #	Dominant Process (DP)	DP Stressors	Controlling Factors (CF)	CF Stressors	Prioritization Recommendations			
	Deposition	Floats/Docks						
923	Wave Deposition	Armoring, Pilings, Groins	Light	Floats and docks w/floats	Enhance, Create & Restore Site Processes			
924	Wave Deposition	Armoring, Pilings	Wave Energy (Open)	Armoring, Pilings	Enhance, Create & Restore Site Processes			
925	Wave Deposition	Armoring, Pilings, Marina	Water Quality	Marina, Water Quality	Enhance, Create & Restore Site Processes			
926	Wave Deposition	Armoring	Water Quality	Water Quality	Enhance, Create & Restore Site Processes			

# Central Hood Canal Drift Cell DC-25 (Nicks Lagoon/Seabeck)

**Drift Cell Disturbance Score:** Low (1)

Length (miles): 0.94 % Armored: 13

Geomorphic Type: Embayment

Fluvial Influences (PSNERP #s): 20238, 20246, 20250

**Terrestrial Veg:** Closed Canopy– 32.30%, Non-forest – 39.11%, Other Natural Veg – 28.59%

Marine Veg: Eelgrass (patchy)
Overhanging Veg: 25-50%
Public Access: 1 Park/Preserve
Current Population Est: 38

**Future Build-out Population Est: 48** 

% of Total Parcels Vacant/Underutilized: 21%

Priority Species/Habitat: Area of Ecological Significance, Wetlands, Pacific Herring Spawning,

**Bald Eagle** 

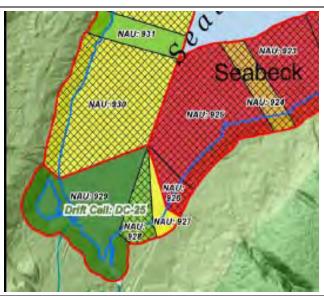
Shoreform Change: 0

Critical Areas: Cat. 1 CARA, Frequently Flooded Area, Streams (F) (N), Wetlands

Land Use: Rural Protection; 305(b) Waters of Concern

Known Cultural and Historic Resources: Geographic referent to a mythological place at the

head of Seabeck Bay.



Centra	Central Hood Canal Drift Cell DC-25 (Nicks Lagoon/Seabeck)								
NAU #	Dominant Process (DP)	DP Stressors	Controlling Factors (CF)	CF Stressors	Prioritization Recommendations				
927	Fluvial Deposition, Tidal Erosion, Wave Erosion	Armoring	Water Quality	Water Quality	Restore, Enhance				
928	Fluvial	Armoring	Water	Water	Conserve, Restore				

Centra	Central Hood Canal Drift Cell DC-25 (Nicks Lagoon/Seabeck)								
NAU #	Dominant Process (DP)	DP Stressors	Controlling Factors (CF)	CF Stressors	Prioritization Recommendations				
	Deposition, Tidal Erosion, Wave Erosion		Quality	Quality	& Restore Site Processes				
929	Tidal Erosion, Wave Deposition, Fluvial Deposition	Armoring, Floats, Pilings	Water Quality	Water Quality	Protect, Conserve, Restore				

# Central Hood Canal Drift Cell DC-26 (West Seabeck Bay)

**Drift Cell Disturbance Score:** Low (1)

Length (miles): 1.6 % Armored: 32

Geomorphic Type: Open

Fluvial Influences (PSNERP #s): 20238, 20239, 20246

Terrestrial Veg: Closed Canopy- 47.40%, Non-forest - 38.39%, Other Natural Veg - 14.21%,

Marine Veg: Eelgrass (continuous, patchy), Kelp (continuous)

Overhanging Veg: 50-75%

Public Access: None Current Population Est: 88

Future Build-out Population Est: 108

% of Total Parcels Vacant/Underutilized: 18%

Priority Species/Habitat: Area of Ecological Significance, Estuarine Zone, Wetlands, Pacific

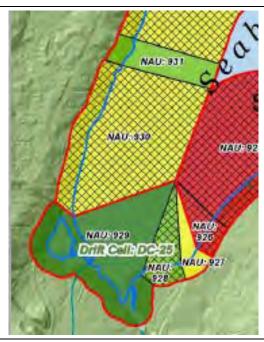
Herring Spawning & Surf Smelt/Sand lance Spawning, Bald Eagle

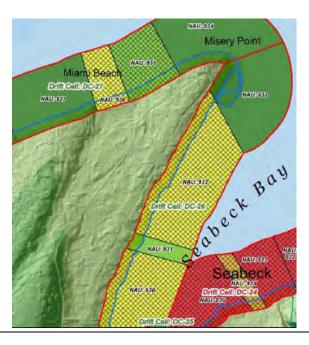
Shoreform Change: 0

Critical Areas: Cat. 2 CARA, Freq. Flooded Area, Wetlands, Mod. Geohazard

Land Use: Rural Residential, Rural Protection; 303(d)

**Known Cultural and Historic Resources:** Geographic place name referent to Misery Point.





Centra	Central Hood Canal Drift Cell DC-26 (West Seabeck Bay)								
NAU #	Dominant Process (DP)	DP Stressors	Controlling Factors (CF)	CF Stressors	Prioritization Recommendations				
930	Sediment Transport, Wave Erosion (Open), Wave Deposition	Armoring, Boat Launches, Pilings,	Water Quality	Water Quality	Restore, Enhance & Restore Site Processes				

Centra	Central Hood Canal Drift Cell DC-26 (West Seabeck Bay)							
NAU #	Dominant Process (DP)	DP Stressors	Controlling Factors (CF)	CF Stressors	Prioritization Recommendations			
		Groins, Floats/Docks						
931	Sediment Transport, Wave Erosion (Open)	Armoring	Water Quality	Water Quality	Conserve, Restore			
932	Sediment Transport, Wave Erosion (Open)	Armoring, Boat Launches, Groins, Floats/Docks	Water Quality	Water Quality	Restore, Enhance & Restore Site Processes			
933	Wave Deposition		Water Quality		Protect, Conserve, Restore			

## Central Hood Canal Drift Cell DC-27 (Miami Beach)

**Drift Cell Disturbance Score:** Low (1)

Length (miles): 2.73 % Armored: 26

Geomorphic Type: Embayment, Open

Fluvial Influences (PSNERP #s): 20239, 20240, 20241, 20242, 20249, 20251, 20515, 20516,

21211

**Terrestrial Veg:** Closed Canopy– 60.75%, Non-forest – 34.43%, Other Natural Veg – 4.81%,

Giant Hogweed

Marine Veg: Eelgrass (continuous, patchy), Salt Marsh Fringe (continuous, patchy)

Overhanging Veg: 50-75%

Public Access: 1 Park; 1 Boat Launch

**Current Population Est: 240** 

Future Build-out Population Est: 288

% of Total Parcels Vacant/Underutilized: 14%

Priority Species/Habitat: Area of Ecological Significance, Pacific Herring Spawning & Surf

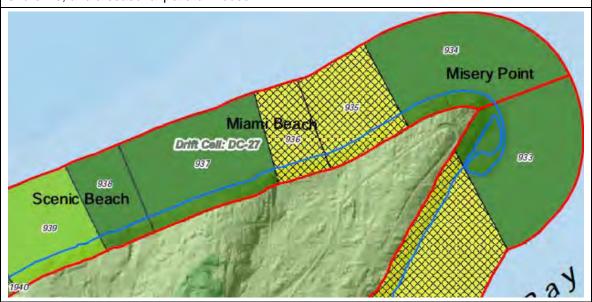
Smelt/Sand Lance Spawning, Bald Eagle

**Shoreform Change:** 0

**Critical Areas:** Cat. 1 & 2 CARA, Freq. Flood. Area, Streams (F) (N), Mod/High Geohazard **Land Use:** Rural Wooded, Rural Residential, Public Facility; 305(b) Waters of Concern

Known Cultural and Historic Resources: Reference to fishing activities, seasonal campsites on

shoreline, and a seasonal potlatch house.





Centra	Central Hood Canal Drift Cell DC-27 (Miami Beach)						
NAU #	Dominant Process (DP)	DP Stressors	Controlling Factors (CF)	CF Stressors	Prioritization Recommendations		
934	Sediment Transport, Wave Erosion (Open)	Armoring	Wave Energy (Open)		Protect, Conserve, Restore		
935	Sediment Transport, Wave Erosion (Open), Wave Deposition	Armoring, Boat Launch, Pilings, Floats/Docks	Light	Floats and docks w/floats, Overhanging Structures	Restore, Enhance & Restore Site Processes		
936	Wave Deposition	Armoring	Substrate		Restore, Enhance & Restore Site Processes		
937	Sediment Transport, Wave Erosion (Open), Wave Deposition	Armoring	Frequency of Disturbance		Protect, Conserve, Restore		
938	Sediment Transport, Wave Erosion (Open)	Armoring	Frequency of Disturbance		Protect, Conserve, Restore		
939	Sediment Transport, Wave Erosion (Open)	Armoring, Floats/Docks	Light	Floats and docks w/floats, Overhanging Structures	Conserve, Restore		
1940	Wave Deposition	Armoring	Frequency of Disturbance		Protect, Conserve, Restore		
940	Sediment Transport, Wave Erosion (Open)	Armoring, Boat Launch, Pilings, Floats/Docks	Light	Floats and docks w/floats, Overhanging Structures	Restore, Enhance & Restore Site Processes		
941	Sediment Transport, Wave Erosion (Open)	Armoring	Wave Energy (Open)	Armoring	Protect, Conserve, Restore		
942	Wave Deposition		Frequency of Disturbance	Overhanging Structures	Protect, Conserve, Restore		
943	Tidal Erosion, Wave Deposition, Fluvial Deposition				Protect, Conserve, Restore		
944	Wave Deposition	Armoring	Frequency of Disturbance	Overhanging Structures	Protect, Conserve, Restore		

# Central Hood Canal Drift Cell DC-28 (Stavis Bay)

**Drift Cell Disturbance Score:** Low (1)

Length (miles): 2.58 % Armored: 0

Geomorphic Type: Embayment, Open

Fluvial Influences (PSNERP #s): 21211, 20515, 21145, 20553

Terrestrial Veg: Closed Canopy - 71.25%, Non-forest - 3.75%, Other Natural Veg - 25.00%

**Marine Veg:** Eelgrass (continuous, patchy), Salt Marsh Fringe (continuous, patchy)

Overhanging Veg: 50-75%

Public Access: 1 Undeveloped Park (divided by private property); 1 view access

**Current Population Est: 30** 

**Future Build-out Population Est: 60** 

% of Total Parcels Vacant/Underutilized: 46%

Priority Species/Habitat: Area of Ecological Significance, Lagoons, Wetlands, Pacific Herring

Spawning, Bald Eagle Shoreform Change: 0

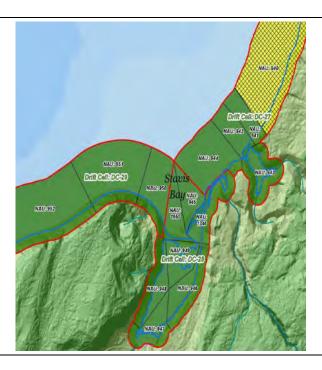
Critical Areas: Cat. 1 & 2 CARA, Frequently Flooded Area, Streams (F) (N), Wetlands,

Mod/High Geohazard

Land Use: Rural Residential; 305(b) Waters of Concern

Known Cultural and Historic Resources: Reference to fishing for flounders and camping on

shoreline.



Centra	Central Hood Canal Drift Cell DC-28 (Stavis Bay)								
NAU #	<b>9</b>								
945	Wave Deposition				Protect, Conserve,				

Centra	Central Hood Canal Drift Cell DC-28 (Stavis Bay)							
NAU #	Dominant Process (DP)	DP Stressors	Controlling Factors (CF)	CF Stressors	Prioritization Recommendations			
					Restore			
1346	Tidal Erosion, Wave Deposition, Fluvial Deposition		Water Quality		Protect, Conserve, Restore			
946	Tidal Erosion, Wave Deposition, Fluvial Deposition		Water Quality		Protect, Conserve, Restore			
947	Tidal Erosion, Wave Deposition, Fluvial Deposition		Frequency of Disturbance	Overhanging Structure	Protect, Conserve, Restore			
948	Tidal Erosion, Wave Deposition, Fluvial Deposition		Water Quality	Water Quality	Protect, Conserve, Restore			
949	Tidal Erosion, Wave Deposition, Fluvial Deposition				Protect, Conserve, Restore			
1950	Wave Deposition		Frequency of Disturbance		Protect, Conserve, Restore			

# Central Hood Canal Drift Cell DC-29 (Hood Canal)

**Drift Cell Disturbance Score:** Low (1)

Length (miles): 2.43 % Armored: 17

Geomorphic Type: Open

Fluvial Influences (PSNERP #s): 20553, 20253, 20254, 20256, 20258, 20262, 20263, 21212 Terrestrial Veg: Closed Canopy– 81.74%, Non-forest – 17.55%, Other Natural Veg – 0.71%

Marine Veg: Eelgrass (continuous, patchy)

Overhanging Veg: 50-75%

Public Access: None Current Population Est: 93

**Future Build-out Population Est: 133** 

% of Total Parcels Vacant/Underutilized: 28%

Priority Species/Habitat: Area of Ecological Significance, Pacific Herring Spawning, Bald Eagle

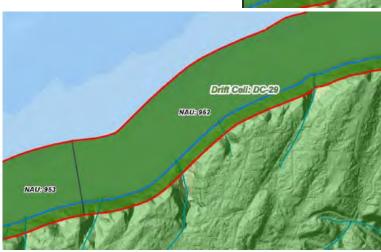
**Shoreform Change:** 0

Critical Areas: Cat. 2 CARA, Frequently Flooded Area, Streams (N) (U), Mod/High Geohazard

Land Use: Rural Residential

Known Cultural and Historic Resources: Reference to fishing in July and August.





Central Hood Canal Drift Cell DC-29 (Hood Canal)					
NAU #	Dominant Process (DP)	DP Stressors	Controlling Factors (CF)	CF Stressors	Prioritization Recommendations
950	Sediment Transport, Wave Erosion (Open)	Armoring, Floats/Docks	Light	Floats and docks w/floats	Protect, Conserve, Restore
951	Sediment Transport, Wave Erosion (Open)		Water Quality		Protect, Conserve, Restore
952	Sediment Transport, Wave Erosion (Open)	Armoring	Frequency of Disturbance	Overhanging Structures	Protect, Conserve, Restore
953	Sediment Transport, Wave Erosion (Open)	Armoring, Boat Launches, Floats/Docks	Substrate		Protect, Conserve, Restore
954	Wave Deposition	Armoring	Frequency of Disturbance	Overhanging Structures Structures	Conserve and Restore

## Central Hood Canal Drift Cell DC-30 (Hood Point)

**Drift Cell Disturbance Score**: High (3)

Length (miles): 2.19 % Armored: 24

Geomorphic Type: Embayment, Open

Fluvial Influences (PSNERP #s): 21212, 20542, 20266, 20268, 20269, 20270, 20272, 20274,

20275, 20276

Terrestrial Veg: Closed Canopy – 83.26%, Non-forest – 10.84%, Other Natural Veg – 5.90%

Marine Veg: Eelgrass (continuous, patchy)

Overhanging Veg: 50-75%

Public Access: 1 Park; 1 Public tidelands (DNR)

**Current Population Est: 55** 

**Future Build-out Population Est: 85** 

% of Total Parcels Vacant/Underutilized: 65%

Priority Species/Habitat: Area of Ecological Significance, Surf Smelt/Sand Lance Spawning,

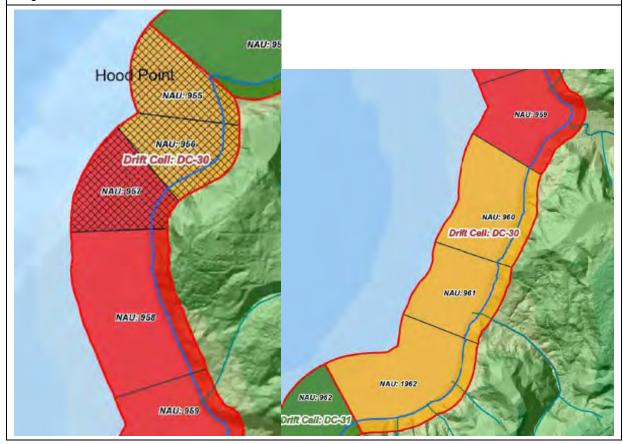
Wetlands, Bald Eagle, Osprey

Shoreform Change: 0

**Critical Areas:** Cat. 2 CARA, Frequently Flooded Area, Mod/High Geohazard **Land Use:** Rural Wooded, Rural Residential, Rural Protection, Public Facility

Known Cultural and Historic Resources: Reference to collecting mussels and fishing in July and

August.



Central Hood Canal Drift Cell DC-30 (Hood Point)							
NAU #	Dominant Process (DP)	DP Stressors	Controlling Factors (CF)	CF Stressors	Prioritization Recommendations		
955	Wave Deposition	Armoring	Substrate		Enhance & Restore Site Processes		
956	Sediment Transport, Wave Erosion (Open)	Armoring, Boat Launches, Groins	Wave Energy (Open)	Armoring	Enhance, Create & Restore Site Processes		
957	Sediment Transport, Wave Erosion (Open)	Armoring, Pilings, Groins	Frequency of Disturbance	Pilings	Enhance, Create & Restore Site Processes		
958	Sediment Transport, Wave Erosion (Open)	Armoring, Pilings, Floats/Docks	Substrate		Enhance, Create		
959	Wave Deposition, Tidal Erosion, Fluvial Deposition	Armoring, Groins	Water Quality	Water Quality	Enhance, Create		
960	Sediment Transport, Wave Erosion (Open)				Enhance		
961	Fluvial Deposition, Sediment Transport, Wave Erosion (Open)	Armoring, Boat Launch, Floats/Docks	Substrate		Enhance		
1962	Sediment Transport, Wave Erosion (Open)	Armoring, Boat Launch	Substrate		Enhance		

### **Central Hood Canal Drift Cell DC-31 (Nellita)**

**Drift Cell Disturbance Score:** Low (1)

Length (miles): 2.14 % Armored: 15

Geomorphic Type: Embayment, Open

Fluvial Influences (PSNERP #s): 20276, 20278, 20279, 20280, 20281, 20282, 20283, 20284,

20285, 20286,

Terrestrial Veg: Closed Canopy – 94.20%, Non-forest – 4.54%, Other Natural Veg – 1.26%

Marine Veg: Eelgrass (continuous)

Overhanging Veg: 50-75%

Public Access: None Current Population Est: 18

**Future Build-out Population Est: 45** 

% of Total Parcels Vacant/Underutilized: 46%

Priority Species/Habitat: Area of Ecological Significance, Surf Smelt/Sand Lance Spawning,

Bald Eagle

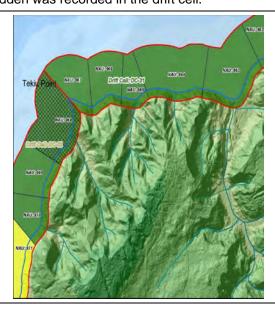
Shoreform Change: 0

Critical Areas: Cat. 2 CARA, Frequently Flooded Area, Streams (F) (N) (U), Mod./High

Geohazard

Land Use: Rural Wooded, Rural Residential

**Known Cultural and Historic Resources:** Artifacts; Reference to camping on the shoreline, fishing off Tekiu Point, and camping at Nellita. A seasonal camp site archaeological shell midden was recorded in the drift cell.





Centra	Central Hood Canal Drift Cell DC-31 (Nellita)								
NAU #	Dominant Process (DP)	DP Stressors	Controlling Factors (CF)	CF Stressors	Prioritization Recommendations				
962	Sediment Transport, Wave Erosion (Open),	Armoring, Boat Launch,	Frequency of Disturbance	Pilings, Overhanging	Protect, Conserve, Restore				

Central Hood Canal Drift Cell DC-31 (Nellita)							
NAU #	Dominant Process (DP)	DP Stressors	Controlling Factors (CF)	CF Stressors	Prioritization Recommendations		
	Fluvial Deposition	Pilings, Floats/Docks		Structures			
963	Fluvial Deposition, Sediment Transport, Wave Erosion (Open)	Pilings	Frequency of Disturbance	Pilings	Protect, Conserve, Restore		
964	Sediment Transport, Wave Erosion (Open)	Boat Launch, Pilings, Floats/Docks	Wave Energy (Open)	Pilings	Protect, Conserve, Restore		
965	Sediment Transport, Wave Erosion (Open), Fluvial Deposition	Armoring	Substrate, Wave Energy (Open)	Armoring	Protect, Conserve, Restore		
966	Sediment Transport, Wave Erosion (Open)	Armoring	Substrate		Protect, Conserve, Restore		
967	Wave Deposition				Protect, Conserve, Restore		

### Central Hood Canal Drift Cell DC-32 (Tekiu Point)

**Drift Cell Disturbance Score:** Medium (2)

Length (miles): 1.13 % Armored: 24

Geomorphic Type: Embayment, Open

Fluvial Influences (PSNERP #s): 20283, 20287, 20289, 20290, 20291, 20293, 20295 Terrestrial Veg: Closed Canopy – 75.73%, Non-forest – 19.73%, Other Natural Veg – 4.54%

Marine Veg: Eelgrass (continuous, patchy)

Overhanging Veg: 50-75%

Public Access: None Current Population Est: 40

**Future Build-out Population Est: 73** 

% of Total Parcels Vacant/Underutilized: 45%

Priority Species/Habitat: Area of Ecological Significance, Surf Smelt/Sand Lance Spawning,

Bald Eagle

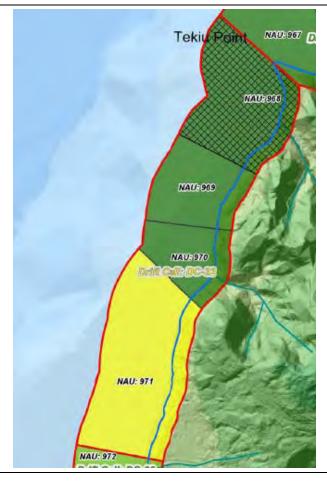
Shoreform Change: 0

Critical Areas: Cat. 2 CARA, Streams (F) (N) (U), Mod/High Geohazard

Land Use: Rural Wooded, Rural Residential

Known Cultural and Historic Resources: Reference to fishing activities off Tekiu Point and

camping on the shoreline.



Centra	Central Hood Canal Drift Cell DC-32 (Tekiu Point)							
NAU #	Dominant Process (DP)	DP Stressors	Controlling Factors (CF)	CF Stressors	Prioritization Recommendations			
968	Wave Deposition, Fluvial Deposition	Armoring, Groins	Substrate		Protect, Conserve, Restore & Restore Site Processes			
969	Sediment Transport, Wave Erosion (Open)	Armoring, Pilings	Light	Floats and docks w/floats	Conserve, Restore, Enhance and Restore Site Processes			
970	Sediment Transport, Wave Erosion (Open)				Protect, Conserve, Restore			
971	Sediment Transport, Wave Erosion (Open)	Armoring, Boat Launches, Pilings	Water Quality	Water Quality	Conserve, Restore, Enhance			

### Central Hood Canal Drift Cell DC-33 (Anderson Cove)

**Drift Cell Disturbance Score:** Low (1)

Length (miles): 0.79 % Armored: 6

Geomorphic Type: Embayment, Open

Fluvial Influences (PSNERP #s): 20295, 20300, 21142

Terrestrial Veg: Closed Canopy – 81.92%, Non-forest – 5.96%, Other Natural Veg – 12.12%

Marine Veg: Eelgrass (continuous)

Overhanging Veg: 50-75%

Public Access: 1 ROW view access

**Current Population Est: 5** 

**Future Build-out Population Est: 15** 

% of Total Parcels Vacant/Underutilized: 67%

Priority Species/Habitat: Area of Ecological Significance, Wetlands

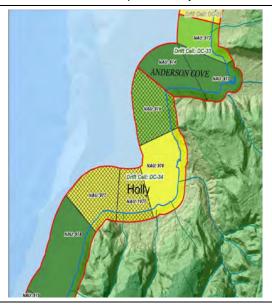
**Shoreform Change:** 0

Critical Areas: Cat. 2 CARA, Frequently Flooded Area, Streams (F) (N), Mod/High Geohazard

**Land Use:** Rural Wooded, Rural Residential; 303(d)

Known Cultural and Historic Resources: Reference to summer camps in Anderson Cove for

clamming and fishing and landform referent for promontory.



Centra	Central Hood Canal Drift Cell DC-33 (Anderson Cove)								
NAU #	Dominant Process (DP)	DP Stressors	Controlling Factors (CF)	CF Stressors	Prioritization Recommendations				
972	Sediment Transport, Wave Erosion (Open)	Armoring, Culverts, Pilings	Water Quality	Water Quality	Conserve, Restore				
973	Wave Deposition, Tidal Erosion,	Floats,	Water	Water	Protect, Conserve,				

Centra	Central Hood Canal Drift Cell DC-33 (Anderson Cove)								
NAU #	Dominant Process (DP)	DP Stressors	Controlling Factors (CF)	CF Stressors	Prioritization Recommendations				
	Fluvial Deposition	Pilings	Quality	Quality	Restore				
974	Sediment Transport, Wave Erosion (Open)	Pilings	Water Quality	Water Quality	Protect, Conserve, Restore				

### **Central Hood Canal Drift Cell DC-34 (Holly)**

**Drift Cell Disturbance Score:** Low (1)

Length (miles): 2.01 % Armored: 27

Geomorphic Type: Embayment, Open

Fluvial Influences (PSNERP #s): 20300, 20301, 20302, 20305, 20306, 20307, 20311 Terrestrial Veg: Closed Canopy – 69.37%, Non-forest – 30.63%, Other Natural Veg – 0%,

Yellow Flag Iris, Knotweed

Marine Veg: Eelgrass (continuous, patchy)

Overhanging Veg: 50-75%

Public Access: 1 ROW view

Current Population Est: 113

**Future Build-out Population Est: 178** 

% of Total Parcels Vacant/Underutilized: 34%

Priority Species/Habitat: Area of Ecological Significance, Estuarine Zone, Surf Smelt/Sand

Lance Spawning

**Shoreform Change:** 0

Critical Areas: Cat. 1 & 2 CARA, Frequently Flooded area, Streams (F) (N) (U), Mod/High

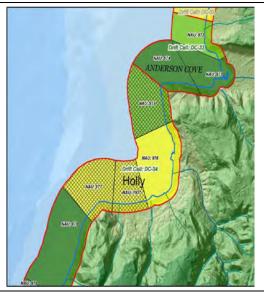
Geohazard

Land Use: Rural Wooded, Rural Residential; 303(d)

Known Cultural and Historic Resources: Landform referent for promontory, reference to sea

mammal hunting activities, and reference to summer camps along the shoreline.





Centra	Central Hood Canal Drift Cell DC-34 (Holly)								
NAU #	Dominant Process (DP)	DP Stressors	Controlling Factors (CF)	CF Stressors	Prioritization Recommendations				
975	Sediment Transport, Wave Erosion (Open)	Armoring, Boat Launch	Water Quality	Water Quality	Conserve, Restore & Restore Site Processes				

Centra	Central Hood Canal Drift Cell DC-34 (Holly)								
NAU #	Dominant Process (DP)	DP Stressors	Controlling Factors (CF)	CF Stressors	Prioritization Recommendations				
976	Fluvial Deposition	Armoring, Pilings	Water Quality	Water Quality	Restore, Enhance				
1977	Wave Deposition	Armoring	Water Quality	Water Quality	Restore, Enhance & Restore Site Processes				
977	Sediment Transport, Wave Erosion (Open)	Armoring, Boat Launches	Water Quality	Water Quality	Restore, Enhance & Restore Site Processes				
978	Sediment Transport, Wave Erosion (Open)	Armoring	Wave Energy (Open)	Armoring	Protect, Conserve, Restore				
979	Sediment Transport, Fluvial Deposition, Wave Erosion (Open)				Protect, Conserve, Restore				
980	Sediment Transport, Wave Erosion (Open)		Water Quality	Water Quality	Protect, Conserve, Restore				

### Central Hood Canal Drift Cell DC-35 (South Holly)

**Drift Cell Disturbance Score:** Low (1)

Length (miles): 1.48 % Armored: 0

Geomorphic Type: Embayment, Open

Fluvial Influences (PSNERP #s): 20307, 20308, 20309, 20310, 20312, 20313, 20314, 20315 Terrestrial Veg: Closed Canopy – 97.36%, Non-forest – 0%, Other Natural Veg – 2.64%

Marine Veg: Eelgrass (patchy)
Overhanging Veg: 75-100%

Public Access: 1 Park (Kayak access only)

**Current Population Est:** 0

**Future Build-out Population Est: 25** 

% of Total Parcels Vacant/Underutilized: 44%

Priority Species/Habitat: Area of Ecological Significance

Shoreform Change: 0

Critical Areas: Cat. 2 CARA, Streams (F) (N) (U), Mod. Geohazard

Land Use: Rural Wooded

**Known Cultural and Historic Resources:** Reference to summer campsites along the shoreline.



Centra	Central Hood Canal Drift Cell DC-35 (South Holly)								
NAU #	Dominant Process (DP)	DP Stressors	Controlling Factors (CF)	CF Stressors	Prioritization Recommendations				
1980	Sediment Transport, Wave Erosion (Open)		Water Quality	Water Quality	Protect, Conserve, Restore				
981	Fluvial Deposition		Water Quality	Water Quality	Protect, Conserve, Restore				

Centra	Central Hood Canal Drift Cell DC-35 (South Holly)								
NAU #	Dominant Process (DP)	DP Stressors	Controlling Factors (CF)	CF Stressors	Prioritization Recommendations				
982	Sediment Transport, Wave Erosion (Open)		Water Quality	Water Quality	Protect, Conserve, Restore				
983	Wave Deposition		Water Quality	Water Quality	Protect, Conserve, Restore				

### Central Hood Canal Drift Cell DC-36 (County Line)

**Drift Cell Disturbance Score:** Low (1)

Length (miles): 1.01 % Armored: 7

Geomorphic Type: Embayment, Open

Fluvial Influences (PSNERP #s): 20315, 20316, 20317, 20318, 20320, 20478

**Terrestrial Veg:** Closed Canopy – 81.47%, Non-forest – 10.91%, Other Natural Veg – 7.62%

Marine Veg: Eelgrass (patchy)
Overhanging Veg: 50-75%

Public Access: None Current Population Est: 25

**Future Build-out Population Est: 48** 

% of Total Parcels Vacant/Underutilized: 47%

Priority Species/Habitat: Area of Ecological Significance; Bald Eagle

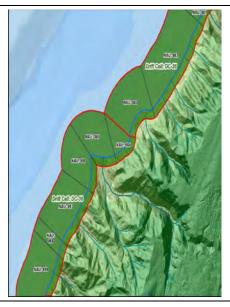
**Shoreform Change:** 0

Critical Areas: Cat. 2 CARA; Freq. Flooded Area, Streams (F) (N) (U), Mod. Geohazard

Land Use: Rural Wooded

Known Cultural and Historic Resources: Geographic landform referent for Chimom Point and

reference to summer camp sites on the shoreline.



Centra	Central Hood Canal Drift Cell DC-36 (County Line)								
NAU #	Dominant Process (DP)	DP Stressors	Controlling Factors (CF)	CF Stressors	Prioritization Recommendations				
984	Sediment Transport, Wave Erosion (Open)		Water Quality	Water Quality	Protect, Conserve, Restore				
985	Fluvial & Wave	Pilings	Frequency of	Pilings	Protect, Conserve,				

Centra	Central Hood Canal Drift Cell DC-36 (County Line)								
NAU #	Dominant Process (DP)	DP Stressors	Controlling Factors (CF)	CF Stressors	Prioritization Recommendations				
	Deposition		Disturbance		Restore				
986	Fluvial & Wave Deposition		Light	Floats and docks w/floats, Overhanging Structures	Protect, Conserve, Restore				
987	Sediment Transport, Wave Erosion (Open)	Armoring, Floats/Docks	Substrate		Protect, Conserve, Restore				
988	Sediment Transport, Wave Erosion (Open)				Protect, Conserve, Restore				
989	Sediment Transport, Wave Erosion (Open)	Armoring	Frequency of Disturbance		Protect, Conserve, Restore				

### 3.5.2 Freshwater Shoreline

## 3.5.2.1 Lower Big Beef Creek

Water Flow Processes		Water Quality	Riparian Habitat
Landscape (Watershed	Site (Shoreline Jurisdiction)	Kitsap County Health District	Vegetation, LWD, Soils, etc.
Delivery: Importance: Moderate-High/Moderate-High Impairment: Moderate/Moderate Synthesis: Protection 2-Restoration / Protection 2-Restoration Surface Storage: Importance: Moderate/High Impairment: Moderate/High Synthesis: Protection 3 / Restoration 1 Groundwater Recharge: Importance: Moderate-High / Moderate-High Impairment: Low / Moderate Synthesis: Protection 2 / Protection 2-Restoration Groundwater Discharge: Importance: Moderate / Moderate-High Impairment: Moderate / Moderate-High Synthesis: Protection 3-Restoration /Restoration 2X Water Flow Synthesis: Importance: Moderate / Moderate-High Impairment: Low/Moderate Synthesis: Protection 3 / Protection 2-Restoration	- Begins in same marsh as Tahuya River, flows through Lake Wm.Symington  - Shallow perched aquifer supplies the majority of base flow. Additionally, the Seabeck Aquifer supplies flow near the mouth (Kuttel, 20003)  - approx. 40 cfs mean annual flow (USGS)	- Summer water temperatures at the outlet of Lake Symington routinely exceed salmonid habitat requirements due to its shallow depth. (Kuttel, 2003)  - 2009: Long and Short-term trend is stationary for fecal coliform  - 305(b): DO(5), pH(1-2), Temperature(5), FCB(1), Fish Habitat(4c), Copper (1)  - 303(d): DO and Temperature	- Steep, moderately confined ravine from lake to RM 2.0; RM 2.0 to mouth, valley widens and gradient drops to less than 1%; this lower reach includes floodplain and complex side-channel habitat.(Kuttel,2003)  - Entire watershed from RM 5.0 (just below lake) upstream was logged between 1920-50.  - Floodplain connectivity rated as Fair. Channel complexity of the lower two miles reduced due to modifications (see below)  - Soils: fine sediments rated at fair/good; sediment supply has increased 8-fold over natural background production, due to logging and road building on steep, unstable slopes and the bridge causeway under Seabeck Hwy impedes tidal flushing

LOWER BIG BEEF CREEK PSNERP Watershed #21147 PHYSICAL ENVIRONMENT					
Water Flow Processes		Water Quality	Riparian Habitat		
Landscape (Watershed	Site (Shoreline Jurisdiction)	Kitsap County Health District	Vegetation, LWD, Soils, etc.		
			- LWD is lacking in quality and quantity because riparian forest is dominated by red alder with patches of conifers, illegal salvage, removal of log jams and channelization; led to loss of pool habitat		

## LOWER BIG BEEF CREEK PSNERP Watershed #21147

LOWER BIG BEEF CREEK PSNERP Watershed #21147 BIOLOGICAL RESOURCES					
Salmonids	Species	Noxious/Invasive Species	Other Designations		
Known Present	Known Present	Known Present	Non-regulatory		
- Chinook (hatchery stock returns) (1) - Coho - Chum (Summer and Fall) (1) - Steelhead (1) - Cutthroat	- Osprey (2)	- English Ivy - Watershed: English Ivy, Yellow Flag Iris	- Class "C" Refugia (due to UW Research Station and WDFW weir and Lake Symington dam, otherwise would be Class "A") - Waters requiring supplemental spawning and incubation protection for salmonid species		

#### LOWER BIG BEEF CREEK PSNERP Watershed #21147 LAND USE (BUILD ENVIRONMENT) **Publicly Owned Lands Critical Areas Land Use Watershed Land Cover** Modifications & Utilities **Comprehensive Plan PSNERP** (Watersheds) Regulated **Shoreline Jurisdiction Designations** Only Landscape (watershed): - University of Washington - Cat.1 CARA (entire) 21147 - Weir at RM 0.1 is a ( up to RM 2.0) complete fish passage - Public Facility Area: 8130 barrier and is used to -Rural Wooded - Moderate Geologic Stream Miles: 37 count migrating coho - Rural Protection - Washington Department Hazard (most) Drains to salmon. Adults are - Mineral Resource of Natural Resources passed over the weir to Drift Cell #: DC-23 - Rural Commercial continue upstream. - Frequently Flooded Area - Rural Residential Pasture: 4 - Washington Department Scrub/Shrub: 442 of Fisheries - Diking (SW bank), road - Class 1 and 2 Wildlife Site (shoreline jurisdiction): Grassland: 231 construction, filling and Habitat Conservation Area - Public Facility Wetland: 391 alteration of side channel - Rural Wooded Deciduous: 320 habitat associated with - Rural Protection - Stream (S)(F) Evergreen: 4969 operating of the Big Beef - Mineral Resource Research Station (some Mixed: 1098 removed/adjusted) Total Forested: 6387 Residential Vacant/Underutilized 79% - Kidhaven Rd. Parcels: 42% Total Impervious: 633 constructed down an 8% ephemeral stream channel that is prone to wasout and increasing sediment loads - Big Beef Causeway - Lake Symington Dam and Fish Ladder: likely prevents most juvenile migration both up and downstream under certain flow conditions: increased downstream temperatures

# LOWER BIG BEEF CREEK PSNERP Watershed #21147 RECOMMENDATIONS

- The Causeway and bridge should be replaced with a raised causeway or bridge at the earliest opportunity (May, 2003)
- Restore stream-riparian connectivity with the estuary
- Restore the lower floodplain and riparian corridor, as well as the historic delta in order to maximize the opportunity for full creek-tidal water exchange/circulation
- Water Flow Management :
  - Delivery: For new development, protect forest cover through clustering of structures, roads, utilities and limit clearing to approximately 35% of a site
  - Storage: Protect and maintain existing condition by preventing development in floodplains or depressional wetlands and limit sediment transport into depressional wetlands by maintaining adequate buffers
  - Groundwater Recharge: Locate higher-intensity development in areas with lower permeability. Otherwise, select land use activities that minimize the use of impervious surfaces. This includes agriculture and clustered low-density residential development.
  - Groundwater Discharge: Protect and maintain discharge areas by preventing development that will permanently alter natural discharge patterns (impervious structures and surfaces). Other uses such as agriculture should avoid use of ditches in discharge zones.



## 3.5.2.2 Lake Symington

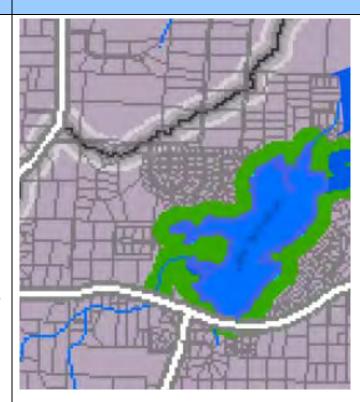
LAKE SYMINGTON PSNERP Watershed # 21147 PHYSICAL ENVIRONMENT					
Water Flow Processes		Water Quality	Riparian Habitat		
Landscape (Watershed	Site (Shoreline Jurisdiction)	Kitsap County Health District	Vegetation, LWD, Soils, etc.		
Delivery: Importance: Moderate-High Impairment: Moderate Synthesis: Protection 2-Restoration Surface Storage: Importance: High Impairment: High Synthesis: Restoration 1 Groundwater Recharge: Importance: Moderate-High Impairment: Moderate Synthesis: Protection 2-Restoration Groundwater Discharge: Importance: Moderate-High Impairment: Moderate-High Impairment: Moderate-High Synthesis: Protection 2X Water Flow Synthesis: Importance: Moderate-High Impairment: Moderate Synthesis: Protection 2-Restoration	- 60 acres - Mean depth 7' - Max depth 23' 422 acre feet volume - 2.74 shoreline miles	- 2009: meets e. Coli standards; no other health issues  - Classification: mesotrophic (Characterized by mostly clear water. However, abundant aquatic plant growth is a concern for residents of Lake Symington)  - 305(b): DO (1), FCB (2), Temp. (5), Fish Habitat (4c), Total Phosphorus (1)  - 303(d): Temperature	- Soils: Gravels, Till; lake bottom sandy/silty  - Overhanging vegetation present, but sparse (DOE lake monitoring report))  - Lake built in an area of historic meandering stream channel, riparian wetlands and beaver ponds used for salmonid rearing, current lake does not provide these features (LWD, meandering channel, wetlands and ponds absent) (Kuttel, 2003)  - Directly above lake and downstream of Holly Rd: "hotspot" for coho rearing, relatively natural with good instream LWD and rearing pools.  - Island near SW end of lake provides waterfowl habitat and		

#### LAKE SYMINGTON PSNERP Watershed # 21147 **BIOLOGICAL RESOURCES Noxious/Invasive Species Other Designations** Salmonids **Species Known Present Known Present Known Present** Non-regulatory - Coho (rearing in upstream - Watershed: English Ivy, Yellow - Osprey (2) - None segment) Flag Iris - Cutthroat - Warm-water exotic fish - Steelhead (1) - Aquatic Weeds: moderate/heavy (DOE)

#### LAKE SYMINGTON PSNERP Watershed # 21147 LAND USE (BUILD ENVIRONMENT) **Watershed Land Cover Publicly Owned Lands Critical Areas Modifications & Utilities** Land Use **Comprehensive Plan Shoreline Jurisdiction PSNERP** (Watersheds) Regulated **Designations** Only - Cat.1 CARA (entire) - Port of Bremerton Landscape (watershed): 21147 - None - Public Facility Area: 8130 - Rural Wooded - Moderate Geologic - KPUD: Frog Pond Water Stream Miles: 37 - Rural Protection Hazard (outlet) System Drains to - Mineral Resource Drift Cell #: DC-23 - Rural Commercial - Frequently Flooded Area - 1998: 50% of shoreline - Rural Residential Pasture: 4 developed (DOE) Scrub/Shrub: 442 - Class 1 and 2 Wildlife Site (shoreline jurisdiction): Grassland: 231 Habitat Conservation Area - Other than lawns, very - Rural Residential Wetland: 391 little human disturbance Deciduous: 320 along shoreline (DOE) - Lake Residential Evergreen: 4969 Vacant/Underutilized Mixed: 1098 - Multiple roads around Parcels: 17% Total Forested: 6387 lake, including Holly Rd, Coho Run, Big Beef 79% Crossing, and Redwing Total Impervious: 633 Trail 8% - multiple SFRs

## LAKE SYMINGTON PSNERP Watershed # 21147 RECOMMENDATIONS

- Long-term solution to temperatures and salmonid predation includes removal of the dam and lake or a significant modification of flow through the lake
- Manage for temperature, nutrients and fecal coliform as well as exotic fish and vegetation species in a manner that protects salmonid habitat conditions in the lake and downstream.
- Water Flow Management Category: Protection Restoration
  - Delivery: For new development, protect forest cover through clustering of structures, roads, utilities and limit clearing to approximately 35% of a site
  - Storage: Re-establish natural hydrology by plugging ditches that drain wetlands and restore natural outlet and native vegetation to slow water; re-establish overbank flooding by removing dikes/levees or raising incised channel. Also remove any floodplain fill
  - Groundwater Recharge: Locate higher-intensity development in areas with lower permeability. Otherwise, select land use activities that minimize the use of impervious surfaces. This includes agriculture and clustered low-density residential development.
  - Groundwater Discharge: Protect and maintain discharge areas by preventing development that will permanently alter natural discharge patterns (impervious structures and surfaces). Other uses such as agriculture should avoid use of ditches in discharge zones.



### 3.6 South Hood Canal

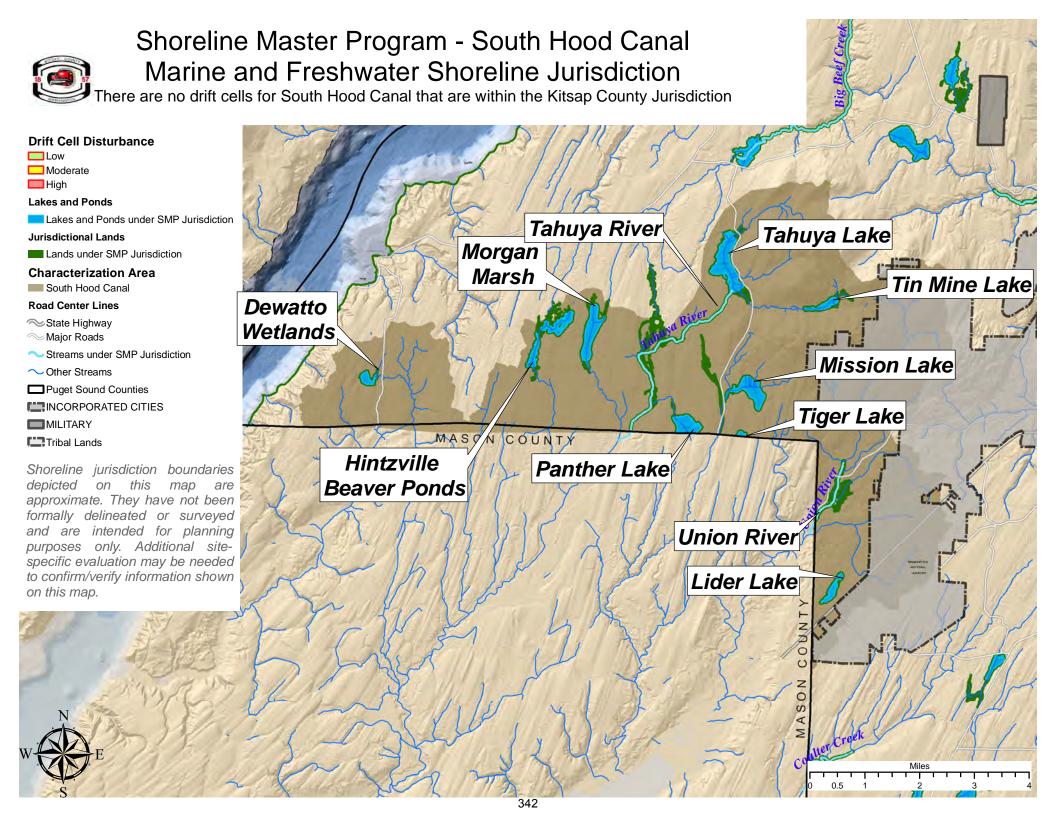
The South Hood Canal Characterization Area includes those watersheds that drain to Hood Canal, from the Union River Watershed (Bremerton Airport) to the Dewatto River Watershed, to the Mason County line (not including marine shoreline in Mason County). Within this Characterization Area are the communities of Tahuya, Mission Lake and Dewatto. There are no cities within this Characterization Area.

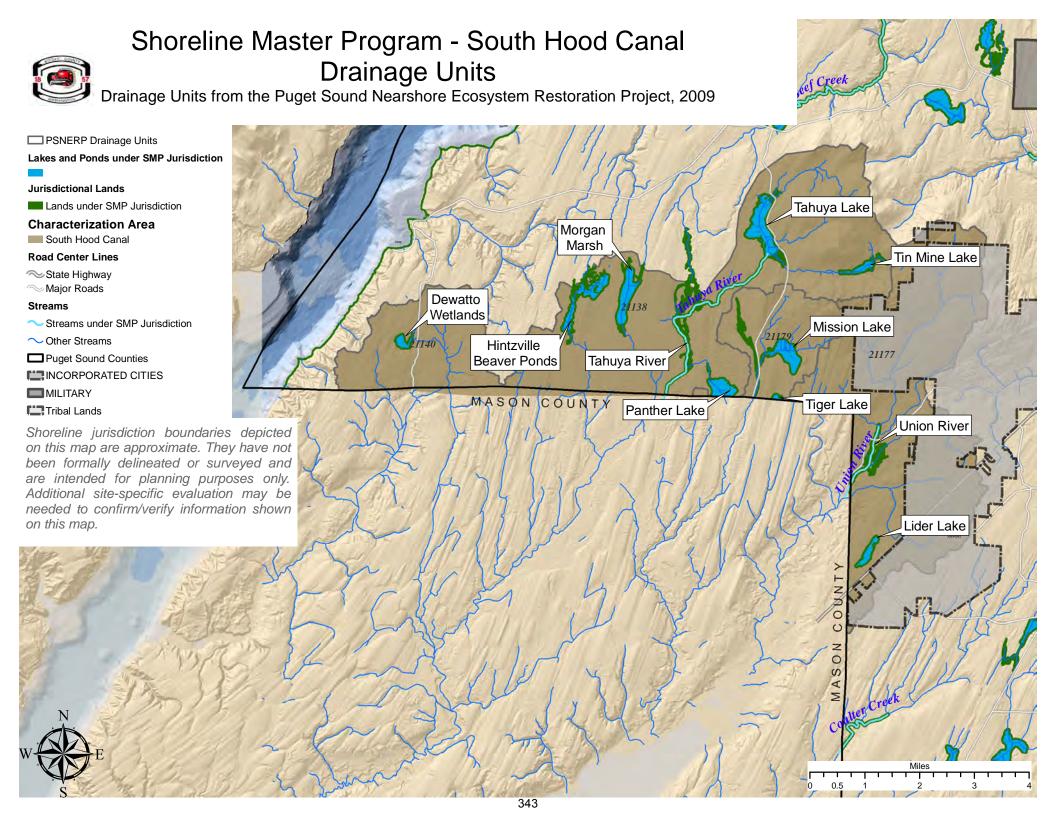
There are no marine Shoreline Jurisdictions within this Characterization Area. Watersheds that drain to Hood canal are split at the Kitsap-Mason County line.

For the freshwater jurisdictions, the South Hood Canal Characterization area has 11 Freshwater Shoreline Jurisdictions:

- Lider Lake
- Union River and floodplain
- Tiger Lake
- Mission Lake and River floodplain
- Panther Lake
- Tahuya River
- Tahuya Lake
- East Tahuya River
- Morgan Marsh
- Hintzville Beaver Ponds
- Dewatto Wetland

The map below shows the watershed drainage units in the South Hood Canal Characterization area. The map also depicts the minimum required shoreline jurisdiction in green.





### 3.6.1 Marine Shoreline

There are no marine Shoreline Jurisdictions within the South Hood Canal Characterization Area. Watersheds that drain to Hood canal are split at the Kitsap-Mason County line.

### 3.6.2 Freshwater Shoreline

### **3.6.2.1 Lider Lake**

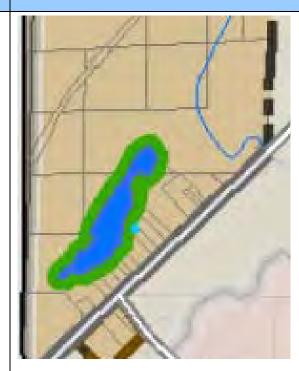
PHYSICAL ENVIRONMENT Water Flow Processes		Water Quality	Riparian Habitat
Landscape (Watershed	Site (Shoreline Jurisdiction)	Kitsap County Health District	Vegetation, LWD, Soils, etc.
Delivery: Importance: High Impairment: High Synthesis: Restoration	- None	- None	- Soils: Till  - Land use outside of/ adjacent to shoreline jurisdiction area is
Surface Storage: Importance: Moderate-High Impairment: Moderate-High Synthesis: Restoration 2X			dominated by industrial forestry, consisting of cutblocks and immature forest.
Groundwater Recharge: Importance: Moderate Impairment: High Synthesis: Restoration-Least Impact to Processes 1			- Aerial review shows the riparian buffer to be approx. 50-75 feet wide of mature forest.
Groundwater Discharge: Importance: Moderate Impairment: Moderate Synthesis: Protection 3-Restoration			
Water Flow Synthesis:			
Importance: Moderate-High Impairment: Moderate-High Synthesis: Restoration 2X			

LIDER LAKE PSNERP WATERSHED 21177 BIOLOGICAL RESOURCES					
Salmonids Species Noxious/Invasive Species Other Designations					
Known Present	Known Present Known Present Non-regulatory				
- Unknown	- Unknown	- Watershed: Knotweed, Giant Hogweed	- Category B Refugia		

LIDER LAKE PSNERP WATERSHED 21177  LAND USE (BUILD ENVIRONMENT)					
Land Use	Watershed Land Cover	Publicly Owned Lands	Critical Areas	Modifications & Utilities	
Comprehensive Plan Designations	PSNERP (Watersheds)		Regulated	Shoreline Jurisdiction Only	
Landscape (watershed): - Forest Resource Lands - Rural Residential - Rural Wooded - Mineral Resource - Public Facility - Rural Protection  Site (shoreline jurisdiction): - Rural Residential - Rural Protection  Residential Vacant/Underutilized Parcels: 47%	21177 Area: 8707 Stream Miles: 45 Drains to Drift Cell #:Union R. Pasture: 3 Scrub/Shrub: 808 Grassland: 334 Wetland: 330 Deciduous: 362 Evergreen: 5070 Mixed: 603 Total Forested: 6035 69.30%	- None	- Cat. 2 CARA - Wetlands	<ul> <li>Aerial review shows approx. 3 docks at southern wetted-shore of wetland.</li> <li>Port of Bremerton</li> <li>SR 16 is located adjacent but outside of jurisdiction; jurisdiction is at closest point 0.25 miles from highway</li> <li>State cleanup site located &lt; 0.2 miles from jurisdiction</li> <li>Roads that intersect jurisdiction:</li> </ul>	
	Total Impervious: 1032 11.80%			NE Log Yard Rd Private wells	

# IDER LAKE PSNERP WATERSHED 21177 RECOMMENDATIONS

- Evaluate fish passage status of culvert at Twin Spits Rd. crossing, and extent of suitable habitat upstream
- Evaluate freshwater habitat conditions throughout the watershed
- Correct problems as warranted
- Water Flow Management :
  - Delivery: Re-establish natural cover or use other green infrastructure measures
  - Storage: Re-establish natural hydrology by plugging ditches that drain wetlands and restore natural outlet and native vegetation to slow water; re-establish overbank flooding by removing dikes/levees or raising incised channels. Also, remove any floodplain fill.
  - Groundwater Recharge: Avoid/minimize impacts to recharge areas through clustering and provide native cover on balance of site to facilitate infiltration. Existing urban development can be retrofitted using green infrastructure measures such as permeable pavement or rain gardens
  - Groundwater Discharge: Protect and maintain discharge areas by preventing development that will permanently alter natural discharge patterns (impervious structures and surfaces). Other uses such as agriculture should avoid use of ditches in discharge zones.



### 3.6.2.2 Union River

UNION RIVER PSNERP # 21177 PHYSICAL ENVIRONMENT			
Water Flow Processes		Water Quality	Riparian Habitat
Landscape (Watershed)	Site (Shoreline Jurisdiction)	Kitsap County Health District	Vegetation, LWD, Soils, etc.
Delivery: Importance: High /High Impairment: Moderate-High / Moderate Synthesis: Restoration 1/ Protection 1- Restoration Surface Storage: Importance: High/ Moderate Impairment: Moderate-High/ Moderate Synthesis: Restoration 1/ Protection 3- Restoration Groundwater Recharge: Importance: High/ High Impairment: High/ Low Synthesis: Restoration/ Protection 1 Groundwater Discharge: Importance: High / High Impairment: Moderate / Moderate Synthesis: Protection 1-Restoration / Protection 1-Restoration Water Flow Synthesis: Importance: High / High Impairment: Moderate-High/ Moderate Synthesis: Restoration 1/ Protection 1- Restoration	- 1998 Flow data showed outflow from Union River Reservoir exceeded inflow during summer chum spawning, which may impact available spawning habitat and access (Kuttel, 2003).	- 2009: Statistical stationary trends for long term and short term (3 years) trends for fecal coliform bacteria  - Water quality over the last year has been moderate, with a few periods of elevated bacterial levels.  - 305(b): Lower-FCB(4a), DO(2), pH(2) Above Belfair Valley Rd- DO(5), pH(1), FCB(1) - 303(d): DO	<ul> <li>Soils: lacustrine</li> <li>Floodplain connectivity rated fair for upper mainstem. Numerous headwater wetland complexes that provide rearing habitat in the upper watershed (May and Peterson, 2003).</li> <li>Riparian buffers consist of a mix of mature and immature coniferous and deciduous trees. Buffers are moderately wide with some development encroachment on the upper Union River. May and Peterson (2003) rated the riparian condition as fair.</li> <li>May and Peterson (2003) rated LWD abundance as moderate on the Union River.</li> <li>Throughout the Union River watershed, stream clean-outs and riparian logging have led to low key LWD piece abundance (Kuttel, 2003).</li> <li>Some deep pools with cover present; however pool frequency rated as poor (May and Peterson,</li> </ul>

Water Flow Processes		Water Quality	Riparian Habitat
Landscape (Watershed)	Site (Shoreline Jurisdiction)	Kitsap County Health District	Vegetation, LWD, Soils, etc.
			2003).
			- Fine sediments were rated as good on the mainstem. Streambank stability was rated a optimal upstream of river mile 5. (May and Peterson, 2003).
			- Land use outside of/adjacent to shoreline jurisdiction area is dominated by industrial forestry, water storage/diversion and rura residential development (Kuttel, 2003).

UNION RIVER PSNERP # 21177 BIOLOGICAL RESOURCES					
Salmonids	Species	Noxious/Invasive Species	Other Designations		
Known Present	Known Present	Known Present	Non-regulatory		
- Chinook (1) - Coho - Steelhead (1) - Cutthroat	- Unknown	- Knotweed - Watershed: Knotweed, Giant Hogweed	- Category B Refugia		

#### **UNION RIVER PSNERP # 21177** LAND USE (BUILD ENVIRONMENT) **Publicly Owned Lands Critical Areas Modifications & Utilities** Land Use **Watershed Land Cover Comprehensive Plan PSNERP** (Watersheds) Regulated **Shoreline Jurisdiction Designations** Only Landscape (watershed): 21177 - None - Cat. 2 CARA - Port of Bremerton - Forest Resource Lands Area: 8707 - Rural Residential - Frequently Flooded Area Stream Miles: 45 - The Bremerton Water - Rural Wooded Utility maintains the Union Drains to Drift Cell #: - Mineral Resource River Reservoir, outside of Union R. - Wetlands - Public Facility the shoreline jurisdiction. Pasture: 3 - Rural Protection Scrub/Shrub: 808 - Streams (F-type) - Private wells Grassland: 334 Site (shoreline jurisdiction): Wetland: 330 - Rural Protection - Class 1 Wildlife Habitat - Roads that intersect min. Deciduous: 362 Conservation Area jurisdiction: Mixed: 603 W Belfair Valley Rd. Residential Vacant/Underutilized Evergreen: 5070 - Roads that intersect Parcels: 22% optional jurisdiction: Total Forested: 6035 Wilkinson Rd W; Minard 69.30% Rd W; Broussard Ln W Total Impervious: 1032 11.80% - Encroaching homes and farms in floodplain by diking and agricultural activities

# UNION RIVER PSNERP # 21177 RECOMMENDATIONS

- Leave LWD in streams.
- Maintain mature riparian forest buffers, preferably composed of coniferous trees that provide large and long-lived large woody debris.
- Improve LWE abundance through proper riparian zone management (to improve stream structure, percent pools, pool frequency).
- Encourage beaver population growth (to improve stream structure, percent pools).
- Replant degraded areas to re-establish riparian forest buffers
- Water Flow Management:
  - Delivery: Re-establish natural cover or use other green infrastructure measures
  - Storage: Re-establish natural hydrology by plugging ditches that drain wetlands and restore natural outlet and native vegetation to slow water; re-establish overbank flooding by removing dikes/levees or raising incised channels. Also, remove any floodplain fill.
  - Groundwater Recharge: Avoid/minimize impacts to recharge areas through clustering and provide native cover on balance of site to facilitate infiltration. Existing urban development can be retrofitted using green infrastructure measures such as permeable pavement or rain gardens
  - Groundwater Discharge: Protect and maintain discharge areas by preventing development that will permanently alter natural discharge patterns (impervious structures and surfaces). Other uses such as agriculture should avoid use of ditches in discharge zones.



### **3.6.2.3 Tiger Lake**

TIGER LAKE PSNERP WATERSHED # 21179 PHYSICAL ENVIRONMENT					
Water Flow Processes		Water Quality	Riparian Habitat		
Landscape (Watershed)	Site (Shoreline Jurisdiction)	Kitsap County Health District	Vegetation, LWD, Soils, etc.		
Delivery: Importance: High Impairment: Moderate Synthesis: Protection 1-Restoration Surface Storage: Importance: High Impairment: Moderate Synthesis: Protection 1-Restoration Groundwater Recharge: Importance: High Impairment: Moderate Synthesis: Protection 1 Groundwater Discharge: Importance: High Impairment: Moderate Synthesis: Protection 1-Restoration Water Flow Synthesis: Importance: High Impairment: Moderate Synthesis: Protection 1-Restoration Water Flow Synthesis: Importance: High Impairment: Moderate Synthesis: Protection 1-Restoration	- 110 acres (only 6.3 in Kitsap) - 40-feet maximum depth - 2.5 miles shoreline length	- 2009: Water quality met the E.Coli standard - Classified as 'oligo-mesotrophic' (characterized by clear water, with limited plant and animal production)	- Soils: Till  - Lake shoreline does not have many aquatic plants. Lake bottom is gravel with low growing plants (WDOE Lake Monitoring Program, 1997).  - Shoreline erosion reported as primary problem (1997). High levels of runoff from shoreline development and clearcutting (WDOE Lake Monitoring Program, 1997).		

TIGER LAKE PSNERP WATERSHED # 21179 BIOLOGICAL RESOURCES					
Salmonids	Salmonids Species Noxious/Invasive Species Other Designations				
Known Present	Known Present Known Present Known Present Non-regulatory				
- Unknown - Bald Eagle (1) - Unknown - Category B Refugia					

Land Use	Watershed Land Cover	Publicly Owned Lands	Critical Areas	Modifications & Utilities
Comprehensive Plan Designations	PSNERP (Watersheds)		Regulated	Shoreline Jurisdiction Only
Landscape (watershed): - Rural Residential - Rural Wooded  Site (shoreline jurisdiction): - Rural Residential  Residential Vacant/Underutilized Parcels: 23%	21179 Area: 2036 Stream Miles: 12 Drains to Drift Cell #: Big Mission R. Pasture: 0 Scrub/Shrub: 347 Grassland: 150 Wetland: 39 Deciduous: 49 Evergreen: 1119 Mixed: 230 Total Forested: 1398 68.70% Total Impervious: 23 1.10%	- WDFW Public Access (gravel boat launch for motorized boats)	- Moderate geologic hazard (west shore)  - Frequently Flooded Area  - Class 1 Wildlife Habitat Conservation Area	-Residential development surrounding lake shore.  - Aerial review shows approx. 6 docks in shoreline jurisdiction area - Numerous water intake lines (WDOE Lake Monitoring Program, 1997).  - Public fishing access at north end of lake - Port of Bremerton - Boat Launch (gravel) - Roads that intersect jurisdiction: Unnamed road off of NE

# TIGER LAKE PSNERP WATERSHED # 21179 RECOMMENDATIONS

- Water Flow Management :
  - Delivery: For new development, protect forest cover through clustering of structures, roads, utilities and limit clearing to approximately 35% of a site
  - Storage: Protect and maintain existing condition by preventing development in floodplains or depressional wetlands and limit sediment transport into depressional wetlands by maintaining adequate buffers
  - Groundwater Recharge: Locate higher-intensity development in areas with lower permeability. Otherwise, select land use activities that minimize the use of impervious surfaces. This includes agriculture and clustered low-density residential development.
  - Groundwater Discharge: Protect and maintain discharge areas by preventing development that will permanently alter natural discharge patterns (impervious structures and surfaces). Other uses such as agriculture should avoid use of ditches in discharge zones.



# 3.6.2.4 Mission Lake and Associated Wetland

MISSION LAKE and ASSOCIATED WETLAND PSNERP WATERSHED #21179 PHYSICAL ENVIRONMENT					
Water Flow Processes		Water Quality	Riparian Habitat		
Landscape (Watershed)	Site (Shoreline Jurisdiction)	Kitsap County Health District	Vegetation, LWD, Soils, etc.		
Delivery: Importance: High/ High Impairment: Moderate/ Low Synthesis: Protection 1-Restoration / Protection 1  Surface Storage: Importance: High/ High Impairment: Low/ Low Synthesis: Protection 1/ Protection 1  Groundwater Recharge: Importance: High/ Moderate-High Impairment: Low/ Low Synthesis: Protection 1/ Protection 2  Groundwater Discharge: Importance: Moderate/ Moderate-High Impairment: Low/ Low Synthesis: Protection 3/ Protection 2  Water Flow Synthesis: Importance: High/ High Impairment: Low/ Low Synthesis: Protection 1/ Protection 1	- WA Department of Fisheries monitored summer flows in upper mainstem (1980). Low flow of 1.1 cfs estimated. Upstream of RM 7.4 stream goes dry during low flow periods (Kuttel, 2003).  - 2004 Wet Season flow: min: 27.03 cfs, max: 33.41 cfs, 29 cfs (geometric mean value) -Dry season flow: min: 4.0, max: 6.30, 5.03 cfs (GMV) (Michaud and Britton, 2005) (monitoring completed outside of shoreline jurisdiction)  Lake - 88 acres - 25-feet maximum depth - 1.9 miles shoreline length	- 2009: Water quality met the E.Coli standard  - Classified as 'mesotrophic' (characterized by mostly clear water, with moderate plant and animal production)  - 305(b): Invasive Exotic Species(4c), Total Phosphorus (1)  - 2004 monitoring study results showed: Temperature was above standard on one occasion. Nutrient and total suspended solid concentrations were low to moderate which in combination with the low runoff resulted in low pollutant yields (Michaud and Britton, 2005).	<ul> <li>The shoreline jurisdiction area is surrounded by industrial forests managed by DNR and other land owners (Kuttel, 2003).</li> <li>Soils: Till</li> <li>These glacial sediments are highly erodible.</li> <li>Floodplain connectivity rated fair for upper stream reaches</li> <li>The riparian condition was rated fair for the upper mainstem of Big Mission Creek. The riparian buffer is moderately wide and composed of a mix of mature and immature coniferous and deciduous trees (May and Peterson, 2003).</li> <li>Lake shoreline has moderate to high aquatic plant growth (WDOE Lake Monitoring Program, 1995)</li> <li>LWD abundance rated as moderate. In the 1960s, WA Department of Fisheries removed</li> </ul>		

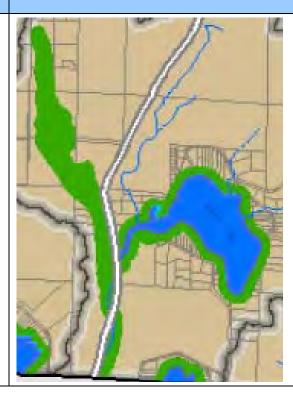
PHYSICAL ENVIRONMENT Water Flow Processes		Water Quality	Riparian Habitat
Landscape (Watershed)	Site (Shoreline Jurisdiction)	Kitsap County Health District	Vegetation, LWD, Soils, etc.
			log jams. Channel cleanouts are a continued problem associated with development along the creek (May and Peterson, 2003).
			- Fine sediments rated optimal throughout mainstem. Pool frequency rated poor; pool quality good with some deep pools with cover. Bank stability rated as optimal in headwaters (May and Peterson, 2003).

MISSION LAKE and ASSOCIATED WETLAND PSNERP WATERSHED #21179 BIOLOGICAL RESOURCES				
Salmonids Species Noxious/Invasive Species Other Designations				
Known Present	Known Present	Known Present	Non-regulatory	
- Coho	- Unknown	- Purple loosestrife (WDOE Lake Monitoring Program, 1995)	- Area of Ecological Significance - Category C Refugia	

#### MISSION LAKE and ASSOCIATED WETLAND PSNERP WATERSHED #21179 LAND USE (BUILD ENVIRONMENT) **Publicly Owned Lands** Land Use **Watershed Land Cover** Critical Areas Modifications & Utilities **Comprehensive Plan PSNERP** (Watersheds) Regulated **Shoreline Jurisdiction Designations** Only - Moderate Geologic Landscape (watershed): 21179 - WDFW Public Access - Partial fish barrier located (gravel boat launch for Hazard downstream of lake outlet Area: 2036 motorized boats) (Kuttel, 2003) - Rural Residential Stream Miles: 12 - Residential development - Rural Wooded - Cat. 2 CARA Drains to Drift Cell #: Big surrounds lake shore Mission R. - Aerial review shows Site (shoreline jurisdiction): Pasture: 0 - Frequently Flooded Area numerous docks along (narrow buffer on west - Rural Residential Scrub/Shrub: 347 shoreline (approx. 37 - Rural Wooded shore) Grassland: 150 docks). - Port of Bremerton Wetland: 39 Residential - Wetlands - Public fishing access on Deciduous: 49 Vacant/Underutilized east shore Evergreen: 1119 Parcels: 24% - Streams (Type-F) - Boat Launch (gravel) Mixed: 230 - Roads that intersect Total Forested: 1398 - Lake (Type-F) iurisdiction: 68.70% N. Mission Rd. W; Gold Total Impervious: 23 Creek Rd. W: Camp Sundown Rd. NW 1.10% - Bank armoring is associated with development along stream - Water Flow Management Category: Protection bank (Kuttel, 2003). - Private wells

# MISSION LAKE and ASSOCIATED WETLAND PSNERP WATERSHED #21179 RECOMMENDATIONS

- Improve LWD abundance through proper riparian zone management. Leave LWD in streams. (In order to maintain stream structure/pool frequency)
- Maintain riparian forest buffers along streams to improve streambank stability.
- Water Flow Process Management:
  - Delivery: For new development, protect forest cover through clustering of structures, roads, utilities and limit clearing to approximately 35% of a site
  - Storage: Protect and maintain existing condition by preventing development in floodplains or depressional wetlands and limit sediment transport into depressional wetlands by maintaining adequate buffers
  - Groundwater Recharge: Locate higher-intensity development in areas with lower permeability. Otherwise, select land use activities that minimize the use of impervious surfaces. This includes agriculture and clustered low-density residential development.
  - Groundwater Discharge: Protect and maintain discharge areas by preventing development that will permanently alter natural discharge patterns (impervious structures and surfaces). Other uses such as agriculture should avoid use of ditches in discharge zones.



# 3.6.2.5 Panther Lake

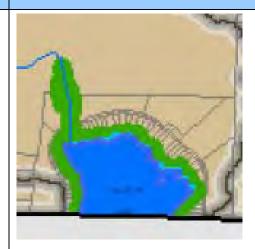
PANTHER LAKE PSNERP WATERSHED # 21138 PHYSICAL ENVIRONMENT						
Water Flow Processes		Water Quality	Riparian Habitat			
Landscape (Watershed)	Site (Shoreline Jurisdiction)	Kitsap County Health District	Vegetation, LWD, Soils, etc.			
Delivery: Importance: High Impairment: Moderate Synthesis: Protection 1-Restoration Surface Storage: Importance: High Impairment: Moderate Synthesis: Protection 1-Restoration Groundwater Recharge: Importance: High Impairment: Moderate Synthesis: Protection 1 Groundwater Discharge: Importance: High Impairment: Moderate Synthesis: Protection 1-Restoration Water Flow Synthesis: Importance: High Impairment: Moderate Synthesis: Protection 1-Restoration Water Flow Synthesis: Importance: High Impairment: Moderate Synthesis: Protection 1-Restoration	- 48 acres - 36-feet maximum depth - 1.3 miles shoreline length	- 2009: Met the E.Coli standard  - Classified as 'oligo-mesotrophic' (clear water with limited plant and animal growth)  - 305(b): Total Phosphorus (1)	- DOE Lake Monitoring Program recorded that the lake has approx. 50% riparian vegetation (1996)  - Logging has been the dominant land use in the watershed, currently and historically (Kuttel, 2003). State forest and private lands are managed for timber production. Aerial review shows that extensive logged areas exist outside of/adjacent to the shoreline jurisdiction.  - Soils: Till			

### PANTHER LAKE PSNERP WATERSHED # 21138 BIOLOGICAL RESOURCES Salmonids **Species Noxious/Invasive Species Other Designations Known Present Known Present Known Present** Non-regulatory - Area of Ecological Significance - Unknown - Wood Duck - Unknown (west shore) - Osprey (2) - Category A Refugia - Mountain Quail - Great Blue Heron (2) - Bald Eagle (1) - Mink

#### PANTHER LAKE PSNERP WATERSHED # 21138 LAND USE (BUILD ENVIRONMENT) **Watershed Land Cover Publicly Owned Lands Critical Areas Modifications & Utilities** Land Use **Comprehensive Plan PSNERP** (Watersheds) Regulated **Shoreline Jurisdiction Designations** Only - Moderate Geologic Landscape (watershed): - Residential 21138 - None Hazard (west shore) development exists along - Rural Wooded Area: 9221 the shoreline. - Rural Residential Stream Miles: 43 - Rural Protection - Frequently Flooded Area Drains to Drift Cell #: N/A - Forest Resource Lands (west shore) - Aerial review shows Pasture: 0 - Mineral Resource private docks along Scrub/Shrub: 1372 shoreline (approximately - Wetlands Grassland: 654 36 docks). Site (shoreline jurisdiction): Wetland: 360 - Rural Residential - Lake (Type-F) - Port of Bremerton - Rural Wooded Deciduous: 79 Evergreen: 5866 - Class 1 and 2 Wildlife - Public fishing access at Residential Mixed: 560 Habitat Conservation Vacant/Underutilized south end Total Forested: 6504 Areas Parcels: 18% 70.50% - Roads that intersect Total Impervious: 105 jurisdiction: 1.10% Panther Lake Rd. W - Private wells

# PANTHER LAKE PSNERP WATERSHED # 21138 RECOMMENDATIONS

- Water Flow Management :
  - Delivery: For new development, protect forest cover through clustering of structures, roads, utilities and limit clearing to approximately 35% of a site
  - Storage: Protect and maintain existing condition by preventing development in floodplains or depressional wetlands and limit sediment transport into depressional wetlands by maintaining adequate buffers
  - Groundwater Recharge: Locate higher-intensity development in areas with lower permeability. Otherwise, select land use activities that minimize the use of impervious surfaces. This includes agriculture and clustered low-density residential development.
  - Groundwater Discharge: Protect and maintain discharge areas by preventing development that will permanently alter natural discharge patterns (impervious structures and surfaces). Other uses such as agriculture should avoid use of ditches in discharge zones.



# 3.6.2.6 Tahuya River and Optional Floodplain

TAHUYA RIVER and OPTIONALFLOODPLAIN PSNERP WATERSHED # 21138 (+21147) PHYSICAL ENVIRONMENT					
Water Flow Processes		Water Quality	Riparian Habitat		
Landscape (Watershed	Site (Shoreline Jurisdiction)	Kitsap County Health District	Vegetation, LWD, Soils, etc.		
Delivery: Importance: High/ High/ High Impairment: Moderate/ Moderate/ Moderate Synthesis: P1R/ P1R/ P1R (Protection 1- Restoration) Surface Storage: Importance: High / High/ High Impairment: Moderate/ Moderate/ Moderate Synthesis: P1R/ P1R/ P1R (Protection 1- Restoration) Groundwater Recharge: Importance: High/ High/ High Impairment: Moderate/ Moderate/ Low Synthesis: Protection 1-Restoration/ Protection 1-Restoration / Protecion1 Groundwater Discharge: Importance: High/ High/ High Impairment: Moderate/ Moderate/ Low Synthesis: Protection 1-Restoration/ Protection 1-Restoration/ Protection1 Water Flow Synthesis: Importance: High/ High/ High Impairment: Moderate/ Moderate/ Moderate Synthesis:P1R/ P1R/ P1R (Protection 1- Restoration)	- Wide range in monitored flows indicate that drainage is driven by surface runoff (Michaud and Britton, 2005).  - 2004 Wet Season flow: min: 94.93 cfs, max: 99.14 cfs, 97.04 cfs (geometric mean value); Dry season flow: min: 3.90 cfs, max: 4.81 cfs, 4.33 cfs (GMV) (Michaud and Britton, 2005) (monitoring completed outside of shoreline jurisdiction)  - No recent flow records over multiple years. Many of the smaller tributaries dry up in early summer and in dry winter spells (Kuttel, 2003).	- 2009: Statistical stationary trends for long term and short term (3 years) trends for fecal coliform bacteria  - 305(b): County line- DO(5), Bio assessment(2), FCB(2), pH(1) Upstream- DO(1), pH(2), Temp.(1) Lake Inlet- DO(1), FC(1), pH(1), Temp.(1) - 303(d): DO  - There have been periods of low dissolved oxygen in this stream, which may be due to low summer flow conditions and the river's headwaters in Lake Tahuya, naturally lowering dissolved oxygen due to low water circulation and increased temperatures.  - The Skokomish Tribe recorded water temperatures downstream of Lake Tahuya in 1996 (summer). 'High' temperatures recorded; for ex., Temperatures exceeded 16.3 °C on 43 of 50 days. (Kuttel,	- Riparian habitat ratings indicate that riparian buffers are wide, intact and composed of a mix of mature and immature coniferous and deciduous trees. The riparian condition was rated fair by the 2003 Kitsap Salmonid Refugia Report.  - Stream modifications by the Washington Department of Fisheries occurred in the Tahuya River watershed in the 1960s. Consequently, numerous logjams and beaver dams were removed from the Tahuya mainstem. LWD abundance rated as moderate.  - Pool quality on the Tahuya River mainstem rated as good; pools with cover present. Pool quality on tributaries rated as optimal; deep pools with cover are abundant (May and Peterson, 2003).  > Fine sediment rated optimal throughout entire watershed (May and Peterson, 2003).		

Water Flow Processes		Water Quality	Riparian Habitat
Landscape (Watershed	Site (Shoreline Jurisdiction)	Kitsap County Health District	Vegetation, LWD, Soils, etc.
		2003)  - Temperatures in exceedance of water quality standards on 2 or 4 dry season samplings.  - Nutrient levels were recorded as consistently low.  - Total suspended solids within moderate range (Michaud and Britton, 2005).	numerous headwater wetland complexes, providing extensive rearing habitat.  - Logging has been the dominan land use in the watershed, currently and historically (Kuttel, 2003). State forest and private lands are managed for timber production. Aerial review shows that extensive logged areas exis outside of/adjacent to the shoreline jurisdiction.  - Soils:Till/peat  - The glacial till is moderately erodible (Kuttel, 2003).

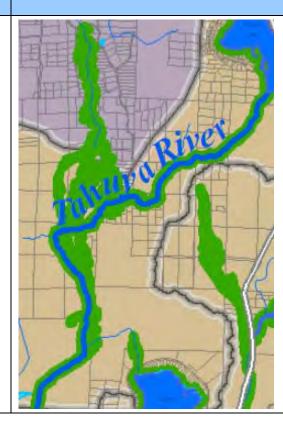
TAHUYA RIVER AND FLOODPLAIN PSNERP WATERSHED # 21138 (+21147) BIOLOGICAL RESOURCES					
Salmonids	Species	Noxious/Invasive Species	Other Designations		
Known Present	Known Present	Known Present	Non-regulatory		
- Coho - Steelhead (1) - Cutthroat	<ul><li>Wood Duck</li><li>Osprey (2)</li><li>Great Blue Heron (2)</li><li>Mountain Quail</li><li>Bald Eagle (1)</li></ul>	- Unknown	- Area of Ecological Significance - Category A/ Category C Refugia		

#### TAHUYA RIVER AND FLOODPLAIN PSNERP WATERSHED # 21138 (+21147) LAND USE (BUILD ENVIRONMENT) **Publicly Owned Lands Critical Areas** Land Use **Watershed Land Cover** Modifications & Utilities **Comprehensive Plan PSNERP** (Watersheds) Regulated **Shoreline Jurisdiction Designations** Only Landscape (watershed): 21138 (21147)- DNR Green Mountain - Moderate Geologic - Stream modifications Hazard (partial: near State Forest (partial: including the removal of - Rural Wooded Area: 9221 8130 northern reach of river Tahuya Lake outlet) numerous logiams and - Rural Residential Stream Miles: 43 37 near Tahuya Lake beaver dams occurred in - Rural Protection Drains to outlet) the Tahuva River -Forest Resource Lands - Cat. 2, 1 CARA watershed in the 1960s. Drift Cell #: N/A 23 - Mineral Resource Pasture: 0 4 - Frequently Flooded Area Scrub/Shrub: 1372 442 - Wetlands adjacent to Site (shoreline jurisdiction): entire northern tributary of the Grassland: 654 231 - Rural Wooded mainstem Tahuya (also - Rural Protection 390 Wetland: 360 connected to headwaters - Wetlands - Mineral Resource Deciduous: 79 320 of Big Beef Creek) have - Rural Residential been modified due to Evergreen: 5866 4970 - Streams (Type-F) residental development. Mixed: 560 1098 Potential modifications Residential Total Forested: 6504 6386 Vacant/Underutilized include wetland drainage, - Class 1 and 2 Wildlife 70.5% 78.6% Parcels: 30% channelization and Habitat Conservation vegetation clearing. Total Impervious: 105 633 Areas 1.1% 7.8% - Port of Bremerton - KPUD Hidden Homestead water service area; private wells

# TAHUYA RIVER AND FLOODPLAIN PSNERP WATERSHED # 21138 (+21147)

### RECOMMENDATIONS

- In order to mitigate for high stream temperatures: protect riparian forest buffers and restore where necessary: and do not construct shallow manmade lakes (Kuttel, 2003).
- Water Flow Management :
  - Delivery: For new development, protect forest cover through clustering of structures, roads, utilities and limit clearing to approximately 35% of a site
  - Storage: Protect and maintain existing condition by preventing development in floodplains or depressional wetlands and limit sediment transport into depressional wetlands by maintaining adequate buffers
  - Groundwater Recharge: Locate higher-intensity development in areas with lower permeability. Otherwise, select land use activities that minimize the use of impervious surfaces. This includes agriculture and clustered low-density residential development.
  - Groundwater Discharge: Protect and maintain discharge areas by preventing development that will permanently alter natural discharge patterns (impervious structures and surfaces). Other uses such as agriculture should avoid use of ditches in discharge zones.



# 3.6.2.7 Lake Tahuya

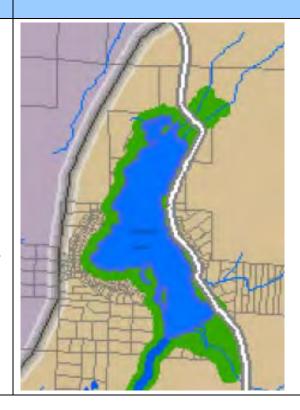
LAKE TAHUYA PSNERP WAT PHYSICAL ENVIRONMENT	TERSHED 21138		
Water Flow Processes		Water Quality	Riparian Habitat
Landscape (Watershed	Site (Shoreline Jurisdiction)	Kitsap County Health District	Vegetation, LWD, Soils, etc.
Delivery: Importance: High/ Moderate-High Impairment: Low/ Moderate Synthesis: Protection1/ Protection 2-Restoration	- 150 acre lake	- 2009: Met the E.Coli standard  - Classified as 'meso-eutrophic' (algae growth, moderate plant and animal growth)	- Soils: Till - Logging has been the dominant land use in the watershed, currently and historically (Kuttel, 2003). State forest and private
Surface Storage: Importance: Moderate-High/ High Impairment: Low/ Moderate-High Synthesis: Protection 2/ Restoration 1		- 305(b): Total Phosphorus (1), Invasive Exotic Species (4c)	lands are managed for timber production. Aerial review shows that extensive logged areas exist outside of the shoreline jurisdiction.
Groundwater Recharge: Importance: Moderate-High/ Moderate-High Impairment: Low/ Moderate Synthesis: Protection 2/ Protection 2-Restoration			
Groundwater Discharge: Importance: Moderate-High/ Moderate-High Impairment: Low/Moderate-High Synthesis: Protection 2/ Restoration 2X			
Water Flow Synthesis: Importance: Moderate-High/ Moderate-High Impairment: Low/ Moderate Synthesis: Protection 2/ Protection 2-Restoration			

#### LAKE TAHUYA PSNERP WATERSHED 21138 **BIOLOGICAL RESOURCES** Salmonids **Species Noxious/Invasive Species Other Designations Known Present Known Present Known Present** Non-regulatory - Area of Ecological Significance (north shore and southern - Coho - Wood Duck - None/ Unknown - Steelhead (1) - Osprey (1) adjoining wetland) - Mountain Quail - Category A Refugia - Mountain Quail - Bald Eagle (1) - Mink

LAKE TAHUYA PSNER LAND USE (BUILD ENVIRO				
Land Use	Watershed Land Cover	Publicly Owned Lands	Critical Areas	Modifications & Utilities
Comprehensive Plan Designations	PSNERP (Watersheds)		Regulated	Shoreline Jurisdiction Only
Landscape (watershed): - Rural Wooded - Rural Residential - Rural Protection -Forest Resource Lands -Mineral Resource  Site (shoreline jurisdiction): - Mineral Resource - Rural Residential - Rural Wooded  Residential Vacant/Underutilized Parcels: 26%	Area: 9221 Stream Miles: 43 Drains to Drift Cell #: N/A Pasture: 0 Pasture: 0 Grassland: 654 Grassland: 654 Deciduous: 79 Evergreen: 5866 Mixed: 560 Total Forested: 6504 70.50% Total Impervious: 105 1.10%	- None	<ul> <li>- Moderate Geologic Hazard (west shore)</li> <li>- Cat. 1, 2 CARA</li> <li>- Frequently Flooded Area (north, east and partial west shores)</li> <li>- Wetlands</li> <li>- Streams (Type-F)</li> <li>- Lake (Type-F)</li> <li>- Class 1 and 2 Wildlife Habitat Conservation Areas</li> </ul>	- More concentrated residential development on west shore of Tahuya Lake, compared with east shore.  - Aerial review shows numerous private docks along west and east shores (approximately 70 docks)  - Community Park swimming beach on the est. shore  - Port of Bremerton  - Tahuya Lake Community Club water service area  - The lake was previously a wetland modified by an outlet control structure in order to support shoreline development.  - Roads that intersect jurisdiction: Gold Creek Rd. NW; Kingsway NW; Rhododendron Way NW; Tahuyeh Pl. NW; Island Dr. NW; W. Camp Sundown Rd.

# LAKE TAHUYA PSNERP WATERSHED 21138 RECOMMENDATIONS

- Correcting limited use of upstream spawning and rearing habitat due to altered hydrologic regime from outlet control structure (May and Peterson, 2003).
- Water Flow Management :
  - Delivery: For new development, protect forest cover through clustering of structures, roads, utilities and limit clearing to approximately 35% of a site
  - Storage: Protect and maintain existing condition by preventing development in floodplains or depressional wetlands and limit sediment transport into depressional wetlands by maintaining adequate buffers
  - Groundwater Recharge: Locate higher-intensity development in areas with lower permeability. Otherwise, select land use activities that minimize the use of impervious surfaces. This includes agriculture and clustered low-density residential development.
  - Groundwater Discharge: Protect and maintain discharge areas by preventing development that will permanently alter natural discharge patterns (impervious structures and surfaces). Other uses such as agriculture should avoid use of ditches in discharge zones.



# 3.6.2.8 Tin Mine Lake

Tin Mine Lake PSNERP WAT PHYSICAL ENVIRONMENT	ERSHED # 21138		
Water Flow Processes		Water Quality	Riparian Habitat
Landscape (Watershed	Site (Shoreline Jurisdiction)	Kitsap County Health District	Vegetation, LWD, Soils, etc.
Delivery: Importance: High Impairment: Low Synthesis: Protection 1 Surface Storage: Importance: Moderate-High Impairment: Low Synthesis: Protection 2 Groundwater Recharge: Importance: Moderate-High Impairment: Low Synthesis: Protection 2 Groundwater Discharge: Importance: Moderate-High Impairment: Low Synthesis: Protection 2 Water Flow Synthesis: Importance: Moderate-High Impairment: Low Synthesis: Protection 2	- Wide range in monitored flows indicate that drainage is driven by surface runoff (Michaud and Britton, 2005).  - 2004 Wet Season flow: min: 94.93 cfs, max: 99.14 cfs, 97.04 cfs (geometric mean value); Dry season flow: min: 3.90 cfs, max: 4.81 cfs, 4.33 cfs (GMV) (Michaud and Britton, 2005) (monitoring completed outside of shoreline jurisdiction)  - No recent flow records over multiple years. Many of the smaller tributaries dry up in early summer and in dry winter spells (Kuttel, 2003).	- 2009: Statistical stationary trends for long term and short term (3 years) trends for fecal coliform bacteria (for mainstem)  - DOE: DO(5), FCB(2), pH(2) (for mainstem)  - DOE 303(d) listed for DO  - There have been periods of low dissolved oxygen in this stream, which may be due to low summer flow conditions and the river's headwaters in Lake Tahuya, naturally lowering dissolved oxygen due to low water circulation and increased temperatures.  - The Skokomish Tribe recorded water temperatures downstream of Lake Tahuya in 1996 (summer). 'High' temperatures recorded; for ex., Temperatures exceeded 16.3 °C on 43 of 50 days. (Kuttel, 2003)	- Soils: Peat  - Logging has been the dominant land use in the watershed, currently and historically (Kuttel, 2003). State forest and private lands are managed for timber production. Aerial review shows that logged areas exist outside of the shoreline jurisdiction.
		- Temperatures in exceedance of water quality standards on 2 or 4 dry season samplings.	

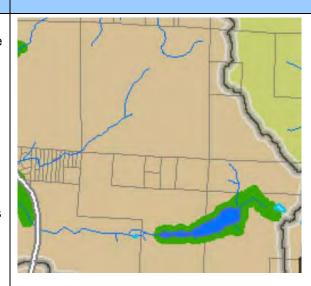
Tin Mine Lake PSNERP WATE PHYSICAL ENVIRONMENT	RSHED # 21138		
Water Flow Processes		Water Quality	Riparian Habitat
Landscape (Watershed	Site (Shoreline Jurisdiction)	Kitsap County Health District	Vegetation, LWD, Soils, etc.
		- Nutrient levels were recorded as consistently low.	
		- Total suspended solids within moderate range (Michaud and Britton, 2005).	

#### Tin Mine Lake PSNERP WATERSHED # 21138 **BIOLOGICAL RESOURCES Species Noxious/Invasive Species Other Designations** Salmonids Non-regulatory **Known Present Known Present Known Present** - Coho - Wood Duck - Unknown - Area of Ecological Significance - Chinook (1) - Osprey (2) - Category A Refugia - Mountain Quail - Pink (1) - Great Blue Heron (2) - Chum - Steelhead (1) - Bald Eagle (1) - Cutthroat - Mink

Land Use	Watershed Land Cover	Publicly Owned Lands	Critical Areas	Modifications & Utilities
Comprehensive Plan Designations	PSNERP (Watersheds)		Regulated	Shoreline Jurisdiction Only
Landscape (watershed): - Rural Wooded	<b>21138</b> Area: 9221	- DNR Green Mountain State Forest (entire)	- Moderate Geologic Hazard (entire)	- Port of Bremerton - Forest road access (for
- Rural Residential - Rural Protection - Forest Resource Lands	ential Stream Miles: 43 ction Drains to Drift Cell #: N/A		- Cat. 2 CARA	non-motorized use) through the DNR Green Mountain State Forest
- Mineral Resource	Pasture: 0 Scrub/Shrub: 1372		- Wetlands	- Roads that intersect jurisdiction:
Site (shoreline jurisdiction): - Forest Resource Lands	Grassland: 654 Wetland: 360		- Streams (Type-F)	Rock Quarry Rd. NW
Residential Vacant/Underutilized Parcels: 0%	Deciduous: 79 Evergreen: 5866 Mixed: 560 Total Forested: 6504 70.50%		- Class 1 and 2 Wildlife Habitat Conservation Areas	
	Total Impervious 1.10% s: 105			

# Tin Mine Lake PSNERP WATERSHED # 21138 RECOMMENDATIONS

- In order to mitigate for high stream temperatures: protect riparian forest buffers and restore where necessary: and do not construct shallow man-made lakes (Kuttel, 2003)
- Water Flow Management :
  - Delivery: For new development, protect forest cover through clustering of structures, roads, utilities and limit clearing to approximately 35% of a site
  - Storage: Protect and maintain existing condition by preventing development in floodplains or depressional wetlands and limit sediment transport into depressional wetlands by maintaining adequate buffers
  - Groundwater Recharge: Locate higher-intensity development in areas with lower permeability. Otherwise, select land use activities that minimize the use of impervious surfaces. This includes agriculture and clustered low-density residential development.
  - Groundwater Discharge: Protect and maintain discharge areas by preventing development that will permanently alter natural discharge patterns (impervious structures and surfaces). Other uses such as agriculture should avoid use of ditches in discharge zones.



# 3.6.2.9 Morgan Marsh

Water Flow Processes		Water Quality	Riparian Habitat
Landscape (Watershed)	Site (Shoreline Jurisdiction)	Kitsap County Health District	Vegetation, LWD, Soils, etc.
Delivery: Importance: High/ Moderate-High Impairment: Moderate/Low Synthesis: Protection 1-Restoration/ Protection 2 Surface Storage: Importance: High/ High Impairment: Moderate/ Moderate Synthesis: Protection 1-Restoration/ Protection 1-Restoration Groundwater Recharge: Importance: High/ Moderate Impairment: Moderate/ Low Synthesis: Protection1-Restoration/ Protection 2	- None	- None	<ul> <li>Woody debris abundant in the lower portion of Morgan Marsh Outlet Creek (Kuttel, 2003).</li> <li>Logging has been the dominant land use in the watershed, currently and historically (Kuttel, 2003). State forest and private lands are managed for timber production. Aerial review shows that extensive logged areas exist outside of/adjacent to the shoreline jurisdiction, and smaller areas within shoreline jurisdiction area.</li> </ul>
Groundwater Discharge: Importance: High/ Moderate Impairment: High/ Moderate Synthesis: Protection 3-Restoration/ Protection 1-Restoration Water Flow Synthesis: Importance: High/ Moderate-High Impairment: Moderate/ Low Synthesis: Protection 1-Restoration/ Protection 2			- Soils: Peat

### MORGAN MARSH PSNERP WATERSHED # 21138 (+21147) **BIOLOGICAL RESOURCES Other Designations** Salmonids **Species Noxious/Invasive Species Known Present Known Present** Known Non-regulatory - Wood Duck >Area of Ecological Significance - Coho >Unknown - Osprey (2) >Category A Refugia - Mountain Quail - Great Blue Heron (2) - Bald Eagle (1) - Mink

#### MORGAN MARSH PSNERP WATERSHED # 21138 (+21147) LAND USE (BUILD ENVIRONMENT) **Watershed Land Cover Publicly Owned Critical Areas Land Use** Modifications & Utilities Lands **Comprehensive Plan PSNERP** (Watersheds) Regulated **Shoreline Jurisdiction Designations** Only - Moderate Geologic Landscape (watershed): 21138 (21147) - Hood Canal Salmon - Northern end of shoreline Hazard (southwest and >Rural Wooded Sanctuary (around jurisdiction area impacted Area: 9221 8130 >Rural Residential southern portion of northeast borders of by residential Stream Miles: 43 37 >Rural Protection marsh), multi-agency wetland) development. Drains to >Forest Resource Lands - Cat. 1, 2 CARA >Mineral Resource Drift Cell #: N/A 23 - Port of Bremerton Site (shoreline jurisdiction): 0 4 Pasture: - Wetlands >Rural Wooded Scrub/Shrub: 1372 442 - Roads that intersect >Rural Residential Grassland: 654 231 jurisdiction: - Streams (Type-F) 390 Lost Hwy W.; W. Morgan Wetland: 360 Residential marsh Ln.; Winter Green Deciduous: 79 320 Vacant/Underutilized - Class 1 and 2 Wildlife Ln. Evergreen: 5866 4970 Parcels: 7% Habitat Conservation Mixed: 560 Areas 1098 - Private wells Total Forested: 6504 6386 70.5% 78.6% Total Impervious: 105 633 1.1% 7.8%

# MORGAN MARSH PSNERP WATERSHED # 21138 (+21147) RECOMMENDATIONS

- Water Flow Management:
  - Delivery: For new development, protect forest cover through clustering of structures, roads, utilities and limit clearing to approximately 35% of a site
  - Storage: Protect and maintain existing condition by preventing development in floodplains or depressional wetlands and limit sediment transport into depressional wetlands by maintaining adequate buffers
  - Groundwater Recharge: Locate higher-intensity development in areas with lower permeability. Otherwise, select land use activities that minimize the use of impervious surfaces. This includes agriculture and clustered low-density residential development.
  - Groundwater Discharge: Protect and maintain discharge areas by preventing development that will permanently alter natural discharge patterns (impervious structures and surfaces). Other uses such as agriculture should avoid use of ditches in discharge zones.



# 3.6.2.10 Hintzville Beaver Ponds Wetland

HINTZVILLE BEAVER PONDS WETLAND PSNERP WATERSHED # 21138 (+21142, 21145) PHYSICAL ENVIRONMENT			
Water Flow Processes		Water Quality	Riparian Habitat
Landscape (Watershed)	Site (Shoreline Jurisdiction)	Kitsap County Health District	Vegetation, LWD, Soils, etc.
Delivery:	- None	- None	- Soils: Till
Importance: High/ Moderate-High Impairment: Moderate/ Low			- Logging has been the dominant
Synthesis: Protection 1-Restoration/ Protection 2			land use in the watershed, currently and historically (Kuttel,
Surface Storage:			2003). State forest and private
Importance: High/ High			lands are managed for timber production. Aerial review shows
Impairment: Moderate/ Moderate			that logged areas exist outside
Synthesis: Protection 1-Restoration			of/adjacent to the shoreline
Groundwater Recharge: Importance: High/ Moderate			jurisdiction.
Impairment: Low/ Low			
Synthesis: Protection 1/ Protection 2			
/ Protection 1-Restoration			
Groundwater Discharge:			
Importance: High/ Moderate			
Impairment: Low/ Moderate			
Synthesis: Protection 1 / Protection 3-Restoration			
Water Flow Synthesis:			
Importance: High/ Moderate-High			
Impairment: Moderate/ Low Synthesis: Protection 1-Restoration/ Protection 2			

### HINTZVILLE BEAVER PONDS WETLAND PSNERP WATERSHED # 21138 (+21142, 21145) BIOLOGICAL RESOURCES Salmonids **Species Noxious/Invasive Species Other Designations Known Present Known Present Known Present** Non-regulatory - Area of Ecological Significance - Unknown - Wood Duck - Unknown - Osprey (2) - Category A Refugia - Mountain Quail - Bald Eagle (1) - Mink - Great Blue Heron (2)

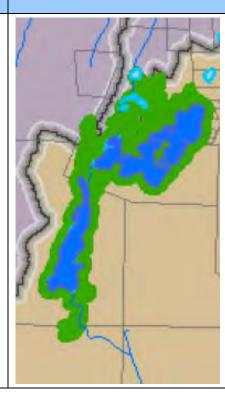
#### HINTZVILLE BEAVER PONDS WETLAND PSNERP WATERSHED # 21138 (+21142, 21145) LAND USE (BUILD ENVIRONMENT) **Watershed Land Cover Publicly Critical Areas Land Use Modifications & Utilities Owned** Lands **Comprehensive Plan PSNERP** (Watersheds) Regulated **Shoreline Jurisdiction Designations** Only Landscape (watershed): 21138 21142 - None - Moderate - Port of Bremerton 21145 Geologic Hazard - Rural Wooded 9221 3983 Area: 3824 (northeast border - Rural Residential Stream Miles: 43 25 22 - Roads that intersect of wetland) - Rural Protection iurisdiction: Drains to - Forest Resource Lands W Winter Green Ln. Drift Cell #: N/A 33 28 - Mineral Resource - Cat. 1 CARA Pasture: 0 5 0 - Private wells Scrub/Shrub: 1372 861 325 Site (shoreline jurisdiction): - Wetlands Grassland: 654 169 41 - Rural Wooded - Rural Residential Wetland: 360 143 129 - Streams (Type-F) Evergreen: 5866 2370 2650 Residential Deciduous: 79 128 137 - Class 1 and 2 Vacant/Underutilized 560 260 Mixed: 410 Wildlife Habitat Parcels: 25% Conservation Total Forested: 6504 2759 3197 Areas 69.3% 70.5% 83.6% Total Impervious: 105 31 130 1.1% 0.8% 3.4%

# HINTZVILLE BEAVER PONDS WETLAND PSNERP WATERSHED # 21138 (+21142, 21145)

### **JURISDICTION MAP**

### **RECOMMENDATIONS**

- Water Flow Management :
  - Delivery: For new development, protect forest cover through clustering of structures, roads, utilities and limit clearing to approximately 35% of a site
  - Storage: Protect and maintain existing condition by preventing development in floodplains or depressional wetlands and limit sediment transport into depressional wetlands by maintaining adequate buffers
  - Groundwater Recharge: Locate higher-intensity development in areas with lower permeability. Otherwise, select land use activities that minimize the use of impervious surfaces. This includes agriculture and clustered low-density residential development.
  - Groundwater Discharge: Protect and maintain discharge areas by preventing development that will permanently alter natural discharge patterns (impervious structures and surfaces). Other uses such as agriculture should avoid use of ditches in discharge zones.



# 3.6.2.11 Dewatto Wetland

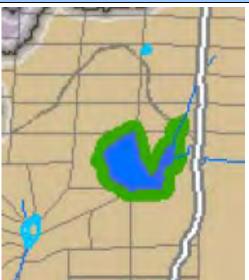
Water Flow Processes		Water Quality	Riparian Habitat
Landscape (Watershed	Site (Shoreline Jurisdiction)	Kitsap County Health District	Vegetation, LWD, Soils, etc.
Delivery: Importance: Moderate-High Impairment: Moderate Synthesis: Protection 2-Restoration Surface Storage: Importance: Moderate-High Impairment: Low Synthesis: Protection 2 Groundwater Recharge: Importance: Moderate Impairment: Low Synthesis: Protection 3 Groundwater Discharge: Importance: Moderate-High Impairment: Low Synthesis: Protection 2 Water Flow Synthesis: Importance: Moderate-High Impairment: Low Synthesis: Protection 2 Water Flow Synthesis: Importance: Moderate-High Impairment: Low Synthesis: Protection 2	- None	- None	- Logging has been the dominant land use in the watershed, currently and historically (Kuttel, 2003). State forest and private lands are managed for timber production. Aerial review shows that logged areas exist outside of/adjacent to the shoreline jurisdiction Soils: Till - Riparian corridors are generally in natural condition in the watershed. Although cumulative effects of forestry and WDFW 'stream cleaning' efforts have likely had an impact on LWD recruitment and forest maturity (May and Peterson, 2003)

DEWATTO WETLAND PSNERP WATERSHED #21140 BIOLOGICAL RESOURCES			
Salmonids	Salmonids Species Noxious/Invasive Species Other Designations		
Known Present	Known Present	Known Present	Non-regulatory
- Unknown	- Unknown	- Unknown	- Area of Ecological Significance - Category A Refugia

DEWATTO WETLAND PSNERP WATERSHED #21140 LAND USE (BUILD ENVIRONMENT)				
Land Use	Watershed Land Cover	Publicly Owned Lands	Critical Areas	Modifications & Utilities
Comprehensive Plan Designations	PSNERP (Watersheds)		Regulated	Shoreline Jurisdiction Only
Landscape (watershed): - Rural Wooded	21140 Area: 2588 Stream Miles: 13	- None	- Moderate Geological Hazard	- Port of Bremerton
Site (shoreline jurisdiction): - Rural Wooded	Drains to Drift Cell #: NA Pasture: 0 Scrub/Shrub: 471		- Wetlands - Cat. 2 CARA	
Residential Vacant/Underutilized Parcels: 0%	Grassland: 281 Wetland: 77 Deciduous: 2		- Streams (Type-N)	
	Evergreen: 1639 Mixed: 83 Total Forested: 1724			
	66.60% Total Impervious: 19 0.07%			

### **RECOMMENDATIONS**

- JURISDICTION MAP
- Water Flow Management :
  - Delivery: For new development, protect forest cover through clustering of structures, roads, utilities and limit clearing to approximately 35% of a site
  - Storage: Protect and maintain existing condition by preventing development in floodplains or depressional wetlands and limit sediment transport into depressional wetlands by maintaining adequate buffers
  - Groundwater Recharge: Locate higher-intensity development in areas with lower permeability. Otherwise, select land use activities that minimize the use of impervious surfaces. This includes agriculture and clustered low-density residential development.
  - Groundwater Discharge: Protect and maintain discharge areas by preventing development that will permanently alter natural discharge patterns (impervious structures and surfaces). Other uses such as agriculture should avoid use of ditches in discharge zones.



### 4 RECOMMENDATIONS AND MANAGEMENT OPTIONS

"This chapter provides tables for both marine and freshwater shorelines, which describe options for managing areas of shoreline based on its recommendations identified in the Characterization Marine and Freshwater tables in Chapter 3. The management options for the marine shoreline were taken from *Protecting Nearshore Habitat and Functions in Puget Sound: An Interim Guide* (Enviro Vision, 2007). The management options for the freshwater shoreline were taken from *Land Use Planning for Salmon, Steelhead and Trout* (Knight, 2009) and from the Limiting Factors Analysis (Kuttel, 2003). Many of the management options may be considered for more than one recommendation. Most of these management options apply to the watershed scale. Some options apply to a more regional scale, such as, public education, publicoutreach and incentives, and should also be considered for each recommendation.

## 4.1 Marine Shoreline

RECOMMENDATIONS	MANAGEMENT OPTIONS
	Suggested management options listed below are not intended to be all-inclusive. These listed management options may work within any of the "Recommendation" categories
PROTECT	Designate inventoried spawning areas as neutral or conservancy shorelines
(exclude disturbances)	Fund enforcement activities to ensure that critical areas are being protected effectively
	Protect through acquisition and conservation easements
	<ul> <li>Provide protected shallow water migration corridors, especially between estuaries and marine waters through shoreline designations</li> </ul>
	<ul> <li>Prohibit placing docks and piers in tidal flats because these locations require very long structures</li> </ul>
	Prohibit placement of overwater structures over marine vegetation
	Prohibit buoys in areas with native marine vegetation and enforce compliance for permit requirement
	Require site surveys of existing conditions including vegetation function analysis
	Protect all native marine vegetation, including but not limited to kelp, eelgrass and wetland plants
	<ul> <li>Identify all marine vegetation within intertidal and subtidal zones and protect them through appropriate shoreline designation and SMP regulations</li> </ul>
	<ul> <li>Identify all marine vegetation within intertidal and subtidal zones and protect them through appropriate</li> </ul>

RECOMMENDATIONS	MANAGEMENT OPTIONS
	Suggested management options listed below are not intended to be all-inclusive. These listed management options may work within any of the "Recommendation" categories
	<ul> <li>Identify marine riparian protection areas that support existing functions through no-touch buffers in undeveloped areas</li> </ul>
	<ul> <li>Require enhancement and mitigation related to expansions or redevelopment of developed areas</li> </ul>
	Prohibit removal of LWD
PROTECT	<ul> <li>Use the Low Impact Development (LID) approach and techniques to better manage stormwater for redevelopment and retrofit projects. This includes: limit land clearing, retain and where necessary restore native vegetation and soils, minimize site disturbance and development footprints, limit impervious surfaces through use of permeable pavement and or other techniques, create graded swales and rain gardens to disperse and infiltrate stormwater runoff on site and utilize rainwater catchment for landscaping irrigation.</li> <li>Develop long range planning tools [such as the Shoreline Alternative Futures planning tool currently in</li> </ul>
(continued)	development for Kitsap County] to manage potential cumulative impacts of shoreline development on a variety of parameters (herring spawning, eelgrass, navigation, etc.)
CONSERVE (maintain the current level of biodiversity)	<ul> <li>Avoid and minimize shoreline armoring projects and require geotechnical assessments, reviewed by a qualified third party, to evaluate problems and analyzed potential solutions, including the use of alternative designs</li> </ul>
	<ul> <li>Minimize and avoid the footprint and number of pilings associated with overwater structures and do not allow the use of treated wood</li> </ul>
	<ul> <li>Minimize displacement of beach area by pilings or other structures. Where such structures are unavoidably necessary, prohibit the use of treated wood in favor of concrete, steel or recycled plastic.</li> </ul>
	<ul> <li>Avoid and minimize area disturbed during nearshore construction activities by establishing standards for equipment use within riparian areas, and require replacement of damaged vegetation with native species, including long term maintenance provisions</li> </ul>
	<ul> <li>Avoid and minimize new over-water structures in areas inventoried as forage fish spawning</li> </ul>
	<ul> <li>Avoid placing docks and piers in tidal flats because these locations require very long structures</li> </ul>
	<ul> <li>Place structures to perpendicularly span the shoreline spawning habitat zone</li> </ul>
	<ul> <li>Do not allow construction activity during egg deposition and incubation periods</li> </ul>
	<ul> <li>Avoid placement of shoreline armor or other structures that may result in downcutting of the beach,</li> </ul>

RECOMMENDATIONS	MANAGEMENT OPTIONS
	Suggested management options listed below are not intended to be all-inclusive. These listed management options may work within any of the "Recommendation" categories
	substrate change, or alteration of shoreline physical processes
	<ul> <li>Identify marine riparian protection areas that support existing functions through no-touch buffers in undeveloped areas</li> </ul>
	Require enhancement and mitigation related to expansions or redevelopment of developed areas
	<ul> <li>Require development of vegetation conservation plans, including replanting and maintenance standards focused on native species, for any project that impacts marine riparian vegetation</li> </ul>
	Prohibit placement of overwater structures over marine vegetation
	<ul> <li>Require survey of intertidal and shallow subtidal areas prior to permitting any structures or activities that could impact existing beds</li> </ul>
	<ul> <li>Promote retaining marine riparian vegetation including large trees by requiring a vegetation conservation plan for activities impacting marine riparian vegetation</li> </ul>
CONSERVE	<ul> <li>Require replacement of all native riparian or aquatic vegetation that is directly or indirectly lost through shoreline activities</li> </ul>
(continued)	<ul> <li>Fund enforcement activities to ensure that critical areas are being protected effectively</li> </ul>
	Prohibit removal of LWD
	Institute mitigation banking
	<ul> <li>Use the Low Impact Development (LID) approach and techniques to better manage stormwater for redevelopment and retrofit projects. This includes: limit land clearing, retain and where necessary restore native vegetation and soils, minimize site disturbance and development footprints, limit impervious surfaces through use of permeable pavement and or other techniques, create graded swales and rain gardens to disperse and infiltrate stormwater runoff on site and utilize rainwater catchment for landscaping irrigation.</li> </ul>
	<ul> <li>Provide designated moorage buoys at all public facilities and install marker buoys showing boaters where eelgrass is located so they may avoid anchoring there.</li> </ul>
RESTORE (restore structure and	<ul> <li>Promote retention or establishment of marine riparian vegetation including large trees by requiring a vegetation conservation plan for activities impacting marine riparian vegetation</li> </ul>
functions of the sites to historical conditions)	<ul> <li>Protect marine riparian areas and require mitigation for lost habitat elements such as trees, logs and boulders</li> </ul>
	<ul> <li>Promote/require over-water structure designs that result in improved light levels (minimize width, use</li> </ul>

RECOMMENDATIONS	MANAGEMENT OPTIONS
	Suggested management options listed below are not intended to be all-inclusive. These listed management options may work within any of the "Recommendation" categories
	grating, orient north-south to minimize shading resulting from new and rebuilt structures)
	Prohibit grounding floats, rafts, docks and vessels
	<ul> <li>Require proposed bulkhead rebuild projects to evaluate the effectiveness of alternative designs (soft- shore approaches) as opposed to in-kind replacement</li> </ul>
	<ul> <li>Develop incentive programs to encourage removing unnecessary shoreline armoring and use of soft- bank protection</li> </ul>
	<ul> <li>Require replacement or mitigation for all riparian or aquatic vegetation directly or indirectly lost through shoreline activities</li> </ul>
	<ul> <li>Promote mitigation (and mitigation banks) to address cumulative impacts and no net loss</li> </ul>
	Fund enforcement activities to ensure that critical areas are being protected effectively
	<ul> <li>Implement long-term monitoring of restoration/ mitigation projects using an adaptive management approach and implement an associated funding mechanism</li> </ul>
	Support the removal and control of noxious weeds
RESTORE (continued)	<ul> <li>Use the Low Impact Development (LID) approach and techniques to better manage stormwater for redevelopment and retrofit projects. This includes: limit land clearing, retain and where necessary restore native vegetation and soils, minimize site disturbance and development footprints, limit impervious surfaces through use of permeable pavement and or other techniques, create graded swales and rain gardens to disperse and infiltrate stormwater runoff on site and utilize rainwater catchment for landscaping irrigation.</li> </ul>
	<ul> <li>Develop a beach nourishment program to restore lost sediment supply to beaches and restore/maintain spawning area substrate.</li> </ul>
ENHANCE (improve the structure and	<ul> <li>Require proposed bulkhead rebuild projects to evaluate the effectiveness of alternative designs (soft- shore approaches) as opposed to in-kind replacement</li> </ul>
functions of a site or landscape beyond current conditions)	<ul> <li>Promote establishment of marine riparian vegetation including large trees by requiring a vegetation conservation plan for activities impacting marine riparian vegetation</li> </ul>
- Coaitionoj	Prohibit grounding of floats, docks, rafts and vessels
	<ul> <li>Promote/require over-water structure designs that result in improved light levels (minimize width, use grating, orient north-south to minimize shading resulting from new and rebuilt structures)</li> </ul>
	Require structure designs that minimize shading and disturbance of the substrate including from prop

RECOMMENDATIONS	MANAGEMENT OPTIONS  Suggested management options listed below are not intended to be all-inclusive. These listed management options may work within any of the "Recommendation" categories
	<ul> <li>wash</li> <li>Require enhancement and mitigation related to expansions or redevelopment of developed areas</li> </ul>
	<ul> <li>Use the Low Impact Development (LID) approach and techniques to better manage stormwater for redevelopment and retrofit projects. This includes: limit land clearing, retain and where necessary restore native vegetation and soils, minimize site disturbance and development footprints, limit impervious surfaces through use of permeable pavement and or other techniques, create graded swales and rain gardens to disperse and infiltrate stormwater runoff on site and utilize rainwater catchment for landscaping irrigation.</li> </ul>
CREATE (develop a habitat or function that did not formally exist at a site or landscape)	<ul> <li>Promote establishment of marine riparian vegetation including large trees by requiring a vegetation conservation plan for activities impacting marine riparian vegetation</li> <li>If tree removal is unavoidable, leave felled trees or create snags for wildlife habitat</li> </ul>

<sup>\*</sup> Management options are not exlusive to other "Recommendation" categories and should be utilized as options for consideration.( Refer to Appendix A & B).

# 4.2 Freshwater Shoreline

RECOMMENDATIONS	MANAGEMENT OPTIONS*	
PROTECTION (high water process importance, low	<ul> <li>Protect prioritized upland habitats (within the shoreline jurisdiction) through acquisition and conservation easements</li> </ul>	
impairment areas)	<ul> <li>Continued protection of critical areas within shoreline jurisdiction</li> </ul>	
<ul> <li>Extra care given to protecting/ maintaining watershed processes</li> </ul>	<ul> <li>Fund enforcement activities to ensure that critical areas including freshwater shorelines are being protected effectively</li> </ul>	
	<ul> <li>Increase opportunities for land exchanges that retain floodplain and delta habitats</li> </ul>	
	<ul> <li>Protect riparian vegetation along streams, lakes, ponds and wetlands. Maintain mature riparian forest buffers, preferably composed of coniferous trees that provide large and long-lived woody debris.</li> </ul>	
	<ul> <li>Protect wetlands and prohibit the filling of wetlands</li> </ul>	
	<ul> <li>Protect natural streambank condition and functions, including vegetative cover, natural input of LWD and gravels, by enforcing riparian buffers and avoiding / prohibiting bank hardening</li> </ul>	

RECOMMENDATIONS	MANAGEMENT OPTIONS*
	<ul> <li>Allow no new or expanded channel stabilization projects or other river control structures in the channel migration zone, unless protecting essential facilities or increasing habitat through bioengineered restoration</li> </ul>
	<ul> <li>Retain large woody debris in streams and maintain long-term recruitment of LWD from riparian zones</li> </ul>
	<ul> <li>Prohibit removal, relocation or modification of LWD in aquatic habitats and adjacent banks except when posing an immediate threat to public safety or critical facilities</li> </ul>
	<ul> <li>Minimize nutrient inputs to streams, lakes, ponds and wetlands from animal/ human wastes and fertilizer</li> </ul>
	<ul> <li>Restrict livestock access to streams to prevent streambank and vegetation degradation, and channel widening and increased channel temperatures</li> </ul>
	<ul> <li>Use transfer of development rights or other easement programs or incentives to encourage retention of appropriate agriculture, forestry and open space uses</li> </ul>
	<ul> <li>Adopt a Public Benefit Rating System (PBRS) Open Space Tax Program to allow property owners a tax incentive to protect critical salmonid habitat on their property</li> </ul>
	<ul> <li>Adopt a Conservation Futures (RCW 84.34.230) tax levy to secure funds for critical salmonid habitat</li> </ul>
RESTORATION (high water process importance,	<ul> <li>Require mitigation, including off-site and compensatory mitigation for activities impacting wetlands, floodplains and riparian areas</li> </ul>
higher impairment areas)	<ul> <li>Institute mitigation banking</li> </ul>
RESTORATION	<ul> <li>Implement long-term monitoring of restoration/ mitigation projects using an adaptive management approach and implement an associated funding mechanism</li> </ul>
(continued)  Restoration of watershed	<ul> <li>Plan for and facilitate removal of artificial restrictions to natural channel migration, restoration of off- channel hydrological connections</li> </ul>
processes should be high priority	Revegetate degraded riparian buffers
	<ul> <li>Restore natural streambank condition and functions, including vegetative cover, natural input of LWD and gravels</li> </ul>
	<ul> <li>Restore natural channel morphology</li> </ul>
	<ul> <li>Increase opportunities for land exchanges that restore floodplain and delta habitats</li> </ul>
	<ul> <li>Identify opportunities for and encourage restoration of side channel habitat for salmonids as mitigation for modifying existing floodplain structures where feasible</li> </ul>
	<ul> <li>Improve LWD abundance through proper riparian zone management</li> </ul>
	<ul> <li>Mitigate the movement or removal of LWD complexes posing a threat. Mitigation may include placing the wood back into the system where it does not pose an immediate hazard.</li> </ul>

RECOMMENDATIONS	MANAGEMENT OPTIONS*
	Correct fish passage barriers
	<ul> <li>Coordinate restoration plans with salmonid recovery plans and other programs such as watershed management plans, water clean-up TMDLs, stormwater management programs.</li> </ul>
	Support the removal and control of noxious weeds
	Use the Low Impact Development (LID) approach and techniques to better manage stormwater for redevelopment and retrofit projects. This includes: limit land clearing, retain and where necessary restore native vegetation and soils, minimize site disturbance and development footprints, limit impervious surfaces through use of permeable pavement and or other techniques, create graded swales and rain gardens to disperse and infiltrate stormwater runoff on site and utilize rainwater catchment for landscaping irrigation.
	<ul> <li>Decommission roads that are not currently in use to reduce impervious surfaces</li> </ul>
	Remove existing fill where feasible
CONSERVATION	Continued protection of critical areas within shoreline jurisdiction
(lower water process importance, low impairment areas)	<ul> <li>Fund enforcement activities to ensure that critical areas including freshwater shorelines are being protected effectively</li> </ul>
<ul> <li>Protect and maintain watershed processes</li> </ul>	<ul> <li>Require mitigation, including off-site and compensatory mitigation for activities impacting wetlands, floodplains and riparian areas</li> </ul>
	Institute mitigation banking
	<ul> <li>Implement long-term monitoring of mitigation projects using an adaptive management approach and implement an associated funding mechanism</li> </ul>
CONSERVATION	Protect riparian vegetation
(continued)	Protect wetlands and prohibit the filling of wetlands
,	<ul> <li>Protect natural streambank condition and functions, including vegetative cover, natural input of LWD and gravels, by enforcing riparian buffers and avoiding / prohibiting bank hardening</li> </ul>
	<ul> <li>Allow no new or expanded channel stabilization projects or other river control structures in the channel migration zone, unless protecting essential facilities or increasing habitat through bioengineered restoration</li> </ul>
	<ul> <li>Retain large woody debris in streams and maintain long-term recruitment of LWD from riparian zones</li> </ul>
	<ul> <li>Prohibit removal, relocation or modification of LWD in aquatic habitats and adjacent banks except when posing an immediate threat to public safety or critical facilities</li> </ul>
	<ul> <li>Minimize nutrient inputs to streams, lakes, ponds and wetlands from animal/ human wastes and fertilizer</li> </ul>
	<ul> <li>Restrict livestock access to streams to prevent streambank and vegetation degradation, and channel widening and heating</li> </ul>

RECOMMENDATIONS	MANAGEMENT OPTIONS*
	<ul> <li>Use the Low Impact Development (LID) approach and techniques to better manage stormwater for new development, redevelopment and retrofit projects. This includes: limit land clearing, retain and where necessary restore native vegetation and soils, minimize site disturbance and development footprints, limit impervious surfaces through use of permeable pavement and or other techniques, create graded swales and rain gardens to disperse and infiltrate stormwater runoff on site and utilize rainwater catchment for landscaping irrigation.</li> <li>Decommission roads that are not currently in use to reduce impervious surfaces</li> <li>Require temporary or permanent erosion and sedimentation controls to prevent the introduction of sediments or pollutants to water bodies or water courses</li> <li>Limit filling activities</li> </ul>
LESS IMPACT TO PROCESSES  (lower water process importance, higher impairment areas)  • Suitable for appropriate urban land uses	<ul> <li>Implement standard best management practices and LID to prevent further water quality, water quantity and environmental degradation</li> <li>Use the Low Impact Development (LID) approach and techniques to better manage stormwater for new development, redevelopment and retrofit projects. This includes: limit land clearing, retain and where necessary restore native vegetation and soils, minimize site disturbance and development footprints, limit impervious surfaces through use of permeable pavement and or other techniques, create graded swales and rain gardens to disperse and infiltrate stormwater runoff on site and utilize rainwater catchment for landscaping irrigation.</li> </ul>

# 5 PUBLIC ACCESS OPPORTUNITY AND SHORELINE USE ANALYSIS

#### **5.1 Public Access Opportunity**

Pursuant to WAC 173-26-221(4) and WAC 173-26-201 (3)(c)(vi), the Inventory and Characteriztion includes information regarding public access to shorelines, including physical access and views from parks, ports, right-of-ways, road-ends and utility corridors. Details are provided in the Marine and Freshwater Shoreline Summary Tables (Chapter 3). Relevnt, published plans for local and state parks, ports or community groups were reviewed and summarized in Appendix B, Summary Matrices of Port Districts, public Access and Parks Plans. Listed below are signficant facts and outcomes from the Kitsap County Parks (Kitsap County Comprehensive Plan and Parks, Recreation and Open Space (PROS) Plan):

- 29 of the 81 parks in Kitsap County Parks inventory are marine or fresh water access parks (6 fresh, 26 marine)
- Access to marine shoreline was in high demand (survey part of PROS)
- Policy to acquire and develop waterfront parks, including freshwater lakes and access to saltwater shoreline, park sites, access to public tidelands and underwater parks.
- Policy to provide, where feasible, access to the shoreline at existing undeveloped public Right-of-Ways leading to the water, provided that certain amenities are needed before ROWs may be developed into access (see Right of Way Ordinance below).
- Goal to have 10% of the saltwater shoreline available to the general public.
- 18.3 miles of saltwater shoreline available in 2000 (8%)
- A 4.6 mile deficit was still noted in 2006, with approximately .25 miles acquired since.
- Level of Service (LOS) as provided in the adopted 2006 Kitsap County Comprehensive Plan (Alternative 2) is at 106' of shoreline per 1,000 population. The 2005 LOS was at 119' per 1,000 population. Based on the 2025 population projections, the LOS will be at 89' per 1,000 population.

Kitsap County currently utilized the Kitsap County Right-Of-Way Ordinance # 322-2004 to authorize proposals in right-of-ways involving trail development and public access.

A Category 5 Right of Way Permit has allowed for the use and development of unopened right-of-ways for soft-surface trails by organized, non-profit community groups. Kitsap County has waived the permit fees for such groups and has provided surveyed center lines. For trails, it has been agreed that the trail must be kept to one side of the ROW and that the trail be maintained by the community group. The applicant has also been required to notify and resolve any issues with adjacent property owners before the permit will be approved.

The results of a public access inventory of existing parks, port access, right-of-ways, road-ends and utility cooridors are provided in Map C.5, Existing and Possible Public access points and Public Parcels. To better evaluate the public access potenial of road-ends and ROWs, Kitsap County DCD has partnered with WSU Extension Kitsap's Beach Watcher program. Beach Watcher volunteers have bee scheduled to visit identified public access locations. The volunteers complete a brief survey regarding the potential of the site and photograph the location. The resulting information may then be compared to tideland ownership to help determine the type of access (physical, visual, water only) that the site would be best suited for in the future. The inventory will not be completed in time to be included in this report, but may be utilized by community groups in the future that wish to take advantage of the Kitsap County Right-of-Way Ordinance mentioned above.

#### 5.2 Shoreline Use Analysis

The Kitsap County shoreline use analysis consists of an evaluation of the more highly functioning drift cells (Borde et al, 2009 and Judd, 2009. 2010) and the more important watersheds of the shoreline jurisdictions (Stanley et al, 2010). To determine potential shoreline use conflicts, these areas were evaluated for marine and freshwater jurisdictions in conjunction with the following:

Existing (Updated 2009) Environmental Designations

Comprehensive Plan Designation/Zoning

Potentially Buildable Parcel Forecast (% parcels vacant/underutilized))

Port District, Marinas, Sub Area Plan and LAMIRDS

The information for the shoreline use analysis is provided in the following maps located in Appendix C:

- C.2 Current SMP Shoreline Environment Designations (1999, Updated 2009)
- C.3 Comprehensive Plan Land Use Designations
- C.4 Port Districts and Other Planning Areas
- C.28 Drift Cell Conditions and Waterflow Process Synthesis Areas
- C. 12 Vacant and Underutilized Parcels by Drift Cell and Freshwater Jurisdiction

Additional population and buildout projections by drift cell are provided in Appendix D and are summarized within the marine characterization tables by drift cell. The tables below identify potential shoreline use conflicts by marine and freshwater shoreline Characterization Areas. These tables may be supplemented by additional site specific, local information and from data from the Kitsap County's Land Information System Database. Examples of type of site-specific information includes but is not limited to: shoreline riparian buffer removal: known geohazards; docks, bulkhead, dredging permits and proposals; sea level rise modifications; flooding history and potential; and non-permitted shoreline modifications.

The index to the marine and freshwater tables is as follows:

	Low
Level of Drift Cell Disturbance	Medium
	High
	Natural
Current SMP Environmental Designation	Conservancy
	Rural
	Semi Rural
	Urban

## **5.2.1 North Puget Sound Characterization Area**

NORTH PUGET SOUND  MOST HIGHLY FUNCTIONING DRIFT CELL & IMPORTANT WATERSHED SHORELINE									
MARINE - DRIFTCELL		FRESHWATER - WATERSHED							
78 ,98, 76, 97, 74, 72, 71, 110, 70, 118, 68, 65, 63, 111 (114 – Keyport Federal Facility)		No Watersheds rated for High Importance/Least Impaired							

	NORTH PUGET SOUND MARINE USE ANALYSIS								
Drift Cell #	Level of Drift Cell Disturbance	Current SMP Environmental Designation		Comprehensive Plan Designation	% Parcels in Drift Cell which are Vacant or Underutilized	Other Land/Water Use or Designation			
78				Rural Residential	57%	Class 1 and 2 Habitat			
98				Rural Residential, Rural Commercial, Public Facility					
77				Rural Residential, Rural Wooded, Rural Protected, Public Facility	39%	Marina; Port of Eglon; Surf Smelt/Sand Lance; Class 1 and 2 Habitat			
76				Rural Residential	32%	Class 1 Habitat			
97				Rural Residential	45%	Port of Kingston; Surf Smelt/Sand Lance; Class 1 Habitat			
74				Rural Residential, Urban Low Density Residential, Urban High- Intensity Commercial/Mixed Use	49% Residential; 16% Commercial	Port of Kingston; Kingston Urban Growth Area; Class 1 Habitat			

	NORTH PUGET SOUND MARINE USE ANALYSIS									
Drift Cell #			Comprehensive Plan Designation	% Parcels in Drift Cell which are Vacant or Underutilized	Other Land/Water Use or Designation					
72				Rural Residential, Urban Low Residential, Public Facility	19%	Port of Kingston; Kingston Urban Growth Area; Class1 Habitat; Surf Smelt/Sand Lance				
71				Rural Residential	25%	Port of Kingston; Class 1 Habitat				
110				Rural Residential, Rural Protection, Public Facility	21%	Port of Indianola; Class 1 and 2 Habitat; Surf Smelt/Sand Lance/ Herring				
70				Rural Residential, Tribe	43%	Surf Smelt/Sand Lance/Herring; Area of Ecological Significance				
118				Rural Residential	14%	Class 2 Habitat; Area of Ecological Significance				
68				Rural Residential, City	14%	Port of Poulsbo; Surf Smelt/Sand Lance				
65				Rural Residential	16%	Class 1 Habitat; Surf Smelt/Sand Lance; Area of Ecological Significance				
63				Rural Protection	17%	Area of Ecological Significance				
111				Rural Protection	30%	Class 1 Habitat; Area of Ecological Significance				
117				Rural Protection	17%	Port of Keyport; Area of Ecological Significance				
113				Rural Residential, Rural Protection, Military	25% Residential; 4% Commercial	Keyport LAMIRD; Class 1 Habitat; Surf Smelt/Sand Lance/Herring; Area of Ecological Significance				

NORTH PUGET SOUND – FRESHWATER / WATERSHED USE ANALYSIS									
Name	High Importance / Least Impaired	Current SMP Comprehensive Plan Environmental Designation		% Parcels in Jurisdiction which are Vacant or Underutilized	Other Land/WaterUse or Designation				
Point No Point	YES	None	Rural Residential, Public Facility	13%	Class 1 and 2 Habitat				
Doe-Kag-Wats	NO	None	Rural Residential, Tribe	17%	Port of Indianola, Port of Kingston, Class 1 Habitat				

## **5.2.2 Central Puget Sound Characterization Area**

CENTRAL PUGET SOUND  MOST HIGHLY FUNCTIONING DRIFT CELL & IMPORTANT WATERSHED SHORELINE								
MARINE - DRIFTCELL	FRESHWATER - WATERSHED							
92, 41, 89, 138, 38, 42, 89, 40, (48, 49 – City of Bremerton)	No Watersheds rated for High Importance/Least Impaired							

	CENTRAL PUGET SOUND – MARINE ANALYSIS														
Drift Cell #	Level of Drift Cell Disturbance	Current SMP Environmental Designation		Environmental		Enviro		Environmental		Environmental			Comprehensive Plan Designation	% Parcels in Drift Cell which are Vacant or Underutilized	Other Land/Water Use or Designation
92							Rural Residential, Public Facility	33% Commercial	Port of Brownsville; Marina; Class 2 Habitat; Surf Smelt/Sand Lance/Herring						
142							Rural Residential, Urban Low Residential	53% Residential; 12% Commercial	Port of Brownsville; Central Kitsap UGA; Class 1 and 2 Habitat						
56							Urban Low Residential, Public Facility	9%	Port of Illahee; Port of Bremerton; Bremerton East UGA; Central Kitsap UGA; Marina; Class 1 Habitat; Surf Smelt/Sand Lance/Herring						
107							Urban Low Residential	27%	East Bremerton UGA; Class 1 Habitat; Surf Smelt/Sand Lance						
156							Urban High, Commercial Mixed-Use	36% Commercial	Port of Silverdale; Silverdale UGA; Class 1 Habitat; Area of Ecological Significance						
152							Urban Low Residential,	11%	Port of Silverdale, Silverdale UGA; Marina; Surf						

			CENTRAL PUGET SOUND	– MARINE ANAL	YSIS		
Drift Cell #	Level of Drift Cell Disturbance	Current SMP Environmental Designation	Comprehensive Plan Designation	% Parcels in Drift Cell which are Vacant or Underutilized	Other Land/Water Use or Designation		
			Commercial Mixed-Use, Public Facility	Residential; 7% Commercial	Smelt/Sand Lance/Herring; Area of Ecological Significance		
138			Rural Residential	19%	Port of Bremerton		
89			Rural Residential	5%	Port of Bremerton; Surf Smelt/Sand Lance		
42			Urban Low Residential	25%	Port of Bremerton; West Bremerton UGA; Class 1 and 2 Habitat; Area of Ecological Significance		
41			Urban Low Residential	22%	Port of Bremerton; West Bremerton UGA; Class 1 and 2 Habitat; Surf Smelt/Sand Lance; Area of Ecological Significance		
40			Urban Low Residential	20%	Port of Bremerton; West Bremerton UGA: Class 1 and 2 Habitat; Surf Smelt/Sand Lance; Area of Ecological Significance		
38			Urban Low Residential	25%	Port of Bremerton; West Bremerton UGA; Class 1 and 2 Habitat		

CENTRAL PUGET SOUND – FRESHWATER / WATERSHED USE ANALYSIS									
Name	High Importance / Least Impaired	Current SMP Environmental Designation				Comprehensive Plan Designation	% Parcels in Jurisdiction which are Vacant or Underutilized	Other Land/Water Use or Designation	
Island Lake	NO					Urban Low Residential, Rural Residential, Public Facility	46%	Port of Brownsville, Port of Silverdale, Silverdale UGA, Class 1 Habitat	
Chico Creek Mainstem	NO					Rural Residential, Rural	20%	Port of Bremerton, Class 1	

	CENTRAL	PUGE	ET SC	DUND	- FRE	SHWATER / WATERSHED	USE ANALYSIS		
Name	High Importance / Least Impaired	Importance / Environmental Designation Least Designation				% Parcels in Jurisdiction which are Vacant or Underutilized	Other Land/Water Use or Designation		
						Wooded, Public Facility, Rural Commercial, Industrial	Residential; 2% Commercial	and 2 Habitat	
Wildcat Lake	NO					Rural Residential, Public Facility	14% Residential; 1% Commercial	Port of Bremerton, Class 1 Habitat	
Chico Creek Wetland	NO					Rural Wooded	25%	Port of Bremerton, Class 2 Habitat	
Kitsap Lake	NO					Urban Reserve, Mineral Resource	26%	Port of Bremerton, Class 1 Habitat	

## **5.2.3 South Puget Sound Characterization Area**

SOUTH PUGET SOUND  MOST HIGHLY FUNCTIONING & IMPORTANT WATERSHED SHORELINE									
MARINE - DRIFTCELL	FRESHWATER - WATERSHED								
133, 132,128, 1, 103, 105, 106, 126 (32, 31 – Federal Facility)	Coulter Creek								

		S	OUTH PUGET SOUND - MA	ARINE USE ANAL	YSIS			
Drift Cell #	Level of Drift Cell Disturbance	Current SMP Environmental Designation	Comprehensive Plan Designation	% Parcels in Drift Cell which are Vacant or Underutilized	Other Land/Water Use or Designation			
34			Urban High-Intensity Commercial/Mixed Use, Urban Industrial	27% Residential; 14% Commercial	Gorst UGA, Port of Bremerton, Surf Smelt/Sand Lance, Class 1 and 2 Habitat			
33			Rural Residential, Public Facility	13%	Port of Waterman, Class 1 and 2 Habitat, Area of Ecological Significance			
132			Military, Manchester LAMIRD	50%	Port of Manchester, Manchester LAMIRD, US NAVY			
83			Rural Residential, Manchester LAMIRD, Rural Protection	13%	Port of Manchester (+boat launch), Manchester LAMIRD, Herring			
81			Rural Residential, Public Facility	20%	Port of Bremerton, WA Ferry, Class 1 Habitat, Surf Smelt/Sand Lance			
127			Rural Residential, Rural Protection, Public Facility	36%	Port of Bremerton, Class 1 Habitat, Surf Smelt/Sand Lance			

						S	OUTH PUGET SOUND - MA	ARINE USE ANAL	YSIS
Drift Cell #	Level of Drift Cell Disturbance	Current SMP Environmental Designation			enta	al	Comprehensive Plan Designation	% Parcels in Drift Cell which are Vacant or Underutilized	Other Land/Water Use or Designation
1							Rural Residential, Rural Protection	35%	Port of Bremerton, Class 1 and 2 Habitat
103							Rural Residential	0%	Blake Island State Park, Area of Ecological Significance, Class 1 Habitat, Surf Smelt/Sand Lance
104							Rural Residential	0%	Blake Island State Park, jetty and marina, Area of Ecological Significance, Class 1 Habitat
105							Rural Residential	0%	Blake Island State Park, Area of Ecological Significance, Class 1 Habitat
106							Rural Residential	0%	Blake Island State Park, Area of Ecological Significance, Class 1 Habitat
126							Rural Residential	0%	Blake Island State Park, Area of Ecological Significance, Class 1 Habitat, Surf Smelt/Sand Lance
133							Public Facility	0%	Manchester State Park, Federal Facility, Aquaculture
128						Rural Protection	37%	Port of Bremerton	

	SOUTH	PUGET SOU	ND – FRES	HWATER / WATERSHED US	SE ANALYSIS		
Name	High Importance / Least Impaired	Current SN Environme Designatio	ntal	Comprehensive Plan Designation	% Parcels in Jurisdiction which are Vacant or Underutilized	Other Land/Water Use or Designation	
Gorst Creek	NO			Urban High-Intensity Commercial/Mixed Use, Urban Reserve, Urban Low Residential	14% Residential; 45% Commercial	Port of Bremerton, Gorst UGA, Class 1 and 2 Habitat	
Blackjack Creek	NO			Urban High-Intensity Commercial/Mixed Use, Urban Low Residential, Rural Protection, Rural Residential	43% Residential; 3% Commercial	Port of Bremerton, Port Orchard UGA, Class 1 and 2 Habitat	
Square Lake	NO			Rural Residential, Rural Protection	14%	Port of Bremerton, Class 1 and 2 Habitat	
Curley Creek	NO			Rural Protection	37%	Port of Manchester, Class 1 and 2 Habitat	
Long Lake	NO			Rural Residential, Rural Protection, Urban Low Residential, Public Facility	21%	Port of Bremerton, Port Orchard UGA, Class 1 and 2 Habitat	
Mace Lake	NO			Rural Residential, Public Facility	21%	Port of Bremerton	
Burley Creek	NO			Rural Protection, Rural Commercial, Rural Residential, Mineral Resource	28%	Port of Bremerton	
Horseshoe Lake	NO			Rural Residential	25%	Port of Bremerton	
Wicks Lake	NO			Rural Residential, Rural Wooded, Public Facility	0%	Port of Bremerton, Class 2 Habitat	
Big Lake	NO			Urban Low Residential, Public Facility	25%	Port Orchard UGA, Class 1 and 2 Habitat	

	SOUTH	PUGET SOUND – FF	RESHWATER / WATERSHED U	SE ANALYSIS		
Name	High Importance / Least Impaired	Current SMP Environmental Designation	Comprehensive Plan Designation	% Parcels in Jurisdiction which are Vacant or Underutilized	Other Land/Water Use or Designation	
Oakridge Lake	NO		Rural Residential, Rural Wooded	21%	Port of Bremerton, Class 1 and 2 Habitat	
Sunnyslope Wetland	NO		Rural Wooded	22%	Port of Bremerton, Class 1 and 2 Habitat	
Carney Lake	NO		Rural Residential, Rural Wooded	32%	Port of Bremerton, Class 1 and 2 Habitat	
Wye Lake	NO		Rural Residential	22%	Port of Bremerton, Class 1 and 2 Habitat	
Fern Lake	NO		Public Facility	0%	Port of Bremerton, Class 1 and 2 Habitat	
Coulter Creek	YES		Rural Wooded	0%	Port of Bremerton, Class 1 and 2 Habitat	

#### 5.2.4 North Hood Canal Characterization Area

	H HOOD CANAL CELLS & IMPORTANT WATERSHED SHORELINE				
MARINE - DRIFTCELL	FRESHWATER - WATERSHED				
DC-2, DC-3, DC-7, DC-8, DC-9, DC-11, DC-DC-14, DC-20 (DC-18, DC-19- Bangor Federal Facility)	Foulweather Bluff Preserve,				

						NORTH HOOD CANA	L – MARINE USE	ANALYIS		
Drift Cell #	Level of Drift Cell Disturbance	Current SMP Environmental Designation		Environmental		Comprehensive Plan Designation	% Parcels in Drift Cell which are Vacant or Underutilized	Other Land/Water Use or Designation		
DC-2						Rural Residential	23%	Class 1 Habitat		
DC-3						Rural Residential	18%	Class 1 and 2 Habitat, Surf Smelt/Sand Lance/Herring		
DC-7					Rural Re			Rural Residential, Tribe	13%	Port of Eglon, Class 1 Habitat, Surf Smelt/Sand Lance/Herring, Area of Ecological Significance
DC-8						Rural Residential, Tribe	18%	Port of Eglon, Class 1 and 2 Habitat, Surf Smelt/Sand Lance/Herring, Area of Ecological Significance		
DC-9						Rural Residential, Rural Wooded	24%	Port of Kingston, Surf Smelt/Sand Lance/Herring, Area of Ecological Significance		
DC-11						Rural Protections, Rural Wooded	19%	Class 1 and 2 Habitat, Surf Smelt/Sand Lance/Herring, Area of Ecological Significance		
DC-12						Rural Wooded, Port	0%	Class 1 and 2 Habitat, Surf Smelt/Sand Lance/Herring,		

	NORTH HOOD CANAL – MARINE USE ANALYIS										
Drift Cell #	Level of Drift Cell Disturbance	Current SMP Environmental Designation		ronmental Designation		% Parcels in Drift Cell which are Vacant or Underutilized	Other Land/Water Use or Designation				
							Gamble LAMIRD		Area of Ecological Significance		
DC-14							Rural Residential, Public Facility	10%	Class 1 Habitat, Surf Smelt/Sand Lance/Herring		
DC-15							Rural Residential, Public Facility	12%	Surf Smelt/Sand Lance/Herring		
DC-20							Rural Residential	11%	85% of Drift Cell on Federal Facility, Class 1 and 2 Habitat, Surf Smelt/Sand Lance, Area of Ecological Significance		
DC-21						Rural Protection, Rural Residential	3%	Port of Silverdale Class 1 and 2 Habitat, Surf Smelt/Sand Lance			

	NORTH HOOD CANAL – FRESHWATER / WATERSHED USE ANALYSIS									
Name	High Importance / Least Impaired	Current Environ Designa	menta	ıl		Comprehensive Plan Designation	% Parcels in Jurisdiction which are Vacant or Underutilized	Other Land/Water Use or Designation		
Miller Lake	NO					Rural Wooded	0%	Port of Kingston, Class 2 Habitat		

#### **5.2.5 Central Hood Canal Characterization Area**

	OOD CANAL PORTANT WATERSHED SHORELINE
MARINE - DRIFTCELL	FRESHWATER - WATERSHED
DC-25, DC-26, DC-27, DC-28, DC-29, DC-31, DC-33, DC-34, DC-35, DC-36	Lower Big Beef, Lake Symmington, Upper Big Beef, Big Anderson Creek

								CENTRAL HOOD CA	NAL – MARINE U	SE ANALYSIS
Drift Cell #	Level of Drift Cell Disturbance	Current SMP Environmental Designation		Environmental		ıl	Comprehensive Plan Designation	% Parcels in Drift Cell which are Vacant or Underutilized	Other Land/Water Use or Designation	
DC-22								Rural Protection	21%	Port of Bremerton, Class 1 Habitat, Surf Smelt/Sand Lance
DC-23						Rural Protection, Public Facility	22%	Port of Bremerton, Class 1		
DC-24						Rural Residential, Rural Protection	18%	Port of Bremerton, Class 1 and 2, Surf Smelt/Sand Lance/Herring, Area of Ecological Significance		
DC-25						Rural Protection, Public Facility	21%	Port of Bremerton, Class 1 Habitat, Herring, Area of Ecological Significance		
DC-26								Rural Residential	18%	Port of Bremerton, Class 1 Habitat, Surf Smelt/Sand Lance/Herring, Area of Ecological Significance
DC-27						Rural Wooded, Rural Residential, Public Facility	14%	Port of Bremerton, Class 1 Habitat, Surf Smelt/Sand Lance/Herring, Area of Ecological Significance		
DC-28						Rural Residential	46%	Port of Bremerton, Class 1 Habitat, Herring, Area of Ecological Significance		
DC-29								Rural Residential	28%	Port of Bremerton, Class 1 Habitat, Herring, Area of Ecological

	CENTRAL HOOD CANAL – MARINE USE ANALYSIS													
Drift Cell #	Level of Drift Cell Disturbance	Current SMP Environmental Designation		tal	Comprehensive Plan Designation	% Parcels in Drift Cell which are Vacant or Underutilized	Other Land/Water Use or Designation							
								Significance						
DC-30							Rural Residential, Rural Protection, Rural Wooded, Public Facility	65%	Port of Bremerton, Class 1 and 2, Surf Smelt/Sand Lance/Herring, Area of Ecological Significance					
DC-31							Rural Residential, Rural Wooded	46%	Port of Bremerton, Class 1 Habitat, Surf Smelt/Sand Lance, Area of Ecological Significance					
DC-32							Rural Residential, Rural Wooded	45%	Port of Bremerton, Class 1 Habitat, Surf Smelt/Sand Lance, Area of Ecological Significance					
DC-33							Rural Residential, Rural Wooded	67%	Port of Bremerton					
DC-34							Rural Residential, Rural Wooded	34%	Port of Bremerton, Surf Smelt/Sand Lance, Area of Ecological Significance					
DC-35							Rural Wooded	Port of Bremerton, Area of Ecological Significance						
DC-36							Rural Wooded	47%	Port of Bremerton, Class 1 Habitat, Area of Ecological Significance					

CENTRAL HOOD CANAL – FRESHWATER / WATERSHED USE ANALYSIS											
Name	High Importance / Least Impaired	Current SMP Environmental Designation					Comprehensive Plan Designation	% Parcels in Jurisdiction which are Vacant or Underutilized	Other Land/Water Use or Designation		
Lower Big Beef Creek	YES						Rural Protection, Rural Residential, Rural Wooded, Public Facility, Mineral Resources	42%	Port of Bremerton, Class 1 and 2 Habitat		
Lake Symington	YES							17%	Port of Bremerton, Class 1 and 2 Habitat		

#### 5.2.6 South Hood Canal Characterization Area

SOUTH HOOD CANAL  MOST HIGHLY FUNCTIONING DRIFT CELLS & IMPORTANT WATERSHED SHORELINE										
MARINE - DRIFTCELL	FRESHWATER - WATERSHED									
There are not marine drift cells within Kitsap County in the South Hood Canal Characterization Area.	Union River, Mission River and Lake, Panther Lake, Tahuya River, Tahuya Lake, E. Tahuya River (Tin Mine Lake), Morgan Marsh, Hintzville Beaver Pond, Little Dewatto Wetlands									

SOUTH HOOD CANAL – FRESHWATER /WATERSHED USED ANALYSIS										
Name	High Importance / Least Impaired	Currer Enviro Design	nmen	tal	Comprehensive Plan Designation	% Parcels in Jurisdiction which are Vacant or Underutilized	Other Land/Water Use or Designation			
Lider Lake	NO				Rural Residential, Rural Protection	47%	Port of Bremerton			
Union River	YES				Rural Protection, Public Facility, Mineral Resource	22%	Port of Bremerton, Class 1 Habitat			
Tiger Lake	NO				Rural Residential	23%	Port of Bremerton			
Mission Lake and Associated Wetland	YES				Rural Residential, Rural Wooded	24%	Port of Bremerton			
Panther Lake	YES				Rural Residential	18%	Port of Bremerton, Class 1 and 2 Habitat			
Tahuya River	YES				Rural Residential, Rural Protection, Rural Wooded, Mineral	30%	Port of Bremerton, Class 1 and 2 Habitat			

SOUTH HOOD CANAL – FRESHWATER /WATERSHED USED ANALYSIS										
Name	High Importance / Least Impaired	Current SMP Environmental Designation					Comprehensive Plan Designation	% Parcels in Jurisdiction which are Vacant or Underutilized	Other Land/Water Use or Designation	
							Resources			
Tahuya Lake	YES						Rural Residential, Rural Wooded, Mineral Resources	26%	Port of Bremerton, Class 1 and 2 Habitat	
Tin Mine Lake	YES						Forest Resource	0%	Port of Bremerton, Class 1 and 2 Habitat	
Morgan Marsh	YES						Rural Residential, Rural Wooded	7%	Port of Bremerton, Class 1 and 2 Habitat	
Hintzville Beaver Ponds	YES						Rural Residential, Rural Wooded	25%	Port of Bremerton, Class 1 and 2 Habitat	
Dewatto Wetland	YES						Rural Wooded	0%	Port of Bremerton	

#### 6 CHARACTERIZATION DATA GAPS

The Inventory and Characterization includes the most current, complete, accurate and available environmental, scientific and technical information related to Kitsap County's marine and freshwater shoreline ecosystems. After review of the draft report, staff and technical experts have identified certain areas where additional information if available would encourage more effective shoreline management within Kitsap County pursuant to WAC 173-26-201.3.c.(viii).

#### **Comprehensive Mapping of Feeder Bluff Locations:**

The absence of coastal geomorphic mapping in Kitsap County represents a gap in the mapping of specific local nearshore conditions. Much of the sediment found on Puget Sound beaches (~90%) is derived from eroding coastal bluffs, commonly referred to as feeder bluffs. (Andrea MacLennan, Coastal Geologic Services, personal communication, October, 2010). The conservation and restoration of these sediment sources are ashoreline ecological functions to be managed for No Net Loss (as required by WAC 173-26-210). Further, feeder bluffs have been identified as a high priority by several agencies and organizations (Puget Sound Partnership, Puget Sound Nearshore Ecosystem Restoration Project (PSNERP) among many others). Mapping and analysis of current and historic sediment sources/feeder bluffs can provide a measure of key nearshore processes; sediment supply, transport and accretion/deposition. These large scale processes influence the health of nearshore systems and provide ecosystem structure, supporting many habitat functions upon which the nearshore food web depends. Mapping and analytical results can improve permit review efficiency, without requiring site verification, as well as inform planners, resource managers, and restoration/conservation practitioners. The data can also be used to better understand where differing hazards associated with sea level rise and climate change are likely to occur.

#### High Resolution, Comprehensive Stream Location Mapping:

Current stream maps (Washington DNR, 2007) are often too generalized and do not provide adequate resolution and must be used with field verification, particularly when working at the parcel level. Some efforts are underway by the Wild Fish Conservancy with the West Sound Lead Entity to map and "type" streams in East Kitsap and North Pierce Counties with great detail. This level of information is currently finished for the Miller Bay area, but has yet to be decided where the next round of effort will be applied. It has been suggested that streams under SMP jurisdiction be given consideration during the selection process.

Freshwater habitat assessments available to Kitsap County are over seven years old. Changes have occurred in the landscape within that time, though it can not always be determined how or where. In order to be more accurate for specific reaches of streams, more needs to be known about vegetation, sediment loads, overall habitat and fish use.

#### **Updated Fish Passage Barrier Map:**

Several sources of fish passage barrier data exists from different agencies, with different dates and different levels of completeness. An updated, prioritized list of fish passage barriers is needed. This list should be a "living" document, updated by both salmon recovery agencies and public works.

#### **High Resolution Local Marine Vegetation Survey:**

While some information exists from the Washington Department of Ecology and the Department of Natural Resources, neither source provides high enough resolution to support permit decisionmaking as a primary souirce. A local baseline survey at appropriate resolution would provide decision makers with a more efficient means to determine site specific impacts of certain development actions without having to visit the site. A comprehensive survey at appropriate resolution would provide relevant information on the health and abundance of important marine vegetation species such as eelgrass. A more detailed marine vegetation survey would also assist in the County's on-going monitoring of No Net Loss.

#### A Shoreline Permit Tracking System:

A shoreline permit tracking system within the Kitsap County Land Information System (LIS) will help in tracking No Net Loss indicators for future SMP updates. Currently, permit exemptions are not tracked. Establishing a method for tracking this type of information will lessen the need to start from scratch on a new Nearshore Inventory during the next SMP Update. The information needed to describe permited activity could include the number, type and size of newly permitted shoreline modifications or activities and new or expanded shoreline uses, as well as documentation of projects that receive a shoreline permit exemption. The County will determine a final list of No Net Loss indicators to track as the SMP Update progresses.

## A List or Map of Locally Targeted Habitats and Species, as outlined in KCC Title 19.300.310 (3)(2-3).

Wildlife Habitat Conservation Areas should include federal, state and *local* habitats and species which, if altered, "may reduce the likelihood that the species will maintain and reproduce over the long term". Currently, the habitats and species data utilized under this code are *federal and state listed* or *monitored*. Looking into additional habitats and species of local importance will enrich this database and our understanding of local habitat functions.